

City of Richmond Department of Planning & Development Review

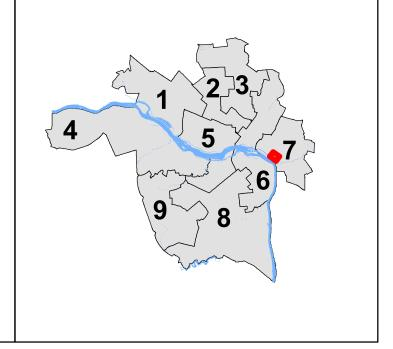
Location, Character, and Extent

LOCATION: 0 N. 29th Street

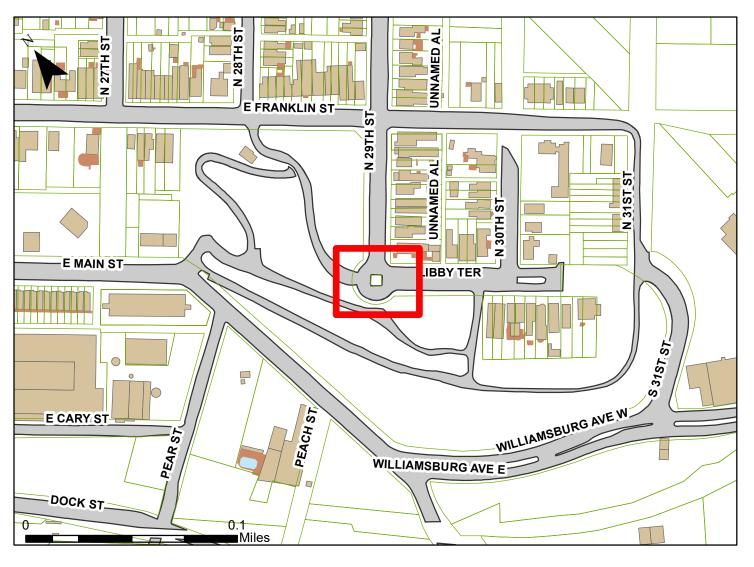
COUNCIL DISTRICT: 7

PROPOSAL: Review of the removal of a monument

and pedestal.



For questions, please contact Alex Dandridge at 646-6569 or alex.dandridge@richmondgov.com





Application for Urban Design Committee Review

Department of Planning and Development Review Planning & Preservation Division 900 E. Broad Street, Room 510 Richmond, Virginia 23219 | (804) 646-6335 https://www.rva.gov/planning-development-review/urban-design-committee



Application Type (select one)	Review Type (select one)
✓ Location, Character, & Extent	Conceptual strict √Final
Other:	Strict
Project Information	Submission Date: <u>5/13/2021</u>
Project Name: Confederate Soldiers and Sailors Monument	
Project Address: 0 N. 29th Street, Richmond, VA 23223	
Brief Project Description (this is not a replacement for the r	equired detailed narrative):
Location, Character, and Extent review of the ability to remolandscape and materials for continuity of streetscape, traffic	1 1
Applicant Information (a City representative must be the a	pplicant, with an exception for encroachments)
Name: Christopher Frelke	Email: Christopher.Frelke@richmondgov.com
City Agency: Department of Parks, Recreation and Community Facilities	Phone: (804)646-1128
Main Contact (if different from Applicant):	
Company:	Phone:
Email:	

Submittal Deadlines

All applications and support materials must be filed no later than 21 days prior to the scheduled meeting of the Urban Design Committee (UDC). Please see the schedule on page 3 as actual deadlines are adjusted due to City holidays. **Late or incomplete submissions will be deferred to the next meeting.**

Filing

Applications can be mailed or delivered to the attention of "Urban Design Committee" at the address listed at the top of this page. It is important that the applicant discuss the proposal with appropriate City agencies, Zoning Administration staff, and area civic associations and residents prior to filing the application with the UDC.

Submittal Deadlines

The UDC is an 11 member committee created by City Council in 1968 whose purpose is to advise the City Planning Commission (CPC) on the design of projects on City property or right-of-way. The UDC provides advice of an aesthetic nature in connection with the performance of the duties of the Commission under Sections 17.05, 17.06, and 17.07 of the City Charter. The UDC also advises the Department of Public Works in regards to private encroachments in the public right-of-way.

Property

Address: 0 N. 29th Street, Richmond, VA 23223 - Confederate Soldiers and Sailors Monument

Historic District: St. John's Church

Parcel ID: E0000536015

Applicant Information

Name: Christopher Frelke

Company: City of Richmond, Department of Parks, Recreation and Community Facilities

Mailing Address: 1209 Admiral Street, Richmond VA 23220

Phone: (804)646-1128

Email: Christopher.Frelke@richmondgov.com

Applicant Type: Owner

Project Information

Project Type: Location, Character and Extent - Final Review

Project Narrative:

Purpose:

On behalf of the City of Richmond and in accordance with Ord. 2020-154, the Department of Parks, Recreation, and Community Facilities requests a final location, character and extent review for permission for the ability to remove a monument and pedestal from Libby Hill Park in the St. John's Church City Old and Historic District. The Confederate Soldiers and Sailors Monument located at 0 N. 29th Street is an asset of the Department of Parks, Recreation and Community Facilities.

Process Background:

This application is based on the Department of Historic Resources (DHR) "Guidance Regarding Confederate Monuments." Per Section 15.2-1812 of the Code of Virginia (effectual July 1, 2020), the General Assembly has granted authority to the City Council to decide upon the future location/receivership of these City assets; therefore, this application for review does not speculate where any of these assets may or should end up. Further, beyond providing what the temporary restoration of each site could look like upon removal to maintain health, human safety, traffic flow, and landscape continuity, this application does not propose what should exist on these sites in the future.

Justification for this application for review is further rooted in the City Charter and the City Code. Code §30-100 outlines the purposes of the zoning ordinance. The ability to remove the monument and pedestal will (3) Promote health, sanitation and general welfare, as well as (7) Facilitate the creation of a convenient, attractive and harmonious community. Code §30-930.2 (4) outlines the purposes of City Old and Historic Districts. Ability to remove the monument and pedestal will provide for (4) The enhancement of the quality of life for residents. Charter § 2.04 of the Charter provides the City power to make regulations for the preservation of the morals of the city and its inhabitants. The representation of white supremacy and the legacy of slavery in prominent public places through this monument is of questionable morality. Charter § 2.04 of the

Charter provides the City power to prevent riots, disturbances, and disorderly assemblages. Based on the events of the last year, and similar events in other cities, the ability to remove monuments and pedestals could be considered such a prevention effort.

This monument is currently under consideration for a Certificate of Appropriateness for removal by the Commission of Architectural Review (scheduled as part of the May 25, 2021 meeting agenda, as of the submission of this application).

Site Background:

The Confederate Soldiers and Sailors Monument was erected at the southern terminus of N. 29th Street in 1894, and sits atop Libby Hill in the Church Hill neighborhood in the 7th City Council District. The monument site is adjacent to "The View That Named Richmond".

The site plans attached show the removal of the monument and the replacement of the space in the center of the intersection with cobble stone from the Department of Public Works inventory of cobble stone to match the adjacent cobble skirting. Lighting at the site that currently spotlights the monument will be turned off and removed, or replaced by pedestrian scale lighting as appropriate to the location.

Attachments:

Attachment 1, Site Map, shows the existing condition of the site including an aerial view map with City Old and Historic District Boundaries, and pictures of the monument and pedestal from the North, South, East and West as of 4/21/21

Attachment 2, VHB Site Plans, page 10, show suggestions for the *temporary* restoration of the site including site plans and landscaping selections

Attachment 3, Cost Basis Tab 7, provides a cost basis for temporary restoration items described in attachment 2

Attachment 4, Disassembly Considerations, prepared by Paul DiPasquale provides technical construction considerations should removal proceed in the future







Facing West





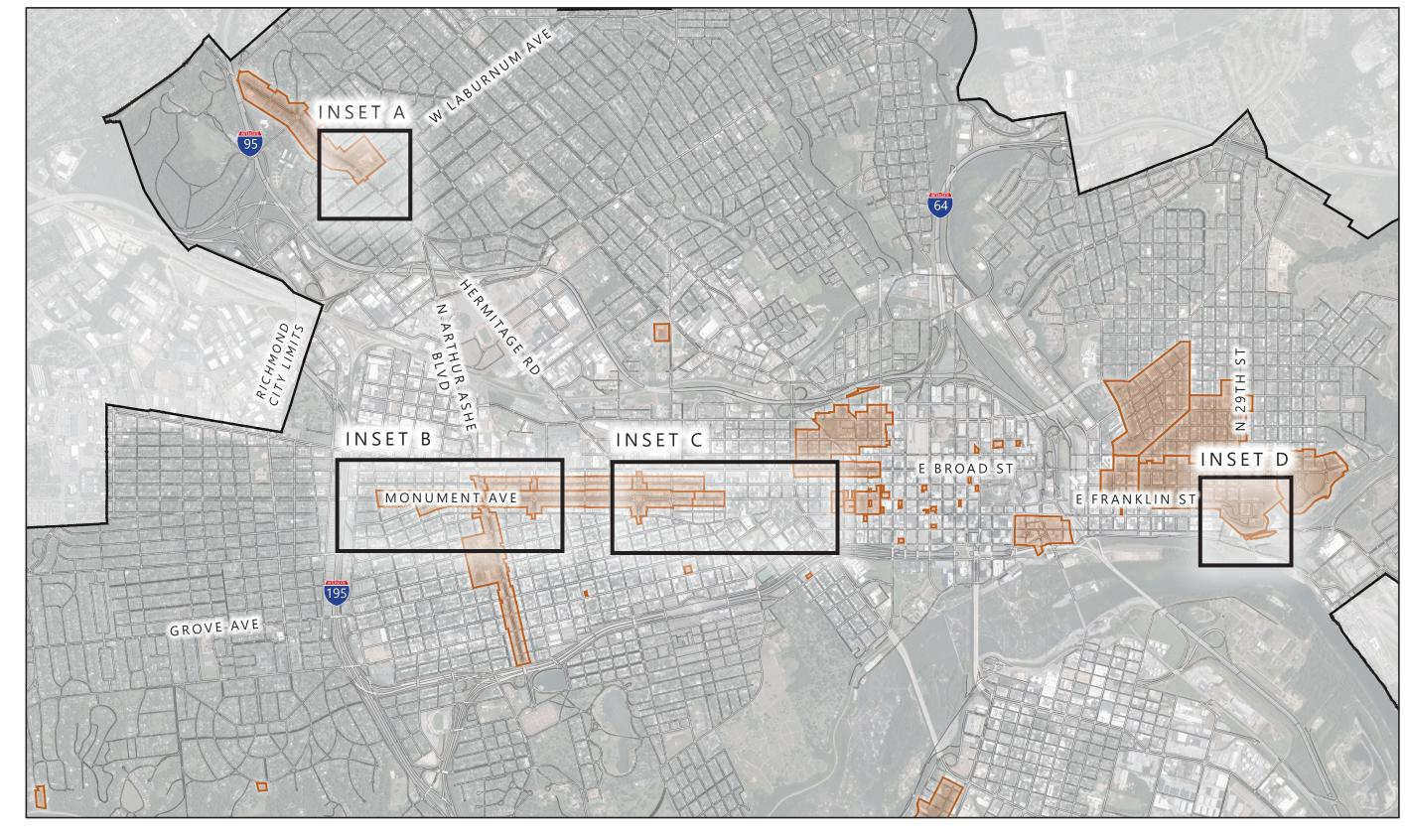
Facing East

Soldiers & Sailors St. John's Church City Old & Historic District

620 Feet 155








LEGEND















E FRANKLIN ST Z

INSET C

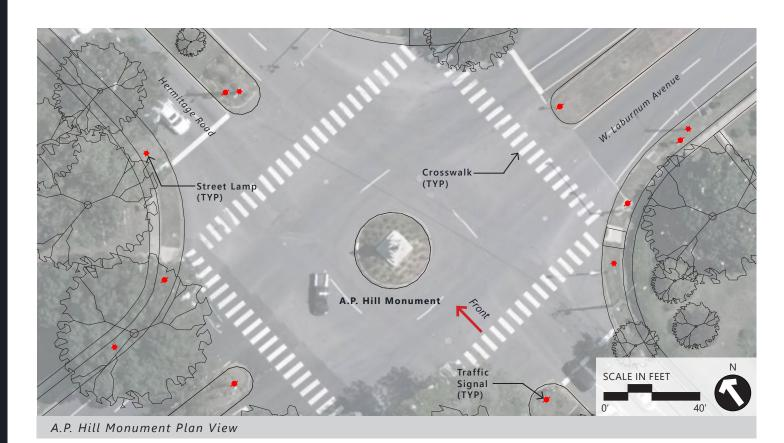
- Monuments Within City's Old and Historic Districts
- Monuments Outside City's Old and Historic Districts
- 1 A.P. Hill Monument
- 2 Matthew F. Maury Monument
- 3 Stonewall Jackson Monument
- 4 Jefferson Davis Monument
- Confederate Cannon #1
- 6 J.E.B. Stuart Monument
- 7 Confederate Soldiers and Sailors Monument
- 8 Confederate Cannon #2
- 9 Fitzhugh Lee Monument
- Joseph Bryan Monument
- Williams Carter Wickham Monument

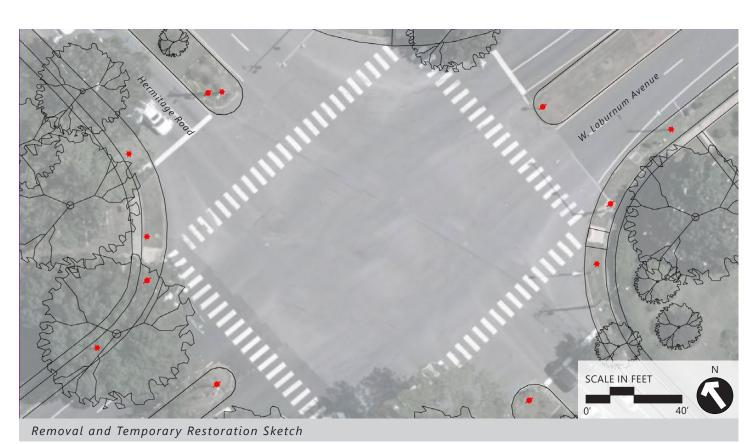
INSET D











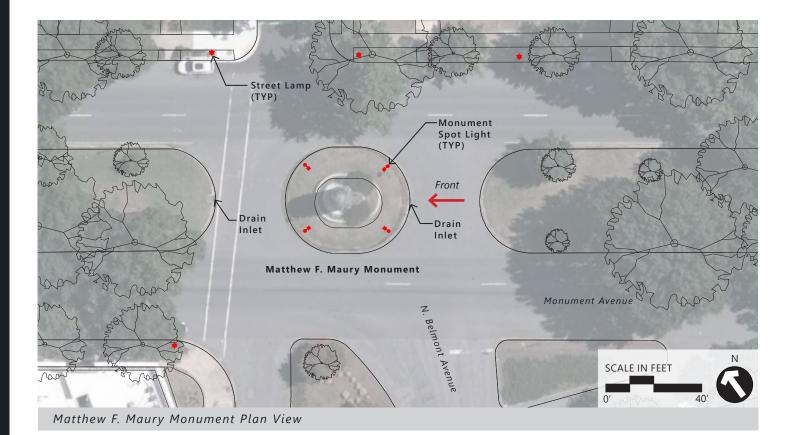


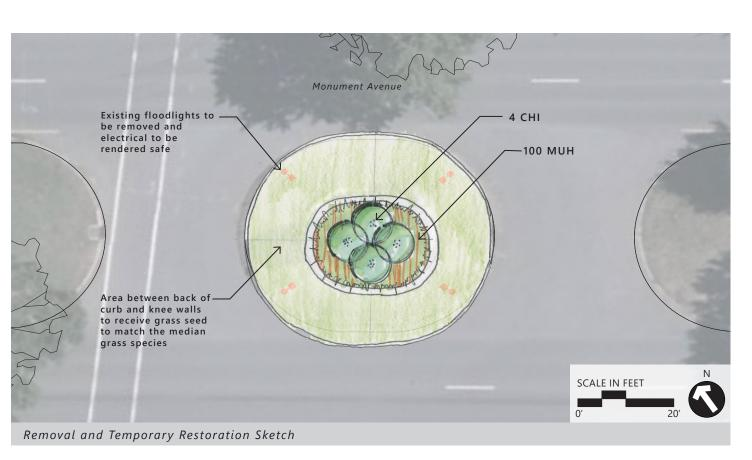
A.P. Hill Monument

- 1. Removal of the stone associated with the monument is not part of this document and will be addressed separately.
- 2. Existing median infrastructure to be completely removed and the area paved with asphalt.











Matthew F. Maury Monument

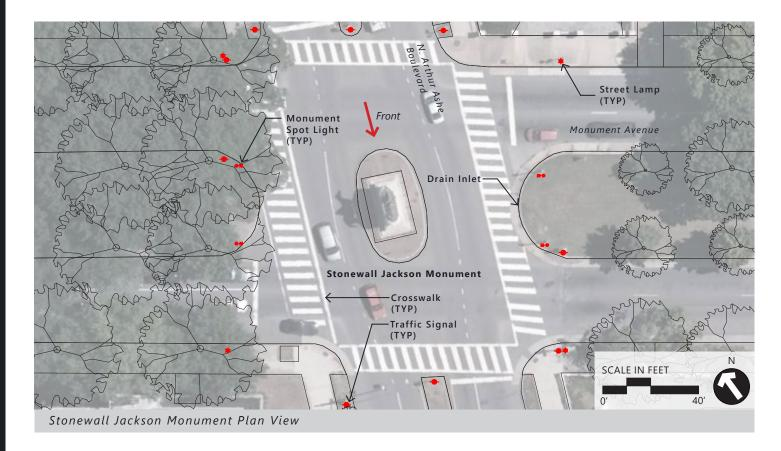
- 1. Removal of the stone associated with the monument is not part of this document and will be addressed separately.
- 2. The small retaining wall stone to remain in place and the monument and base stones to be removed.
- 3. Grading of the disturbed area should direct rain runoff over the curb and into the roadway stormwater system.
- 4. Existing light fixtures focused on the former monuments will be turned off and removed or replaced with pedestrian scale lighting as appropriate to the location.

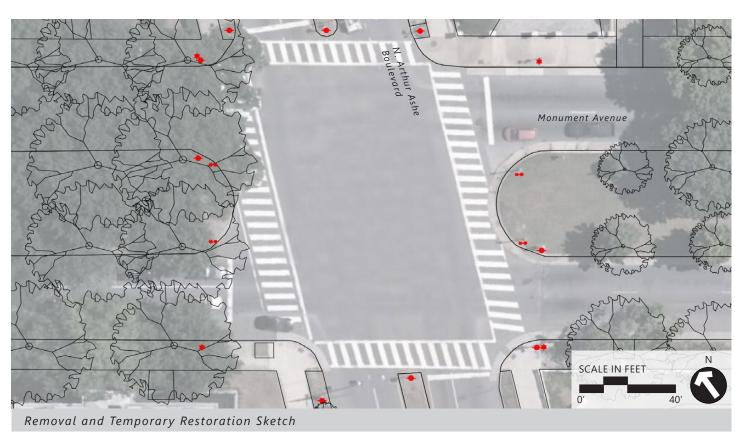
PLANT LIST

Symbol	Qty	Botanical Name	Common Name	Specification
Large Shru	ıbs			
сні	4	Chionanthus virginicus	White Fringetree	5' Ht., 3'-4' Spr., Multi Stem, As shown
Grasses				
Grusses				
MUH	100	Muhlenbergia capillaris	Pink Muhly Grass	#1, 12" x 8", 24" o.c.









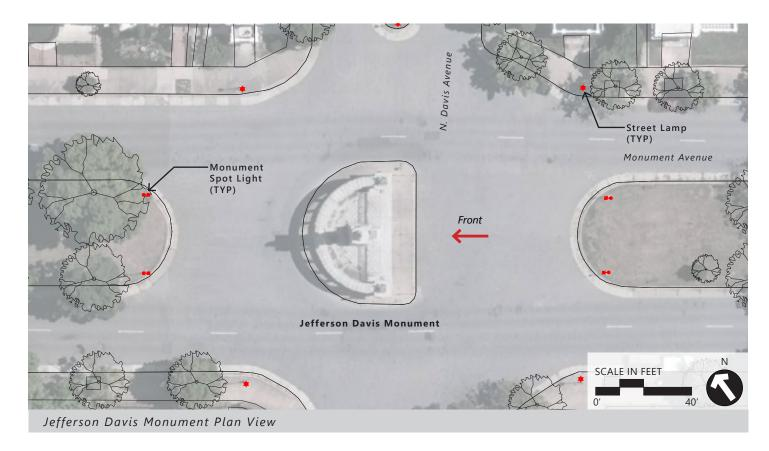


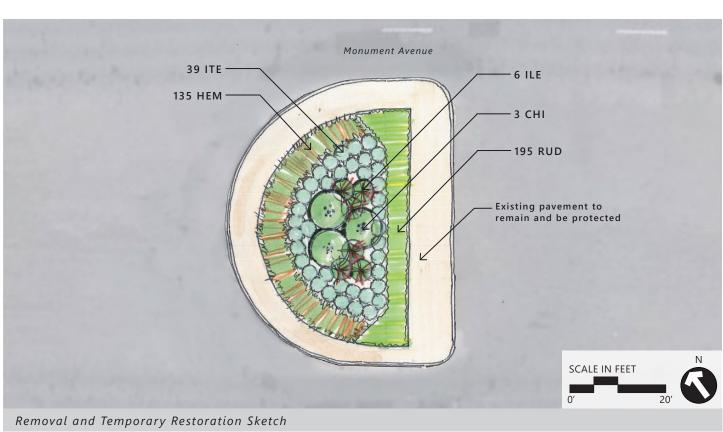
Stonewall Jackson Monument

- 1. Removal of the stone associated with the monument is not part of this document and will be addressed separately.
- 2. Existing median infrastructure to be completely removed and the area paved with asphalt.
- 3. Existing light fixtures focused on the former monuments will be turned off and removed or replaced with pedestrian scale lighting as appropriate to the location.











Jefferson Davis Monument

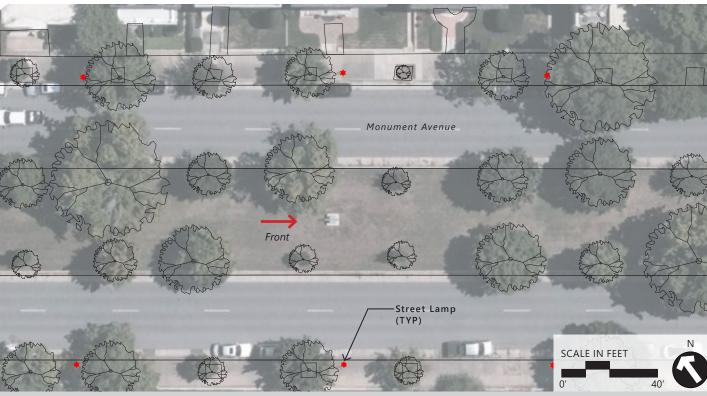
- 1. Removal of the stone associated with the monument is not part of this document and will be addressed separately.
- 2. Grading of the disturbed area should direct rain runoff from the center of the planting area, across the pavement to remain and over the curb and into the roadway stormwater system.
- 3. Existing light fixtures focused on the former monuments will be turned off and removed or replaced with pedestrian scale lighting as appropriate to the location.

PLANT LIST

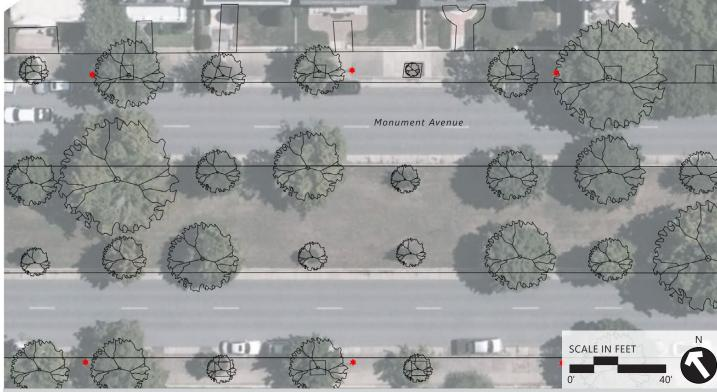
Symbol	Qty	Botanical Name	Common Name	Specification
Зуппоот	Qty	Dotamed Name	Common ranne	Specification
Large Shru	bs			
СНІ	3	Chionanthus virginicus	White Fringetree	5' Ht., 3'-4' Spr., Multi Stem, As shown
ILE	6	llex verticillata*	Winterberry	#5, 24" x 18", 48" o.c.
*Alternat	te Evergree	en Species for Ilex verticillata:		
	3	llex x meserveae 'Blue Princess'	Blue Princess Holly	#5, 24" x 18", 48" o.c.
Small Shru	bs			
HEM	135	Hemerocallis spp.	Daylily species	#1, 12" x 8", 18" o.c.
ITE	39	Itea virginica 'Henry's Garnet'*	Virginia Sweetspire	#3, 15" x 15", 36" o.c.
RUD	195	Rudbeckia fulgida sullivantii 'Goldsturm'	Blackeyed Susan	4" Pots, 10" x 6", 15" o.c.
*Alternat	te Evergree	en Species for Itea virginica:		
	,	Abelia x grandiflora 'Hopley's'	Hopley's Abelia	#3, 15" x 15", 36" o.c.
Plant List	and Ger	neral Notes		







Confederate Cannon #1 Plan View



Removal and Temporary Restoration Sketch

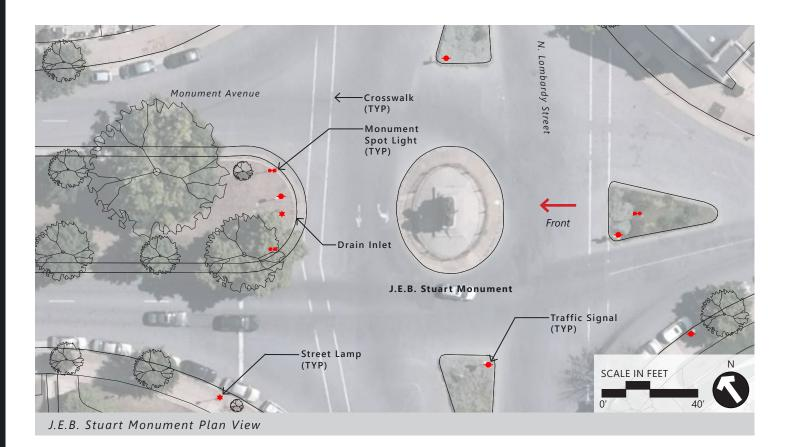


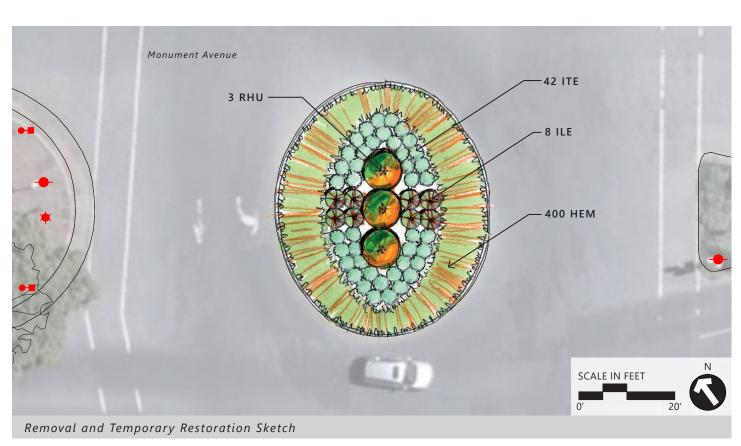
Confederate Cannon #1

- 1. Removal of the stone associated with the monument is not part of this document and will be addressed separately.
- 2. The disturbed area following removal of the cannon and base shall be seeded to match the grass species of the surrounding area.











J.E.B. Stuart Monument

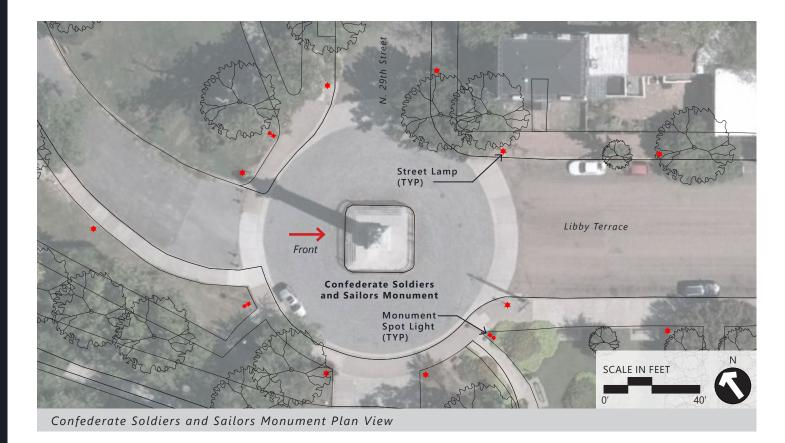
- 1. Removal of the stone associated with the monument is not part of this document and will be addressed separately.
- 2. Grading of the disturbed area should direct rain runoff from the center of the planting area and over the curb and into the roadway stormwater system.
- 3. Existing light fixtures focused on the former monuments will be turned off and removed or replaced with pedestrian scale lighting as appropriate to the location.

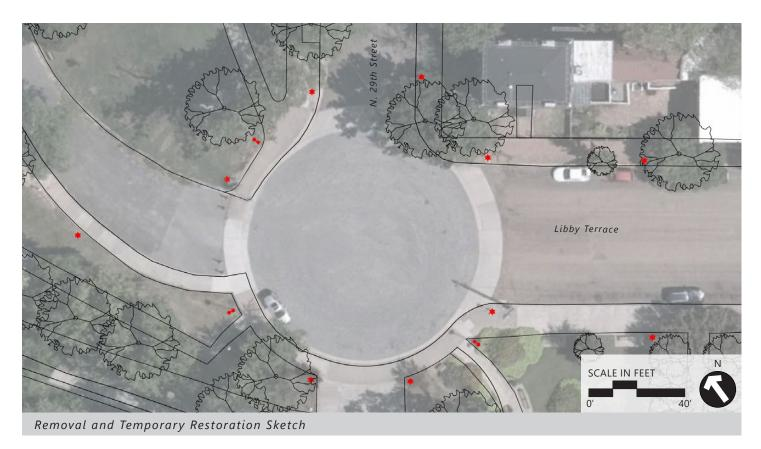
PLANT LIST

Symbol	Qty	Botanical Name	Common Name	Specification
Large Shr	ubs			
RHU	3	Rhus typhina*	Staghorn Sumac	5' Ht., 3'-4' Spr., Multi Stem, As shown
ILE	8	llex verticillata	Winterberry	#5, 24" x 18", 48" o.c.
*Alterno	ite Evergreer	n Species for Rhus typhina:		
	J	Rhaphiolepis x 'Montic'	Majestic Beauty Indian Hawthorn	5' Ht., 3'-4' Spr., Multi-Stem
Small Shr	ubs			
HEM ITE	400 42	Hemerocallis spp. Itea virginica 'Henry's Garnet'*	Daylily species Virginia Sweetspire	#1, 12" x 8", 18" o.c. #7, 20" x 20", 4' o.c.
*Alterno	ate Evergreer	n Species for Itea virginica: Abelia x grandiflora 'Hopley's'	Hopley's Abelia	#3, 15" x 15", 36" o.c.









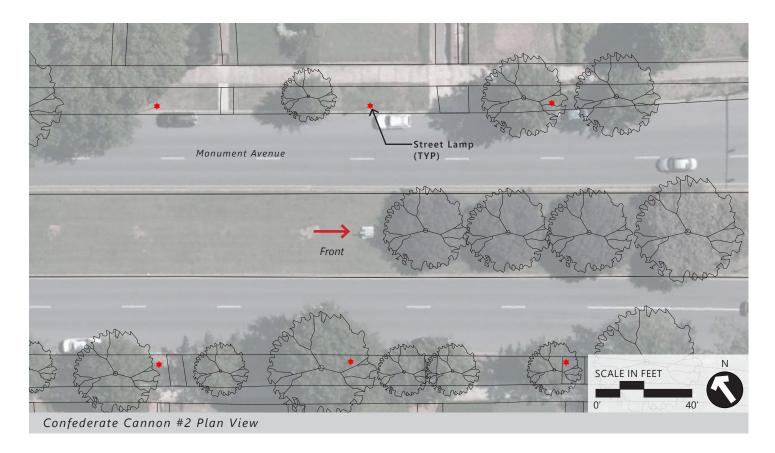


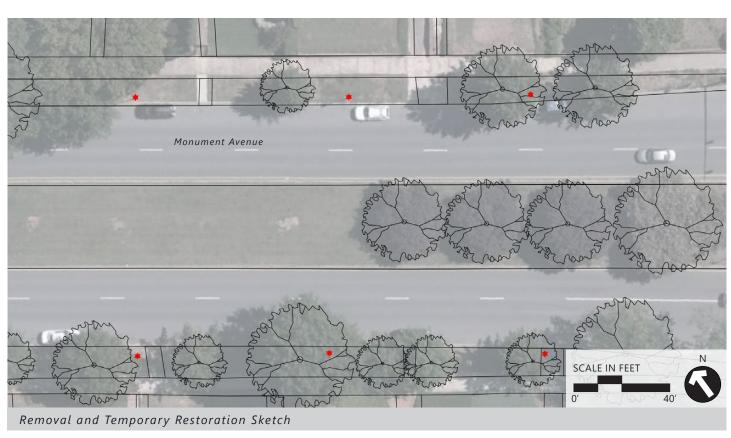
Confederate Soldiers and Sailors Monument

- 1. Removal of the stone associated with the monument is not part of this document and will be addressed separately.
- 2. The monument, steps, fence, and curb to be removed and replaced with granite cobblestone paving to match the existing paving from the Department of Public Works inventory.
- 3. Existing light fixtures focused on the former monuments will be turned off and removed or replaced with pedestrian scale lighting as appropriate to the location.







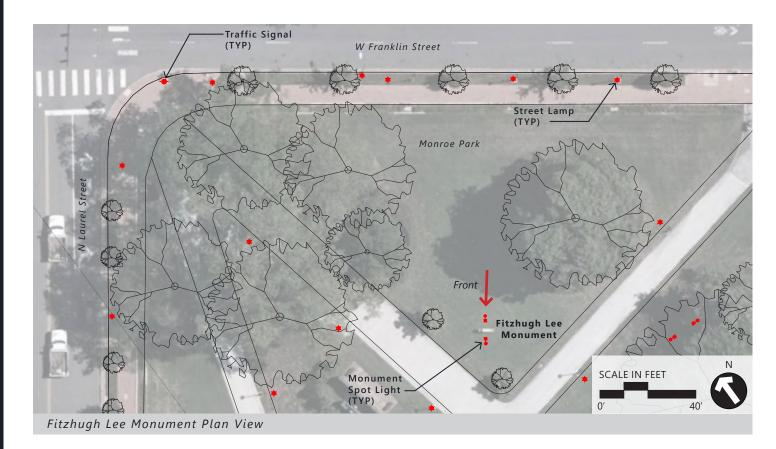


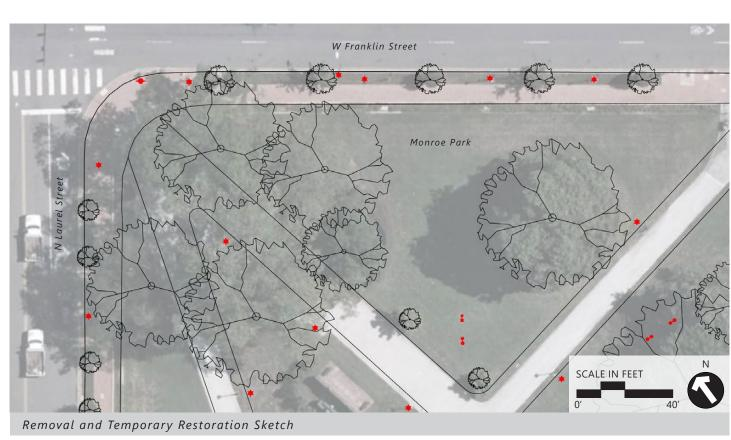


- 1. Removal of the stone associated with the monument is not part of this document and will be addressed separately.
- 2. The disturbed area following removal of the cannon and base shall be seeded to match the grass species of the surrounding area.









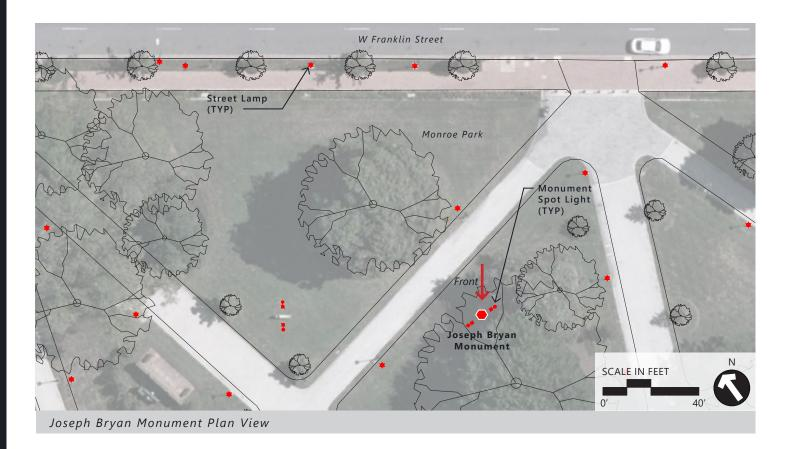


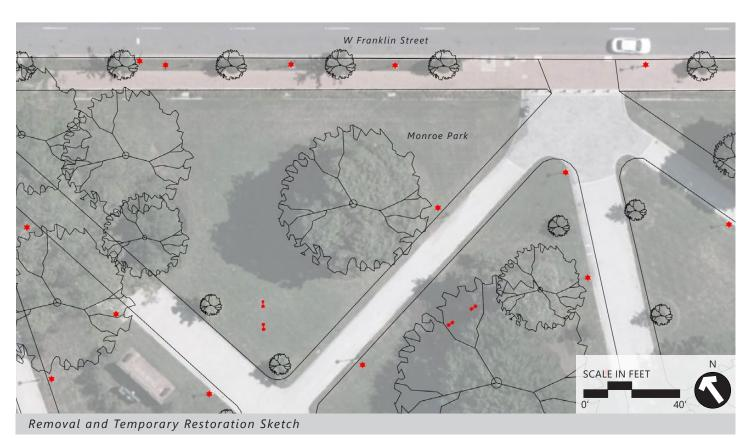
Fitzhugh Lee Monument

- 1. Removal of the stone associated with the monument is not part of this document and will be addressed separately.
- 2. The disturbed area following removal of the monument and base shall be seeded to match the grass species of the surrounding area.
- 3. Existing light fixtures focused on the former monuments will be turned off and removed or replaced with pedestrian scale lighting as appropriate to the location.











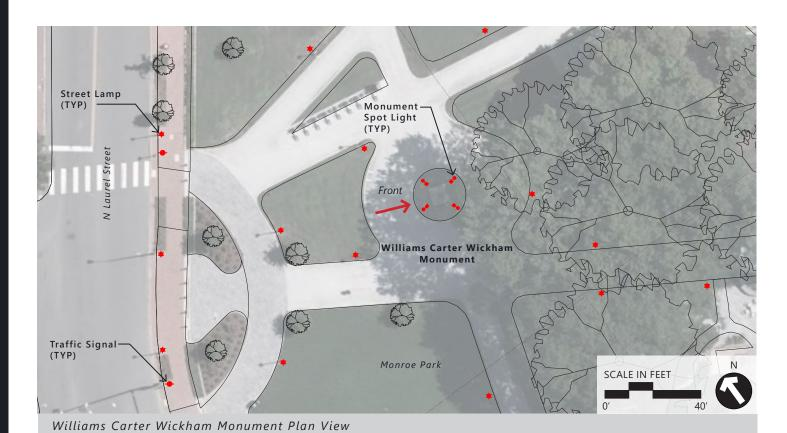
Joseph Bryan Monument

- 1. Removal of the stone associated with the monument is not part of this document and will be addressed separately.
- 2. The disturbed area following removal of the monument and base shall be mulched to match the surrounding area.
- 3. Existing light fixtures focused on the former monuments will be turned off and removed or replaced with pedestrian scale lighting as appropriate to the location.





Removal and Temporary Restoration Sketch







Williams Carter Wickham Monument

GENERAL NOTES

- 1. Removal of the stone associated with the monument is not part of this document and will be addressed separately.
- 2. The disturbed area following removal of the monument and base shall be seeded to match the grass species of the surrounding area.
- 3. Existing light fixtures focused on the former monuments will be turned off and removed or replaced with pedestrian scale lighting as appropriate to the location.





Large Shrubs











Small Shrubs



Abelia x grandiflora 'Hopley's' Hopley's Abelia



Hemerocallis spp.
Daylily species



Itea virginica 'Henry's Garnet' Virginia Sweetspire



Rudbeckia fulgida sullivantii 'Goldsturm' Blackeyed Susan

Grasses



Muhlenbergia capillaris Pink Muhly Grass





City of Richmond Confederate Monument Location Temporary Treatments #1 - A.P. Hill Monument

Requested By: Wayne Robinson, PLA - VHB Date 4/30/2021

Line Item	Description	Quantity	Unit	Price	Amount
1	Mobilization	1	LS	\$ 2,500.00	\$ 2,500.00
2	Maintenance of Traffic	1	LS	\$ 10,000.00	\$ 10,000.00
3	Erosion and Sediment Control/Inlet Protection	1	LS	\$ 5,000.00	\$ 5,000.00
4	Clearing and Grubbing	0	Acres	\$ -	\$ -
5	Supplementary Clearing and Grubbing	0	Acres	\$ -	\$ -
6	Unclassified Excavation	130	CY	\$ 32.00	\$ 4,160.00
7	Borrow Excavation	0	CY	\$ 32.00	\$ -
8	Removal of Existing Asphalt Pavement 8"	0	SY	\$ 115.00	\$ -
9	Removal of Existing Concrete 6"	0	SY	\$ 125.00	\$ -
10	Fine Grading	0	SY	\$ 20.00	\$ -
11	Compacted Fill	30	CY	\$ 30.00	\$ 900.00
12	Base Rock - compacted	20	CY	\$ 60.00	\$ 1,200.00
13	Asphalt - City DPW Standard	88	SY	\$ 110.00	\$ 9,680.00

City of Richmond Confederate Monument Location Temporary Treatments #2 - Matthew F. Maury Monument

Requested By: Wayne Robinson, PLA - VHB Date 4/30/2021

Line Item	Description	Quantity	Unit		Price		Amount
1	Mobilization	1	LS	\$	2,500.00	\$	2,500.00
2	Maintenance of Traffic	1	LS	\$	10,000.00	\$	10,000.00
3	Erosion and Sediment Control/Inlet Protection	1	LS	\$	5,000.00	\$	5,000.00
4	Clearing and Grubbing	0	Acres	\$	-	\$	-
5	Supplementary Clearing and Grubbing	0	Acres	\$	-	\$	-
6	Unclassified Excavation	36	CY	\$	32.00	\$	1,152.00
7	Borrow Excavation	0	CY	\$	32.00	\$	-
8	Removal of Existing Asphalt Pavement 8"	0	SY	\$	115.00	\$	-
9	Removal of Existing Concrete 6"	0	SY	\$	125.00	\$	-
10	Fine Grading	54	SY	\$	20.00	\$	1,080.00
11	Compacted Fill	0	CY	\$	30.00	\$	-
12	Planting Mix	40	CY	\$	50.00	\$	2,000.00
13	Soil Prep for Sod/Seed	153	SY	\$	25.00	\$	3,825.00
14	Sod - Fescue	153	SY	\$	8.00	\$	1,224.00
15	Chionanthus virginicus - White Fringetree - 5' Ht., Multi	4	EA	\$	250.00	\$	1,000.00
16	Muhlenbergia capillaris - Mhuly Grass - #1	100	EA	\$	12.00	\$	1,200.00
15	Mulch	153	LS	\$	8.00	\$	1,224.00
16	Watering During Establishment - 90 days - 3 per week	36	EA	\$	150.00	\$	5,400.00
10	watering During Establishment - 90 days - 3 per week	30	EA	Þ	130.00	Φ	

Estimated Cost \$ 35,605.00

City of Richmond Confederate Monument Location Temporary Treatments #3 - Stonewall Jackson Monument

Requested By: Wayne Robinson, PLA - VHB Date 4/30/2021

Line Item	Description	Quantity	Unit	Price	Amount
1	Mobilization	1	LS	\$ 2,500.00	\$ 2,500.00
2	Maintenance of Traffic	1	LS	\$ 10,000.00	\$ 10,000.00
3	Erosion and Sediment Control/Inlet Protection	1	LS	\$ 5,000.00	\$ 5,000.00
4	Clearing and Grubbing	0	Acres	\$ -	\$ -
5	Supplementary Clearing and Grubbing	0	Acres	\$ -	\$ -
6	Unclassified Excavation	80	CY	\$ 32.00	\$ 2,560.00
7	Borrow Excavation	0	CY	\$ 32.00	\$ -
8	Removal of Existing Asphalt Pavement 8"	0	SY	\$ 115.00	\$ -
9	Removal of Existing Concrete 6"	0	SY	\$ 125.00	\$ -
10	Fine Grading	0	SY	\$ 20.00	\$ -
11	Compacted Fill	40	CY	\$ 30.00	\$ 1,200.00
12	Base Rock - compacted	25	CY	\$ 60.00	\$ 1,500.00
13	Asphalt - City DPW Standard	121	SY	\$ 110.00	\$ 13,310.00

City of Richmond Confederate Monument Location Temporary Treatments #4 - Jeffersoon Davis Monument

Requested By: Wayne Robinson, PLA - VHB Date 4/30/2021

Line Item	Description	Quantity	Unit	Price	Amount
1	Mobilization	1	LS	\$ 2,500.00	\$ 2,500.00
2	Maintenance of Traffic	1	LS	\$ 10,000.00	\$ 10,000.00
3	Erosion and Sediment Control/Inlet Protection	1	LS	\$ 5,000.00	\$ 5,000.00
4	Clearing and Grubbing	0	Acres	\$ -	\$ -
5	Supplementary Clearing and Grubbing	0	Acres	\$ -	\$ -
6	Unclassified Excavation	94	CY	\$ 32.00	\$ 3,008.00
7	Borrow Excavation	0	CY	\$ 32.00	\$ -
8	Removal of Existing Asphalt Pavement 8"	0	SY	\$ 115.00	\$ -
9	Removal of Existing Concrete 6"	0	SY	\$ 125.00	\$ -
10	Fine Grading	142	SY	\$ 20.00	\$ 2,840.00
11	Compacted Fill	0	CY	\$ 30.00	\$ -
12	Planting Mix	94	CY	\$ 50.00	\$ 4,700.00
13	Soil Prep for Sod/Seed	0	SY	\$ 25.00	\$ -
14	Sod - Fescue	0	SY	\$ 8.00	\$ -
15	Chionanthus virginicus - White Fringetree - 5' Ht., Multi	3	EA	\$ 250.00	\$ 750.00
16	Ilex verticillata - Winterberry - #5	6	EA	\$ 65.00	\$ 390.00
	Hemerocallis spp Daylily - #1	135	EA	\$ 12.00	\$ 1,620.00
	Itea virginica 'Henery's Garnet' - Virginia Sweetspire - #3	39	EA	\$ 45.00	\$ 1,755.00
	Rudbeckia fulgida 'Goldstrum' - Blackeyed Susan - 4" Pots	195	EA	\$ 8.00	\$ 1,560.00
15	Mulch	142	SY	\$ 8.00	\$ 1,136.00
16	Watering During Establishment - 90 days - 3 per week	36	EA	\$ 150.00	\$ 5,400.00

City of Richmond Confederate Monument Location Temporary Treatments #5 - Confederate Cannon #1

Requested By: Wayne Robinson, PLA - VHB Date 4/30/2021

Line Item	Description	Quantity	Unit	Price	Amount
1	Mobilization	1	LS	\$ 500.00	\$ 500.00
2	Maintenance of Traffic	1	LS	\$ 1,000.00	\$ 1,000.00
3	Erosion and Sediment Control/Inlet Protection	0	LS	\$ 5,000.00	\$ -
4	Clearing and Grubbing	0	Acres	\$ -	\$ -
5	Supplementary Clearing and Grubbing	0	Acres	\$ -	\$ -
6	Unclassified Excavation	0	CY	\$ 32.00	\$ -
7	Borrow Excavation	0	CY	\$ 32.00	\$ -
8	Removal of Existing Asphalt Pavement 8"	0	SY	\$ 115.00	\$ -
9	Removal of Existing Concrete 6"	0	SY	\$ 125.00	\$ -
10	Fine Grading	0	SY	\$ 20.00	\$ -
11	Compacted Fill	0	CY	\$ 30.00	\$ -
12	Planting Mix	0	CY	\$ 50.00	\$ -
13	Soil Prep for Sod/Seed	4	SY	\$ 25.00	\$ 100.00
14	Sod - Fescue	4	SY	\$ 8.00	\$ 32.00
15	Mulch	0	SY	\$ 8.00	\$ -
16	Watering During Establishment - 60 days - 3 per week	24	EA	\$ 150.00	\$ 3,600.00

City of Richmond Confederate Monument Location Temporary Treatments #6 - J.E.B. Stuart Monument

Requested By: Wayne Robinson, PLA - VHB Date 4/30/2021

Line Item	Description	Quantity	Unit	Price	Amount
1	Mobilization	1	LS	\$ 2,500.00	\$ 2,500.00
2	Maintenance of Traffic	1	LS	\$ 10,000.00	\$ 10,000.00
3	Erosion and Sediment Control/Inlet Protection	1	LS	\$ 5,000.00	\$ 5,000.00
4	Clearing and Grubbing	0	Acres	\$ -	\$ =
5	Supplementary Clearing and Grubbing	0	Acres	\$ -	\$ -
6	Unclassified Excavation	136	CY	\$ 32.00	\$ 4,352.00
7	Borrow Excavation	0	CY	\$ 32.00	\$ =
8	Removal of Existing Asphalt Pavement 8"	0	SY	\$ 115.00	\$ -
9	Removal of Existing Concrete 6"	0	SY	\$ 125.00	\$ =
10	Fine Grading	207	SY	\$ 20.00	\$ 4,140.00
11	Compacted Fill	0	CY	\$ 30.00	\$ -
12	Planting Mix	136	CY	\$ 50.00	\$ 6,800.00
13	Soil Prep for Sod/Seed	0	SY	\$ 25.00	\$ =
14	Sod - Fescue	0	SY	\$ 8.00	\$ -
15	Rhus typhina - Staghorn Sumac - 5' Ht., Multi	3	EA	\$ 250.00	\$ 750.00
16	Ilex verticillata - Winterberry - #5	8	EA	\$ 65.00	\$ 520.00
	Hemerocallis spp Daylily - #1	400	EA	\$ 12.00	\$ 4,800.00
	Itea virginica 'Henery's Garnet' - Virginia Sweetspire - #3	42	EA	\$ 45.00	\$ 1,890.00
15	Mulch	207	SY	\$ 8.00	\$ 1,656.00
16	Watering During Establishment - 90 days - 3 per week	36	EA	\$ 150.00	\$ 5,400.00

City of Richmond Confederate Monument Location Temporary Treatments #7 - Confederate Soldiers and Sailers Monument

Requested By: Wayne Robinson, PLA - VHB Date 4/30/2021

Line Item	Description	Quantity	Unit	Price		Amount
1	Mobilization	1	LS	\$	2,500.00	\$ 2,500.00
2	Maintenance of Traffic	1	LS	\$	5,000.00	\$ 5,000.00
3	Erosion and Sediment Control/Inlet Protection	1	LS	\$	5,000.00	\$ 5,000.00
4	Clearing and Grubbing	0	Acres	\$	-	\$ -
5	Supplementary Clearing and Grubbing	0	Acres	\$	-	\$ -
6	Unclassified Excavation	58	CY	\$	32.00	\$ 1,856.00
7	Borrow Excavation	0	CY	\$	32.00	\$ -
8	Removal of Existing Asphalt Pavement 8"	0	SY	\$	115.00	\$ -
9	Removal of Existing Concrete 6"	0	SY	\$	125.00	\$ -
10	Fine Grading	0	SY	\$	20.00	\$ -
11	Compacted Fill	30	CY	\$	30.00	\$ 900.00
12	Base Rock - compacted	20	CY	\$	60.00	\$ 1,200.00
13	Cobblestone Installation - from DPW inventory	88	SY	\$	200.00	\$ 17,600.00

DISASSEMBLY OF A.P. HILL GRAVE MEMORIAL AND THE 5 CONFEDERATE MONUMENT PEDESTAL BASES ON MONUMENT AVENUE

INTRODUCTION:

All six pedestal bases are constructed of granite blocks and plinths.

All have capstones had bronze statuary base plates attached with bronze pins or bolts. Some capstones may have a lightening rod attachment into and through the pedestal base.

All granite components must be crane lifted with straps for disassembly.

Typically, all stone components are dry laid; any mortar is only applied to hide surface joinery. This mortar is removed prior to lifting by crew using a hand grinder with a stone blade; access is by man-lift. Some of the pedestal bases may have internal/hidden bronze pins or straps which may need to be cut or removed prior to lifting. Holes may need to be drilled into the hidden face of some stone components to allow for pin insertion and lifting access.

Typically, base blocks which square off the foundation are filled with concrete and demolition is required.

A.P. HILL GRAVE MEMORIAL: (For picture, see page 3/3)

Statue Removal:

Unbolt pins or, if necessary, cut out pins from base plate for the release of the statue baseplate. Cut plate will be welded back in place after removal of the statue.

Possible lightening rod and cable may be attached to baseplate and must be cut. Statue is strapped by chest and arms for crane lift and transported on tire dunnage or pallet with dunnage if required.

Stone removal:

45 block and plinth stones compose the pedestal base, plus a stone and brick sarcophagus below grade. Human remains removal coordinated by Department of Historic resources.

Access:

Ample room in the roundabout intersection for crew and equipment, however this is a heavily trafficked commuter route so security and detour strategy must be planned.

3 day minimum disassembly, likely more depending on contractor's needs.

CONFEDERATE SOLDIER AND SAILOR'S: (For picture, see page 3/3)

Stone removal:

90 ft. height of the column base requires added considerations for wind and weather. There are 104 stone components, or more; the very large cap stone group (8 stones) and 13 disc stones are very heavy and this removal is made more challenging due to the height.

Five (5) base plinths and 48 slab/plinths total all the stones to grade Access:

Ample room in the roundabout intersection for crew and equipment; minimal traffic control- resident access only: some security needed at park boundary.

Contractor must appraise time needed for entire removal to grade.

(Continued)

DISASSEMBLY OF A.P. HILL GRAVE MEMORIAL AND THE 5 CONFEDERATE MONUMENT PEDESTAL BASES ON MONUMENT AVENUE

J.E.B. STUART: (For picture, see page 3/3)

Stone removal:

120 block and plinth stones compose the pedestal base: cap stone 2; face plinths 4; architrave (molding) 10; block/plinths 26; slab plinths 28; curb blocks 28.

Access:

Ample room in the roundabout intersection for crew and equipment, however this is a heavily trafficked intersection so security and detour strategy may be extensive.

3 day minimum disassembly, likely more depending on contractor's needs.

Contractor must appraise time needed for entire removal to grade.

JEFFERSON DAVIS: (For picture, see page 3/3)

Stone removal:

Initial removal would likely include the capstone group, column discs and rings and column base plinths; this totals 20 large stone components with multiple bronze stars, letters and a plaque still attached; the Davis bronze statue base totals 6 plinth blocks.

Removal of these 26 large statuary related components would clear the center space for the amphitheater-like structure. Complete removal of the over 300 architectural stone components for this part of the memorial will be a multi-week long project and will requires contractor's appraisal for an accurate estimate of time required for such.

STONEWALL JACKSON: (For picture, see page 3/3)

Stone removal:

32 block and plinth stones, some very large, compose this pedestal base. In addition to demolition of interior concrete, the brick pavers and concrete curb will also need to be demolished to remove everything grade.

Access:

Ample room in the roundabout intersection for crew and equipment, however this is a heavily trafficked intersection so security and detour strategy may be extensive.

3 day minimum disassembly, likely more depending on contractor's needs.

Contractor must appraise time needed for entire removal to grade.

MATTHEW FONTAINE MAURY: (For picture, see page 3/3)

Stone removal:

72 block and plinth stones compose the globe and the statue pedestal bases and curbing.

In addition to demolition of interior concrete, the brick pavers and concrete curb will also need to be demolished to remove everything to grade.

(Continued, Confederate Statues Base Pedestal Pictures) DISASSEMBLY OF A.P. HILL GRAVE MEMORIAL AND THE 5 CONFEDERATE **MONUMENT PEDESTAL BASES ON MONUMENT AVENUE**

A.P. HILL GRAVE MEMORIAL:

CONFEDERATE SOLDIER AND SAILOR'S:



J.E.B. STUART



JEFFERSON DAVIS MEMORIAL



STONEWALL JACKSON:



MATTHEW FONTAINE MAURY:

