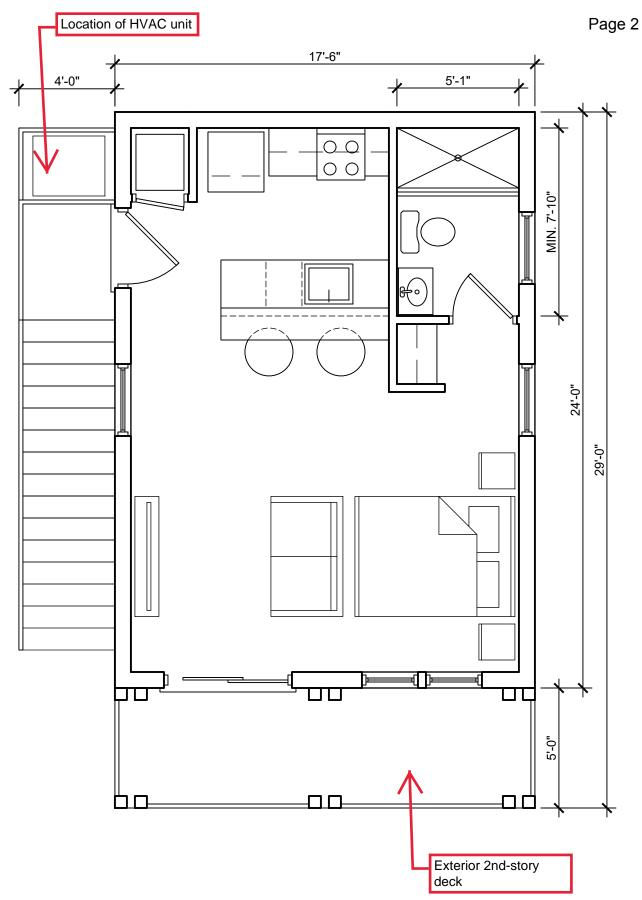


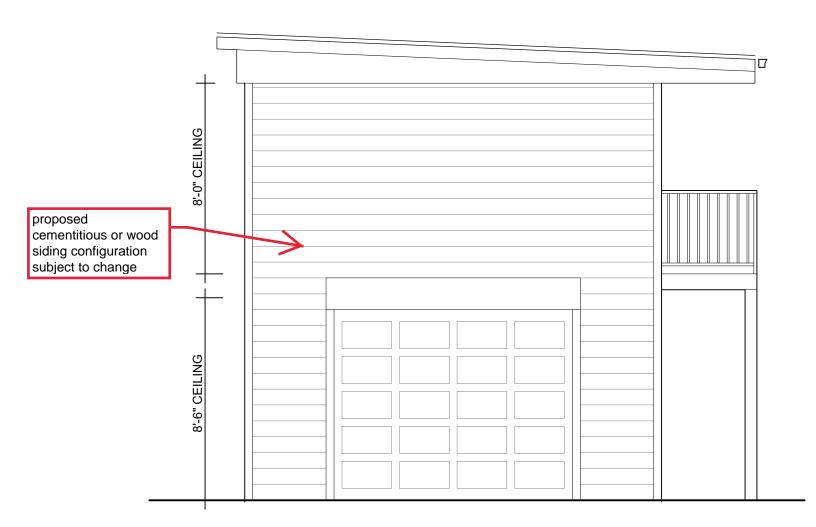
FLOOR: 1



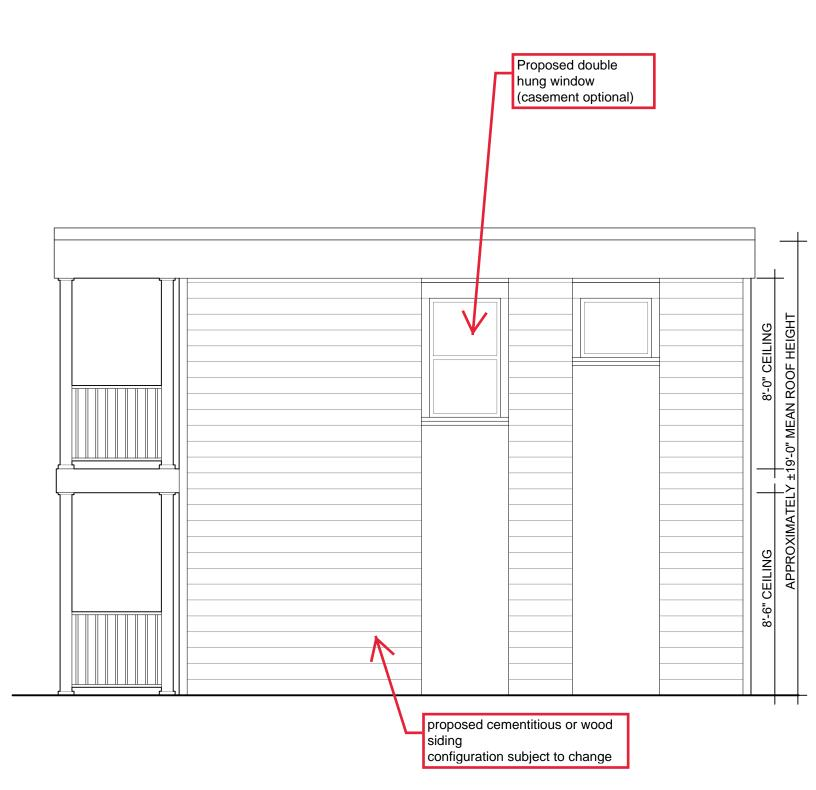
FLOOR: 2



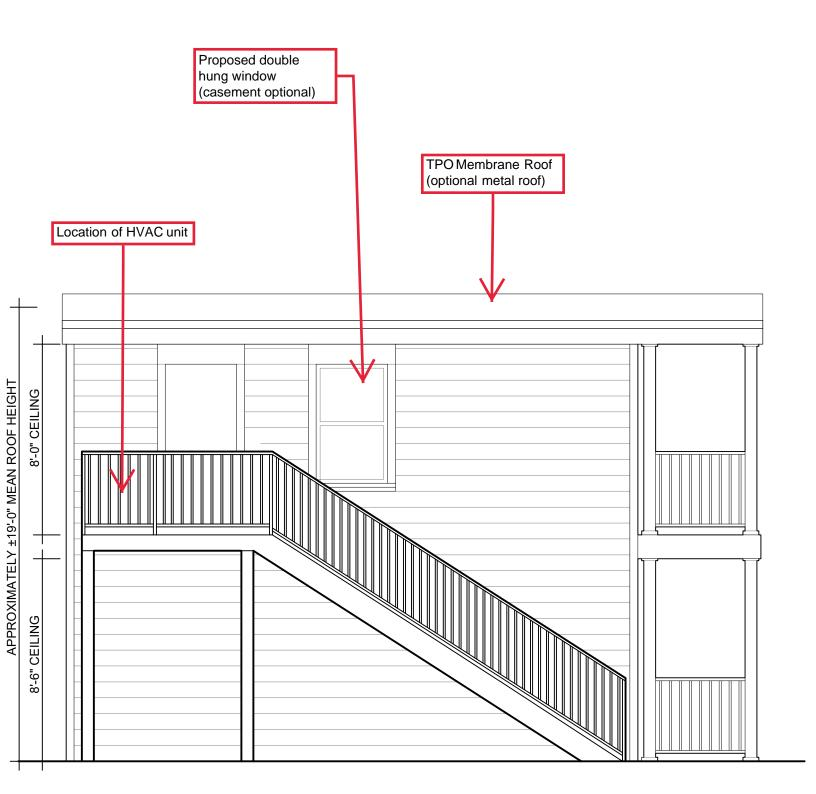
ELEVATION: NORTH



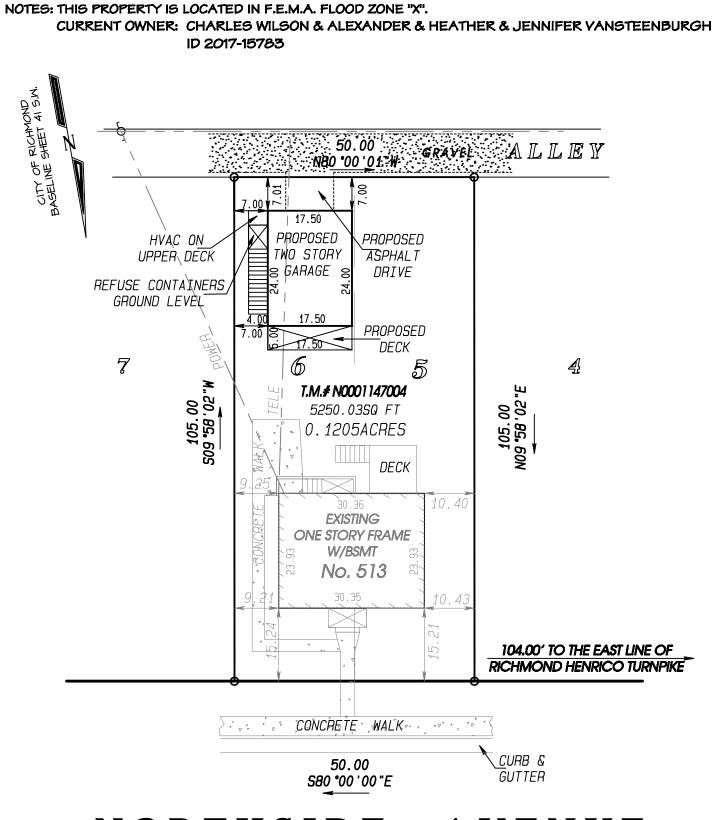
ELEVATION: SOUTH



ELEVATION: WEST



ELEVATION: EAST



NORTHSIDE AVENUE

70' +/- R/W

PLOT PLAN SHOWING PROPOSED IMPROVEMENTS
ON LOT 5 & 6, BLOCK 7, PLAN OF "NORTHSIDE PLACE"
IN THE CITY OF RICHMOND, VIRGINIA.

SITE PLAN, DATE 9/02/2020 per below seal

100 09 - 02 - 2020 100 1926 - 10

MCKNIGHT
& ASSOCIATES, P.C.
LAND SURVEYORS PLANNERS

SCALE: 1" = 20°

RICHMOND, VIRGINIA 23235 TELEPHONE (804) 320-2646

201 TWIN RIDGE LANE

JOB NUMBER: 90042813PP

NOTES: THIS PROPERTY IS LOCATED IN F.E.M.A. FLOOD ZONE "X". CURRENT OWNER: CHARLES WILSON & ALEXANDER & HEATHER & JENNIFER VANSTEENBURGH ID 2017-15783 CITY OF RICHMOND BASELINE SHEET 41 S.M. 50.00 ALLEY NBO 00 01. W ROD (F) 0.6' 0.3 WEST **EAST** METAL SHED, **CONCRET** 2.0 \ WEST FENC Ü WIRE 5 6 S 7 4 T.M.# N0001147004 5250.03SQ FT .00 00 .05. .09. 0.1205ACRES 105. •58 .58° 0.2 ШШ EAS1 **DECK** 0.6' CHAIN LINK FENCE EAST 30.36 10.40 0.8' EAST FENCE ONE STORY FRAME W/BSMT 83 83 CONCRETE FOUNDATION 23. 8 No. 513 0.09'+/- INSIDE VINYL SIDING CHAIN 10.43 2 15. 104.00' TO THE EAST LINE OF 0.6 RICHMOND HENRICO TURNPIKÉ EAST $\overset{r}{\times}$ ROD (F) PINCH PIPE FOUND 0.3' 0.30' EAST OF CORNER EAST CONCRETE WALK-CURB & 50.00 **GUTTER** S80 *00 '00 "E

NORTHSIDE AVENUE

70' +/- R/W

PLAT SHOWING IMPROVEMENTS ON LOT 5 & 6, BLOCK 7, PLAN OF "NORTHSIDE PLACE" IN THE CITY OF RICHMOND, VIRGINIA.



THIS IS TO CERTIFY THAT ON FEBRUARY 28, 2019, I MADE AN ACCURATE FIELD SURVEY OF THE PREMISES SHOWN HEREON; THAT THERE ARE NO ENCROACHMENTS BY IMPROVEMENTS EITHER FROM ADJOINING PREMISES OR FROM SUBJECT PREMISES UPON ADJOINING PREMISES, OTHER THAN AS SHOWN HEREON. THIS SURVEY IS BEING FURNISHED WITHOUT BENEFIT OF A TITLE REPORT. PREMISES SHOWN HEREON IS SUBJECT TO EASEMENTS OF RECORD OR OTHERWISE. TO THE BEST OF MY KNOWLEDGE AND BELIEF, THIS PLAT COMPLIES WITH THE MINIMUM STANDARDS ESTABLISHED BY THE VIRGINIA STATE BOARD OF ARCHITECTS, PROFESSIONAL ENGINEERS, AND LAND SURVEYORS.

SCALE: 1" = 20'



201 TWIN RIDGE LANE RICHMOND, VIRGINIA 23235 TELEPHONE (804) 320-2646

JOB NUMBER: 90042813