

FIRST FLOOR

1ST FLOOR HEATED SQ. FOOTAGE: 1024 S.F. 2208 JOPLIN AVE

SECOND FLOOR

2ND FLOOR HEATED SQ. FOOTAGE: 481 S.F. 2208 JOPLIN AVE

206 & 2208 JOPLIN AVE


REVISION NOTES

2-12-2020 START

SCALE: 1/4" = 1'-0"

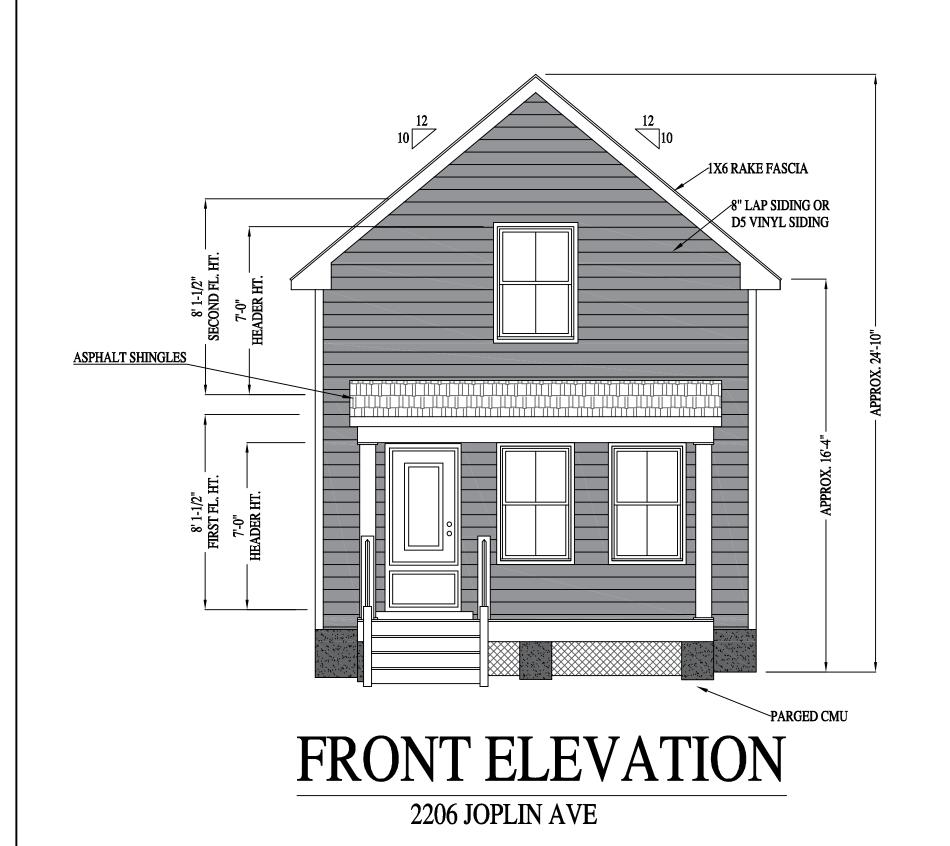
DATE: 2-12-2020

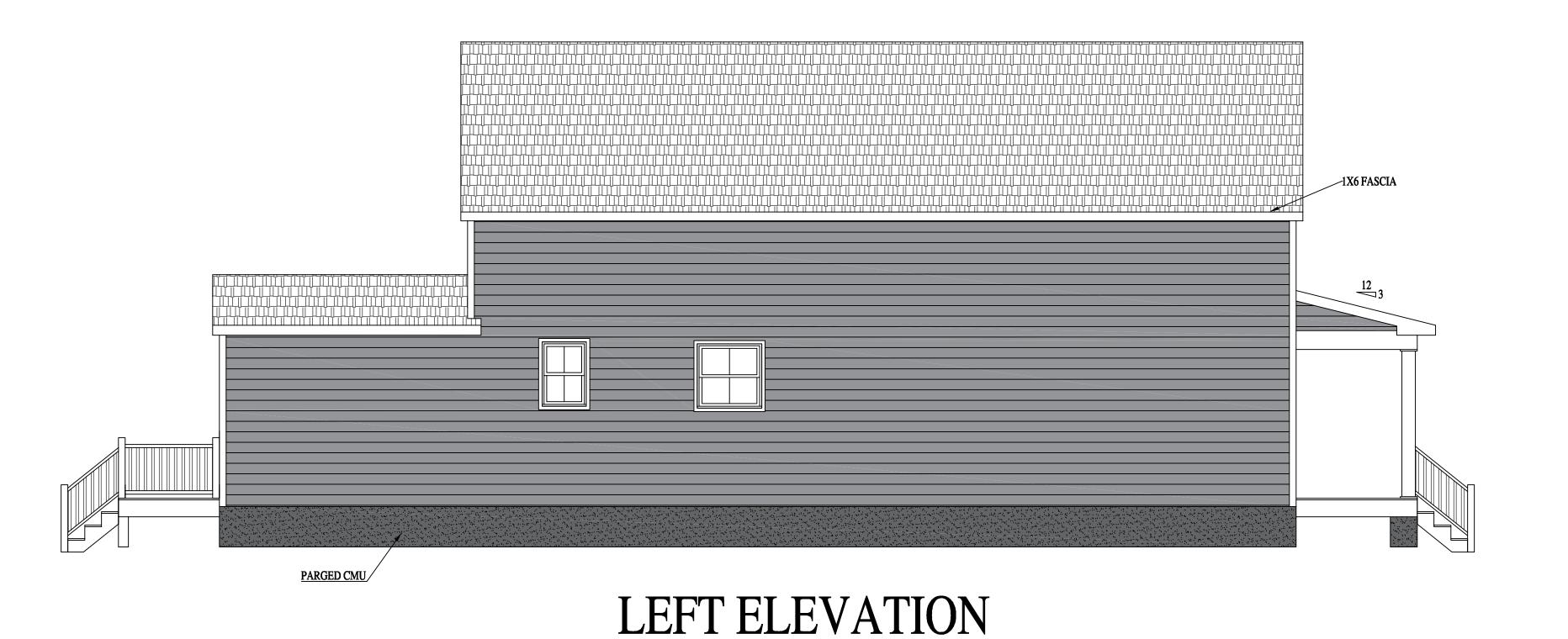
SHEET: **A1.0**



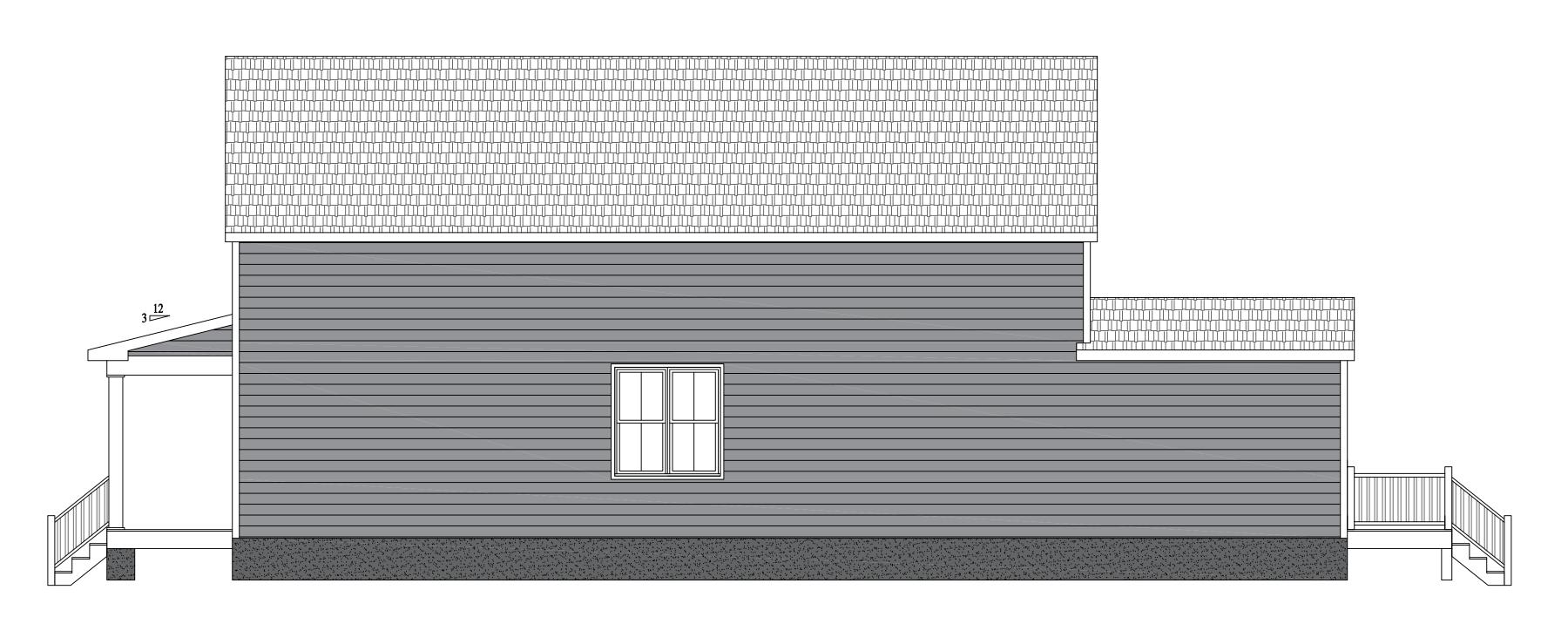
1ST FLOOR HEATED SQ. FOOTAGE: 980 S.F. 2206 JOPLIN AVE

2ND FLOOR HEATED SQ. FOOTAGE: 481 S.F. 2206 JOPLIN AVE





2206 JOPLIN AVE







REAR ELEVATION


206 & 2208 JOPLIN AVE

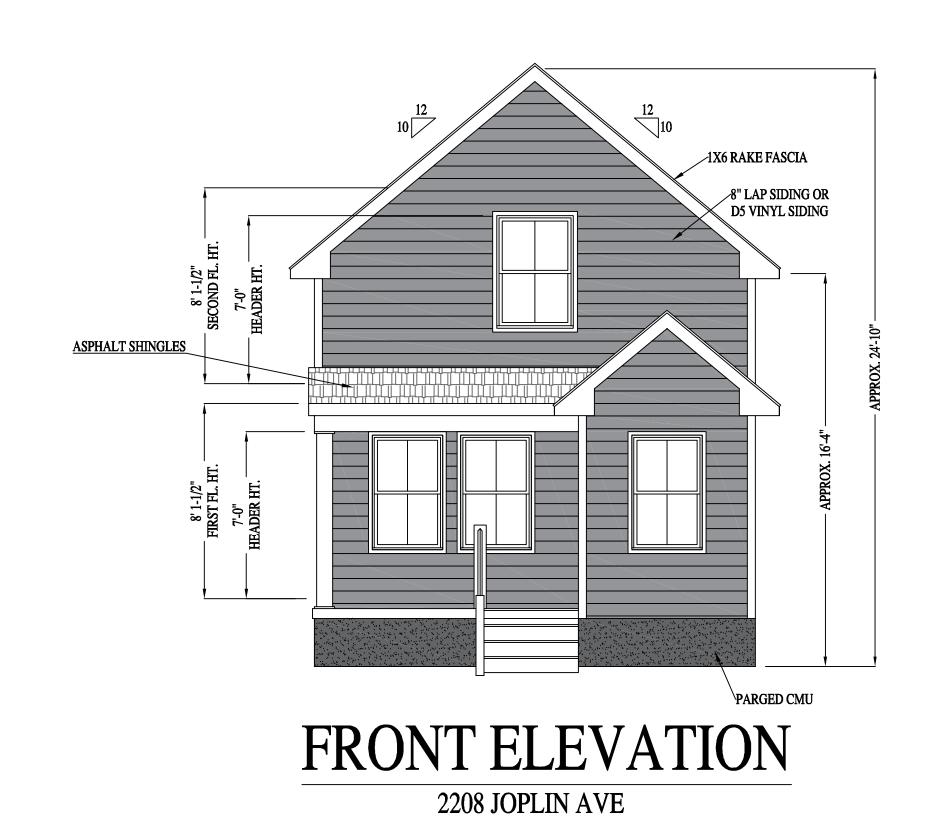
REVISION NOTES	
2-12-2020	START

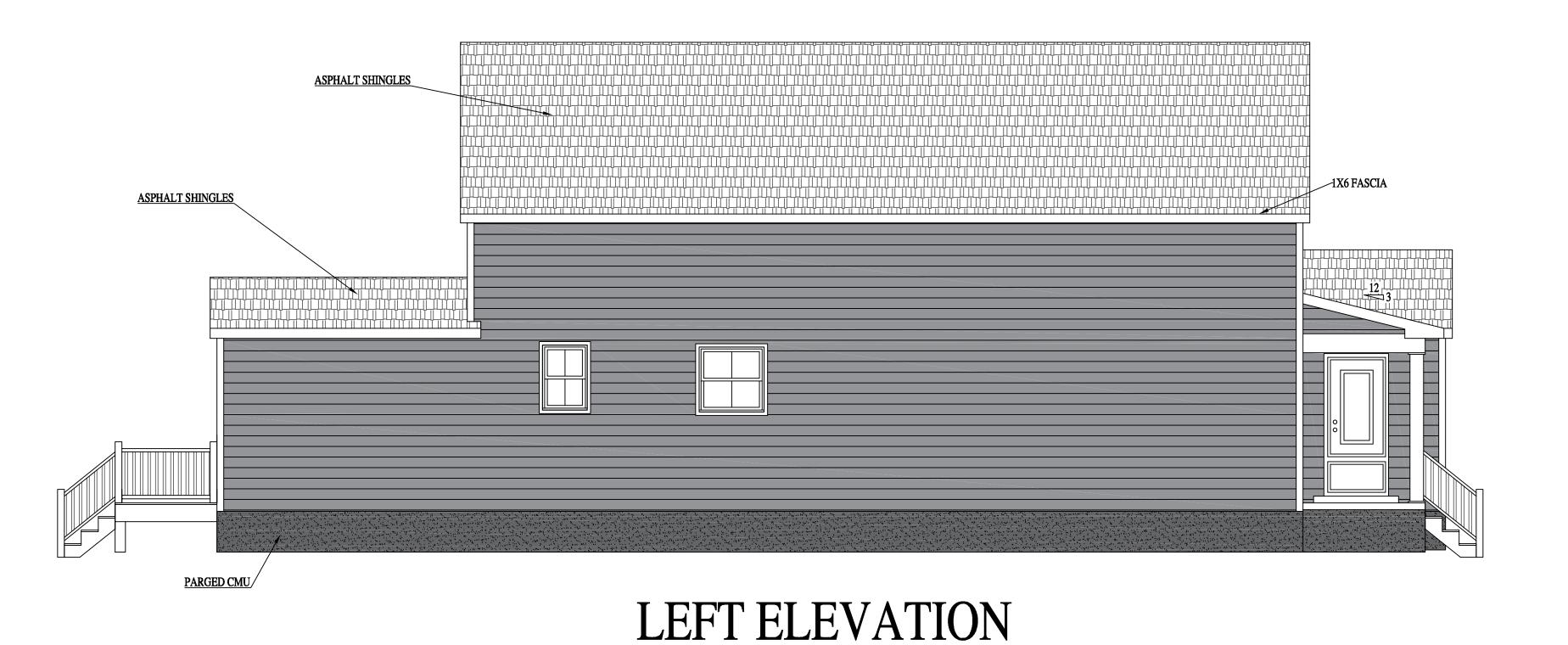
SCALE: 1/4" = 1'-0"

DATE: 2-12-2020

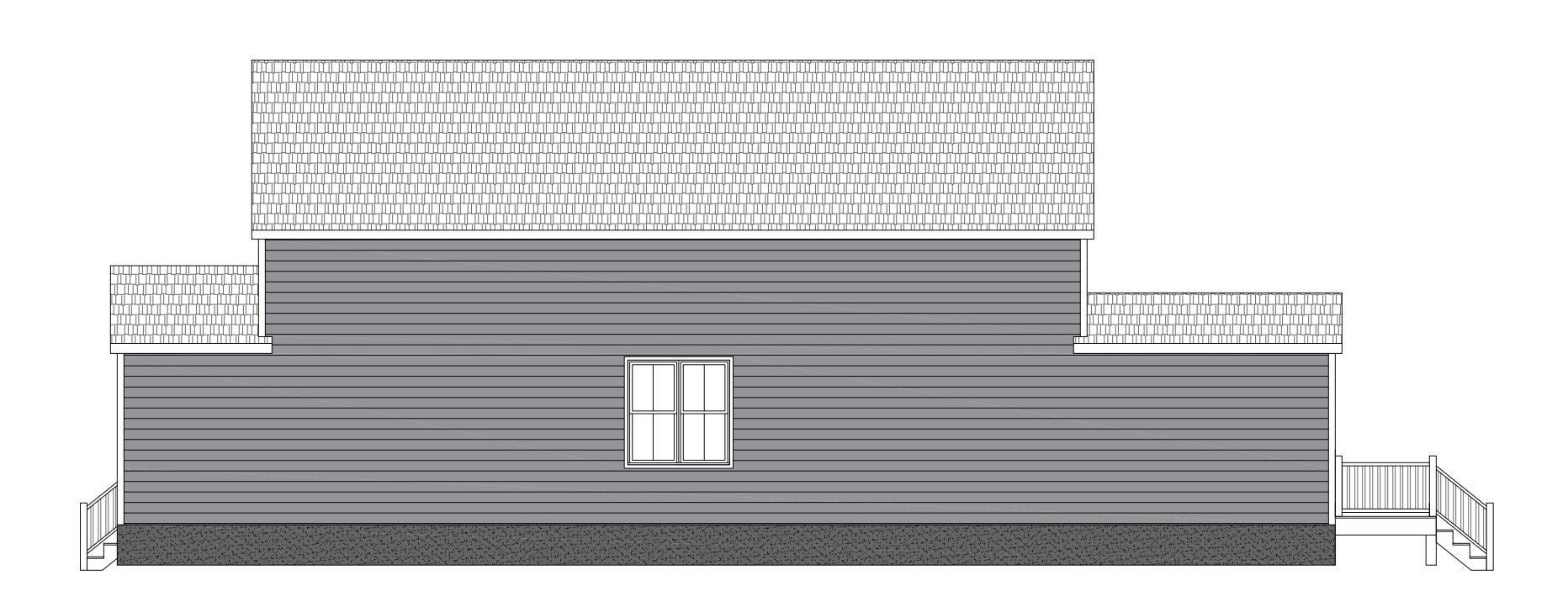
SHEET: **A2.1**





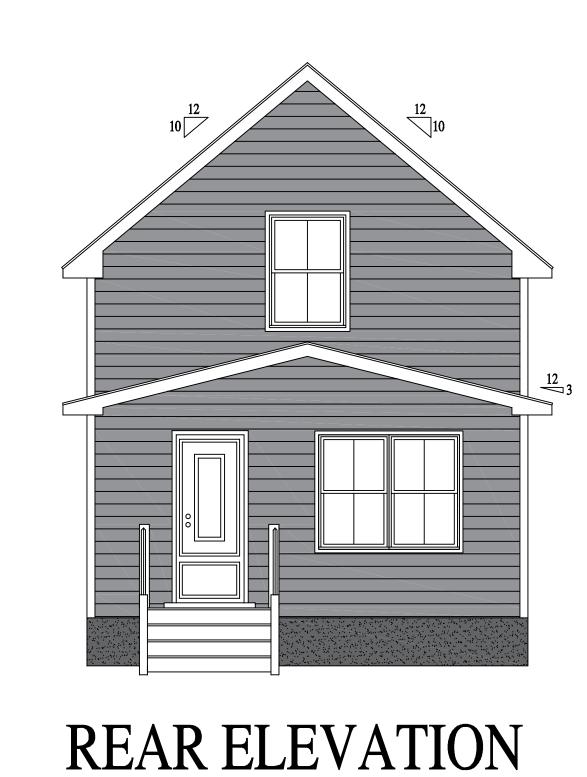


2208 JOPLIN AVE



RIGHT ELEVATION

2208 JOPLIN AVE




REVISION NOTES 2-12-2020 START SCALE:

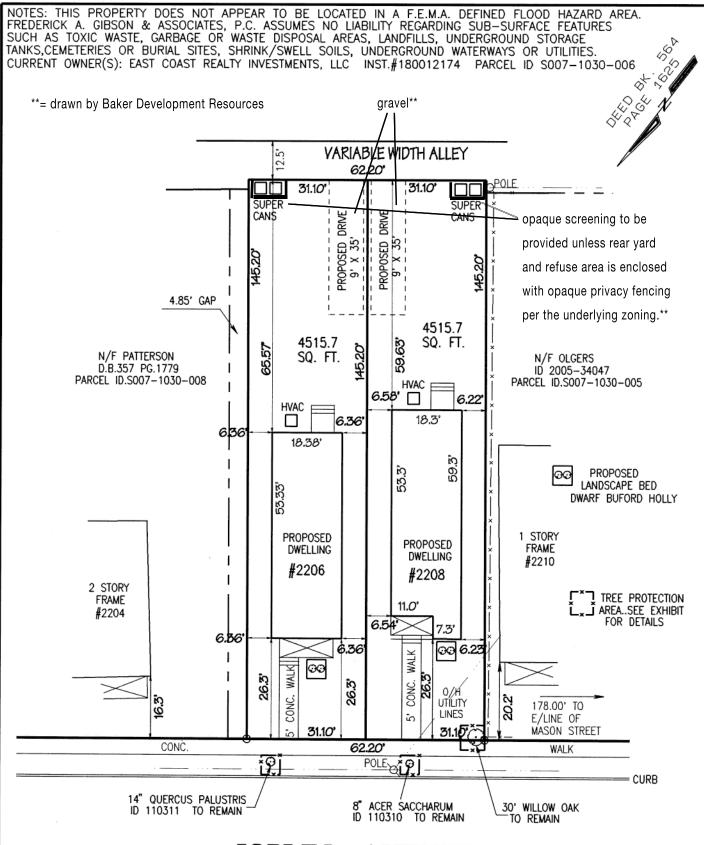
2208 JOPLIN

1/4'' = 1'-0''

DATE: 2-12-2020

> SHEET: A2.2






JOPLIN AVENUE

PLAT SHOWING EXISTING & PROPOSED IMPROVEMENTS & PROPOSED DIVISION OF 2208 JOPLIN AVENUE, IN THE CITY OF RICHMOND, VIRGINIA

SCALE: 1'' = 25'



FREDERICK A. GIBSON & ASSOCIATES, P.C.

LAND SURVEYORS 11521-G MIDLOTHIAN TURNPIKE NORTH CHESTERFIELD, VIRGINIA 23235 PHONE 804 378-4485 FAX 804 378-4487

PROJECT #8809-44 SUP

Standard Protective Buffer Example Drawings Provided by the Urban Forestry Division of the Department of Public Works The City of Richmond, Virginia

Date: December 1, 2020




Exhibit 1

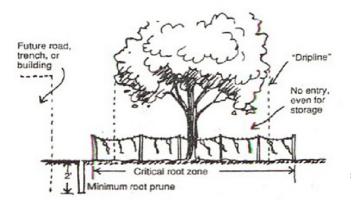


Exhibit 2

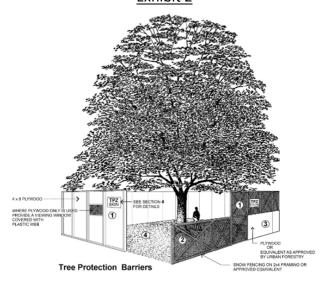


Exhibit 3