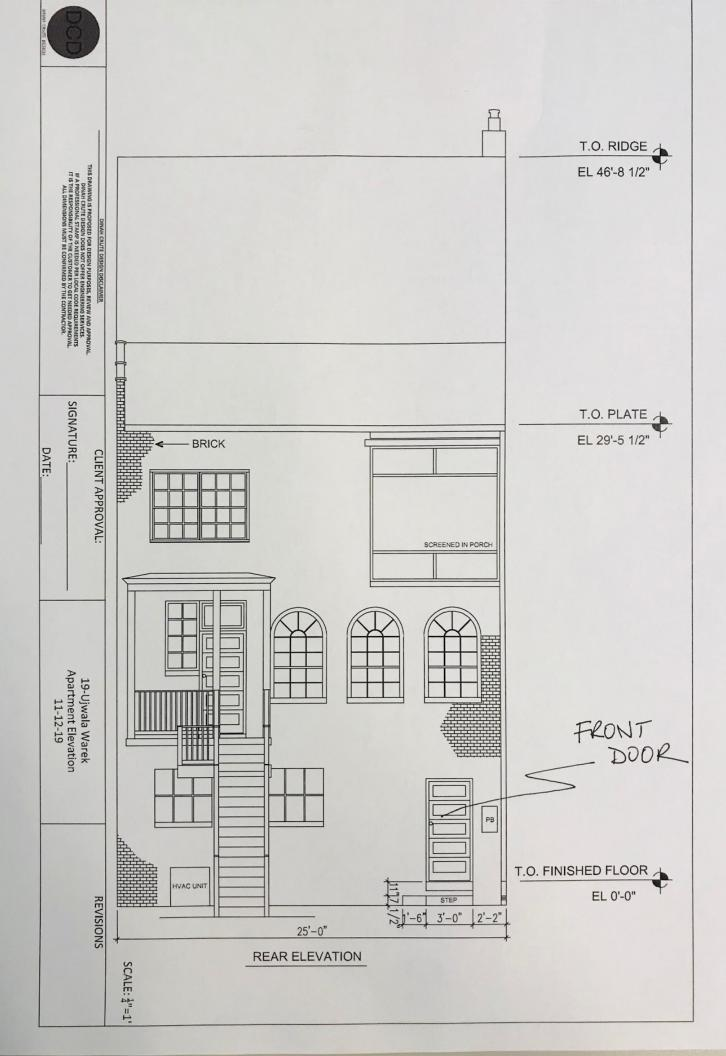
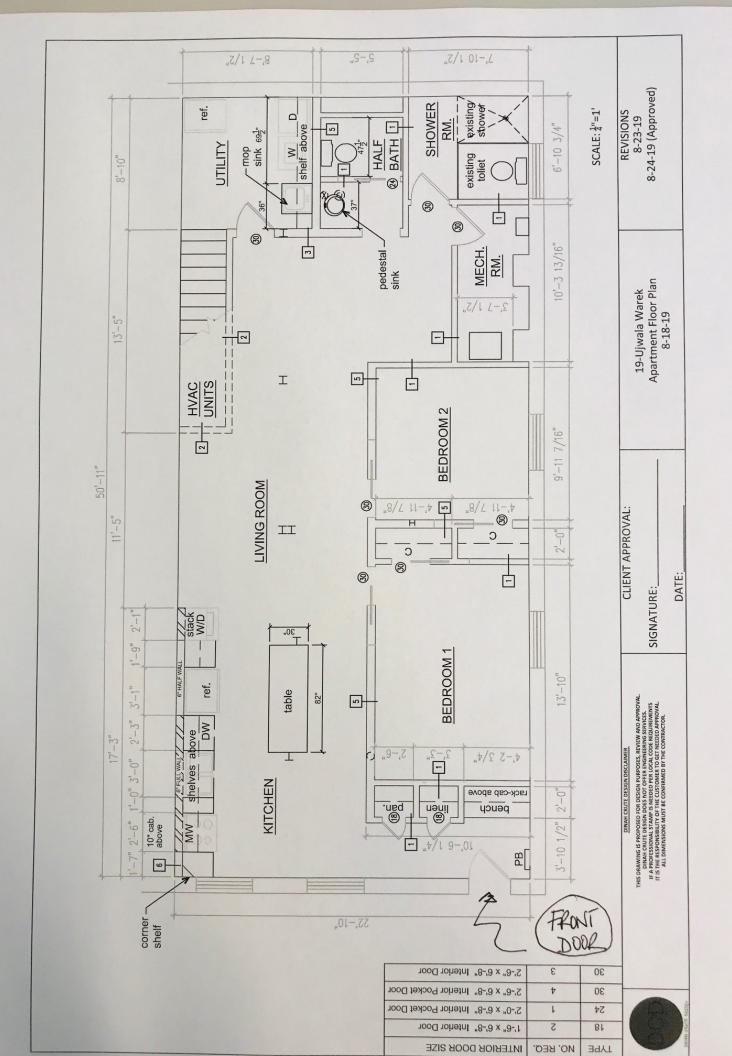


Edwards, Kretz, Lohr & Associates. PLLC

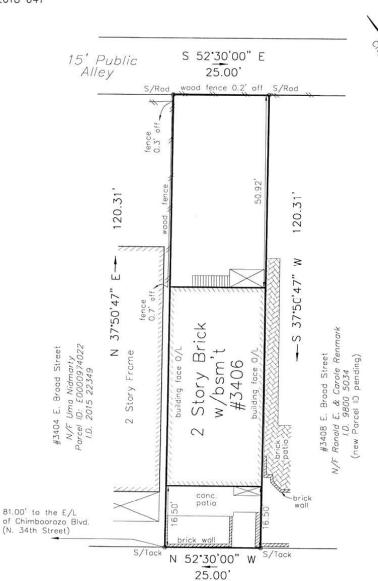
the City of Richmond, VA






Purchaser: Ujwala Warek Current Owners: Ronald E. & Carole Renmark

Parcel ID: E0000974021 I.D. 2018 641 Note: Bearings protracted from City Baseline sheet 25 NW.



## E. BROAD STREET



Survey and Plat of

The Property Known as #3406 E. Broad Street in the City of Richmond, VA

This is to certify that on 02/08/18 I mode on accurate field survey of the premises shown hereon that all improvements and easements known or visible are shown hereon, that there are no encroachments by improvements either from adjoining premises or from subject premises upon adjoining premises other than shown hereon. THIS PLAT WAS MADE WITHOUT THE BENEFIT OF A TITLE SURVEY OR REPORT.

FLOOD INSURANCE NOTE: By graphics plotting only, this property is in ZONE X of the Flood Insurance Rate Map, Community Panel No. 5101290043E effective date of 07/16/14 Exact designations can only be determined by an Elevation Certificate. Based on the above information, this property



Edwards, Kretz, Lohr & Associates, PLLC

Land Surveyors-Planners

Virginia-North Carolina

1900 Byrd Avenue, Suite 103 Richmond, Virginia, 23230 Phone (804) 673–9666 Fax (804) 673–9990

Scale: 1"=20' Drawn: TCJ Date: 02/09/18