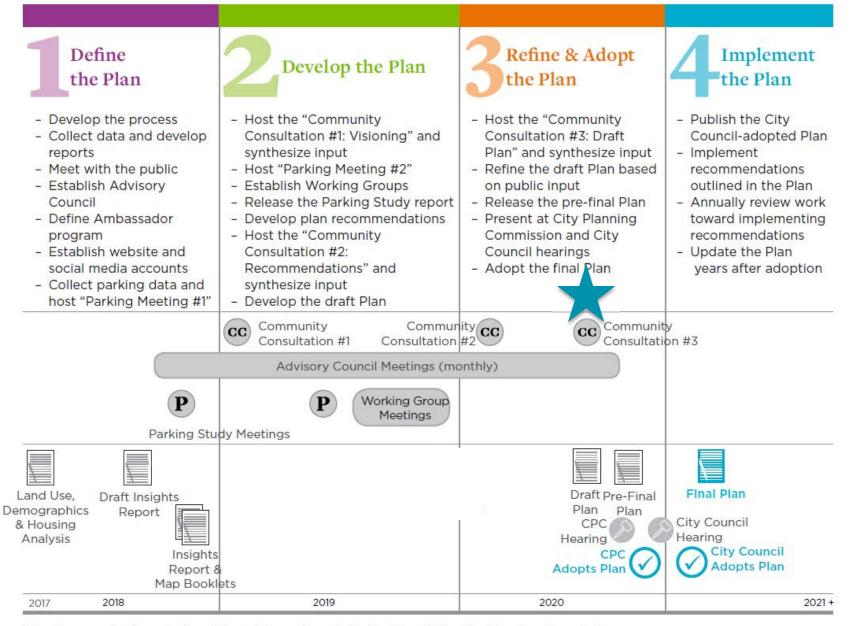
Richmond 300 Update

City Planning CommissionJune 1, 2020



Process



CC = Community Consultation. AC = Advisory Council. P = Parking. CPC = City Planning Commission



Engagement since 2017

6,000+ Individuals
Attended community events/meetings and Richmond 300 meetings

3,300+ Responses to surveys

100+ Richmond 300 public meetings
Forums, Summit, Advisory Council, Sharing
Sessions, Parking, Greater Scott's Addition, etc.

160+ Community events and meetings civic associations, stakeholder groups, festivals, National Night Out

1,000+ Comments on the maps & strategies
Via 2 rounds of review from the Working Groups and the public during CC#2



Community Consultation #3 | June 1 – 29 (revised dates)

Register at www.richmond300.com/draft

Objectives:

- Share the draft Richmond 300 document
- Embolden the community to identify portions of the plan that help advance efforts they are undertaking in their community, business, non-profit, etc.
- Collect edits on the draft plan

Summits will be recorded and posted on www.richmond300.com

City Planning Commission

	Monday	Tuesday	Wednesday	Thursday	Friday
June	1 Draft online 1:30pm: CPC 5pm: Org. Dev.	2	3	4 10am: UDC	5
	8	9 6pm: Inclusive Housing Summit	10 4pm: AC 6pm: Thriving Environment Summit	11 6pm: Greater Scott's Addition Summit	12
	15 1:30pm: CPC 6pm: Downtown Summit - focus on Coliseum	16 6pm: Route-1 / Bellemeade / Bells Summit	17 6pm: Southside Plaza Summit	18 6pm: Stony Point Fashion Park Summit	19
	22	23 3:30pm: CAR 6pm: Diverse Economy Summit	24 6pm: Equitable Transportation Summit	25 4pm: PAC 6pm: High-quality Places Summit	26
	29 Comment Period Ends		Stakeholder Meetings: Planning staff Is s comments received during CC#2 and ho		



1 City-Wide Vision



3 Maps to guide Richmond's growth

Nodes Map

Depicts the places where people and jobs are located and the convergence of many uses and multiple modes of transportation.

Future Land Use Map

Depicts how an area should look and feel in the future; not necessarily what the area is like today.

Future Connections Map

Depicts infrastructure improvements needed to support the envisioned development pattern.

5 Topic Visions

with goals, objectives, and strategies







DIVERSE ECONOMY



INCLUSIVE HOUSING



THRIVING ENVIRONMENT

Vision

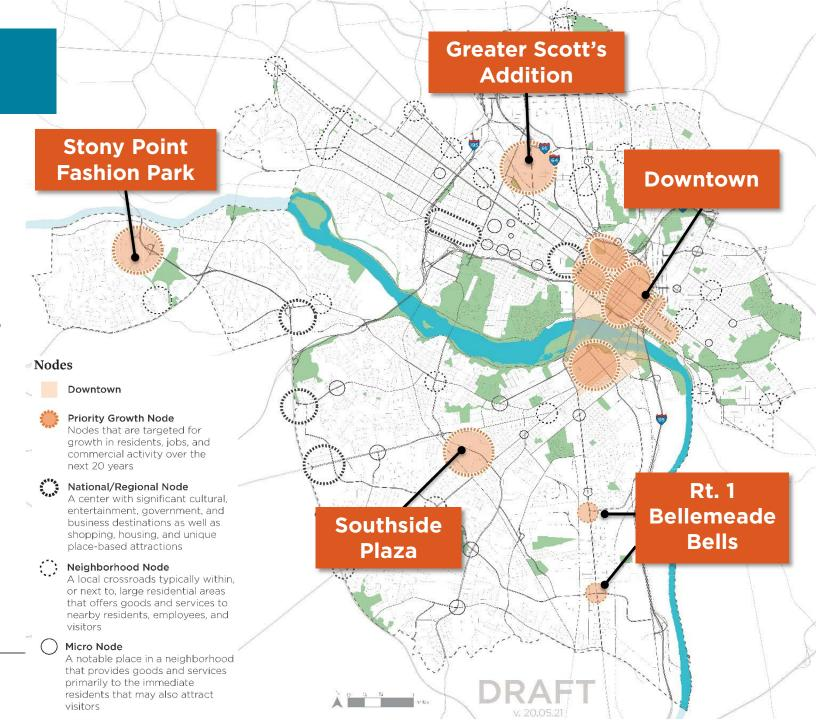
In 2037, Richmond is a welcoming, inclusive, diverse, innovative, and equitable city of thriving neighborhoods; ensuring a high quality of life for all.

Nodes

Nodes are places where people and jobs are today and may be in the future. Nodes are the convergence of many uses and multiple modes of transportation.

Priority Growth Nodes

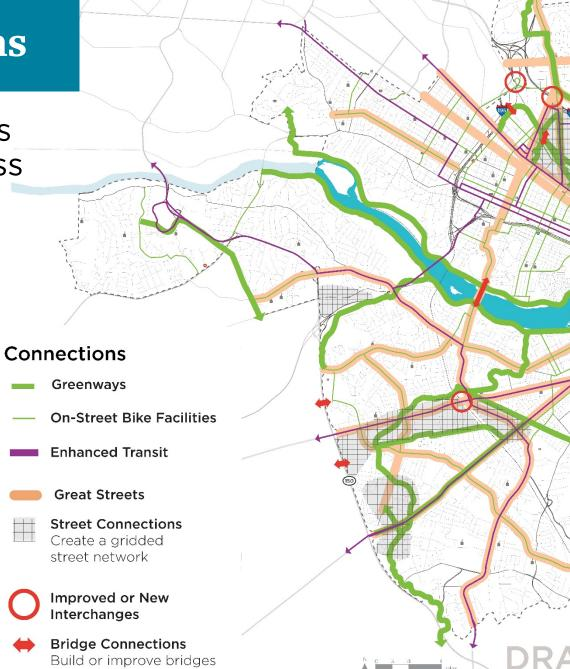
are places the city is targeting for the most growth over the next 20 years.



Future Connections

The Future Connections provide equitable access to and between Nodes.

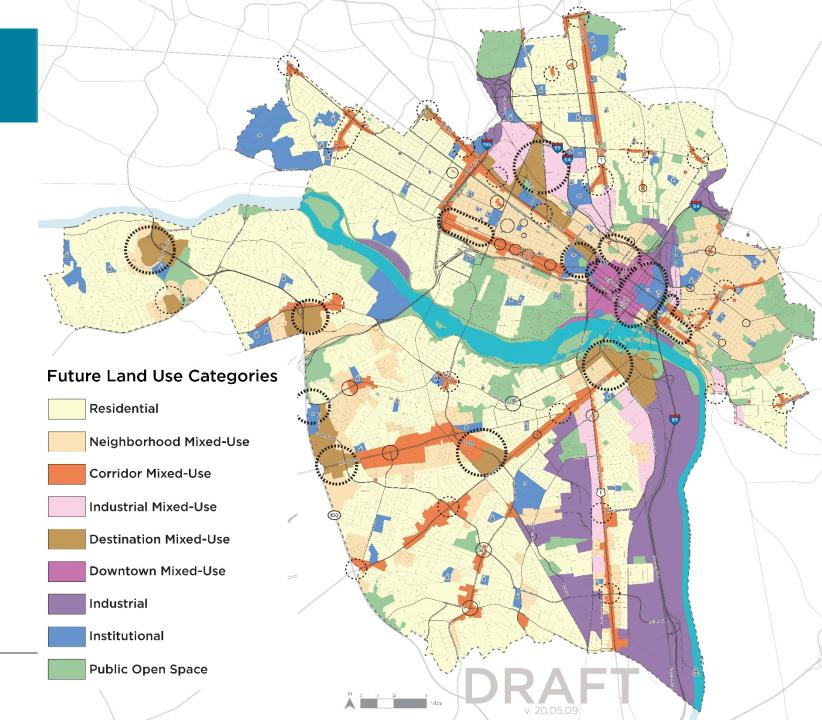
- Greenways
- On-street BikeFacilities
- Enhanced Transit
- Great Streets
- Bridges and StreetGrids





Future Land Use

Future land use designations are visionary and include language about how the area should look and feel in the future, but do not specify what an owner can or cannot legally do with their property.



Big Moves

Each of these intentionally seeks to **expand equity** and **increase the sustainability** of our city

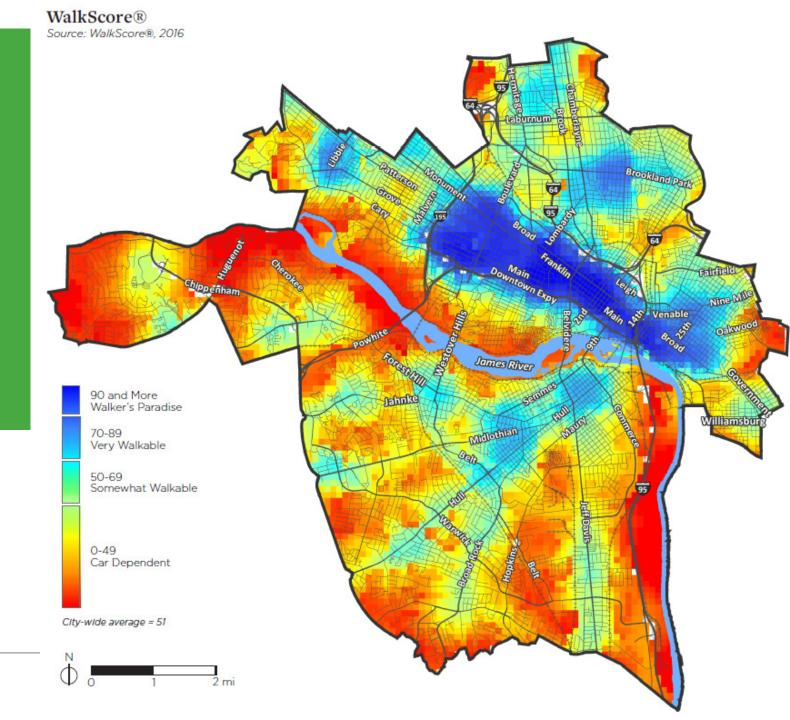
Each of these has several strategies in the plan that tie to the big move

If we can advance all of these big moves in the next 5 years, we will be heading in a good direction for the next 15 years



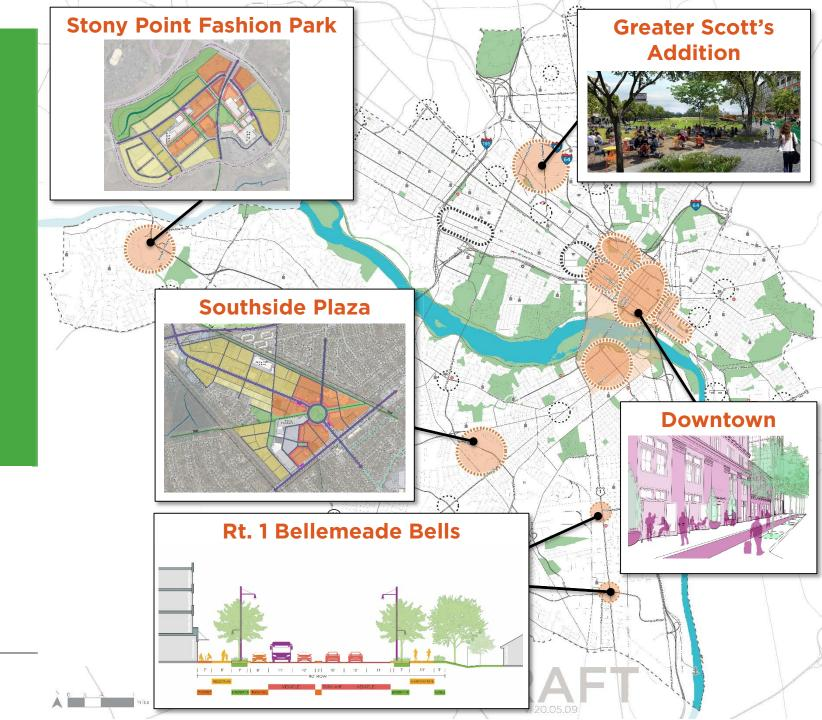
Re-Write the Zoning Ordinance

Direct growth to appropriate areas while maintaining and creating new authentic neighborhoods adjacent to enhanced transit



Re-image Priority Growth Areas

Reimagine Rt. 1, Southside Plaza, Stony Point Fashion Park, Greater Scott's Addition, and Downtown into highquality places



Expand Housing Opportunities

Encourage the development of housing options throughout the city to expand the geography of opportunity by deconcentrating poverty













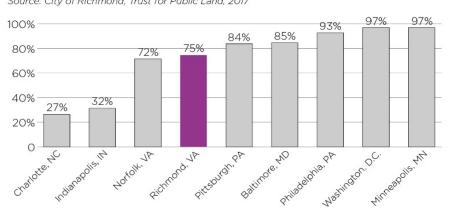




Provide Greenways & Parks for All

100% of Richmonders within a 10-minute walk of a park









Reconnect the City

Cap highways to reknit neighborhoods destroyed by interstates, build/improve bridges, introduce street grids and make the city easier to access by foot, bike and transit



Realign City Facilities

Improve city buildings to provide better services in efficient, shared-use, accessible facilities











5 Topic Vision Statements

High-Quality Places



Richmond is a well-designed city of communities interconnected by a network of open space, public facilities, and activity centers providing services to residents, businesses, and visitors.

Equitable Transportation



Richmond prioritizes
the movement of
people over the
movement of
vehicles through a
safe, reliable,
equitable, and
sustainable
transportation
network.

Diverse Economy



Richmond is home to a variety of businesses and industries that offer opportunities for quality employment and capital investments.

Inclusive Housing



Richmond is a city where all people can access quality housing.

Thriving Environment



Richmond is a sustainable and resilient city with healthy air, clean water, and a flourishing ecosystem.

17 Goals, each with objectives and strategies

High-Quality Places

- 1: Nodes
- 2: City Facilities
- **3:** Historic Preservation
- 4: Urban Design
- **5:** Planning Engagement

Equitable Transportation



- **6:** Land Use & Transportation
- 7: Vision Zero
- **8:** Non-Car Network
- **9:** Streets and Bridges

10: New Technology

Diverse Economy



- 11: Jobs & Businesses
- 12: Tourism
- **13:** Anchor Institutions

Inclusive Housing



14: Housing Opportunities Everywhere

Thriving Environment



- 15: Clean Air
- 16: Clean Water
- 17: Resilient &
- Healthy
- Communities



Community Consultation #3 | June 1 – 29 (revised dates)

Register at www.richmond300.com/draft

Objectives:

- Share the draft Richmond 300 document
- Embolden the community to identify portions of the plan that help advance efforts they are undertaking in their community, business, non-profit, etc.
- Collect edits on the draft plan

Summits will be recorded and posted on www.richmond300.com

City Planning Commission

	Monday	Tuesday	Wednesday	Thursday	Friday
June	1 Draft online 1:30pm: CPC 5pm: Org. Dev.	2	3	4 10am: UDC	5
	8	9 6pm: Inclusive Housing Summit	10 4pm: AC 6pm: Thriving Environment Summit	11 6pm: Greater Scott's Addition Summit	12
	15 1:30pm: CPC 6pm: Downtown Summit - focus on Coliseum	16 6pm: Route-1 / Bellemeade / Bells Summit	17 6pm: Southside Plaza Summit	18 6pm: Stony Point Fashion Park Summit	19
	22	23 3:30pm: CAR 6pm: Diverse Economy Summit	24 6pm: Equitable Transportation Summit	25 4pm: PAC 6pm: High-quality Places Summit	26
	29 Comment Period Ends		Stakeholder Meetings: Planning staff Is s comments received during CC#2 and ho		



Next Steps

☐ Draft Plan available now:

www.Richmond300.com/draft

- Attend virtual meetings in the month of June
 - Topic Summits
 - Priority Growth Node Summits

Contact Us

Follow us on Facebook and Instagram.

Join our email list at www.richmond300.com

Contact us directly:

Mark A. Olinger, Director mark.olinger@richmondgov.com 646-6305

Maritza Pechin, AECOM Project Manager maritza.pechin@richmondgov.com 646-6348

William Palmquist, Deputy Project Manager william.palmquist@richmondgov.com 646-6307

Marianne Pitts, Deputy Project Manager marianne.pitts@richmondgov.com 646-5207