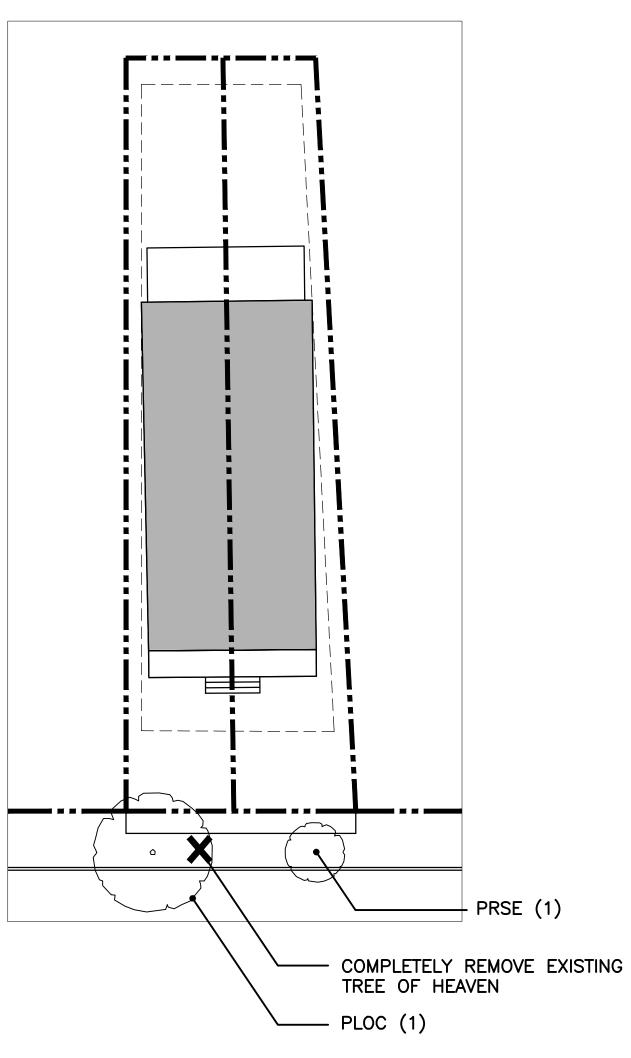
1320 - 1322 N. 31ST NEW CONSTRUCTION

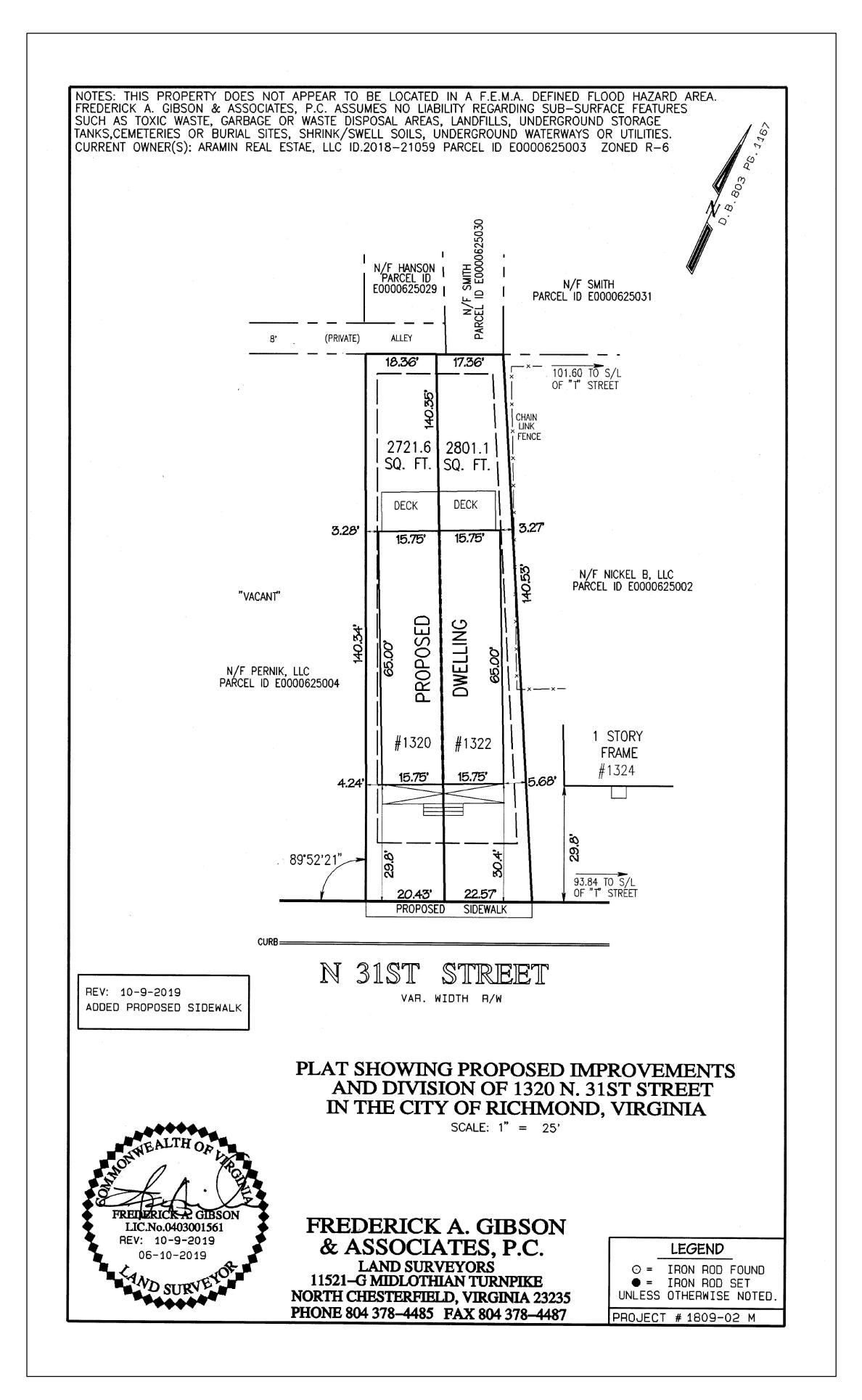


PLANTING SCHEDULE

SYMBOL	QUANTITY	BOTANICAL NAME	COMMON NAME	SIZE
PRSE	1	Prunus serotina	Black Cherry	2" Caliper
PLOC	1	Platanus occidentalis	American Sycamore	2" Caliper

- 1. THE PLANTING HOLE SHALL BE THREE TIMES AS WIDE AS THE ROOT BALL. THE TREE ROOT BALL SHALL REST ON EXISTING SOIL.
- 2. ONE QUARTER OF THE TREE ROOT BALL SURFACE SHALL BE POSITIONED ABOVE FINISHED GRADE
- 3. PRIOR TO MULCHING, LIGHTLY TAMP SOIL AROUND THE ROOT BALL IN 6" LIFTS TO BRACE TREE. DO NOT OVER COMPACT. WHEN THE PLANTING HOLE HAS BEEN BACKFILLED, POUR WATER AROUND THE ROOT BALL TO SETTLE THE SOIL.

SITE PLAN AND LANDSCAPE DETAILS



SURVEY

BUILDING INFORMATION

PARCEL ID: E0000625003

RICHMOND ZONING DISTRICT: R-6

USE GROUP: R-5

CONSTRUCTION TYPE: V-B

BUILDING AREA:

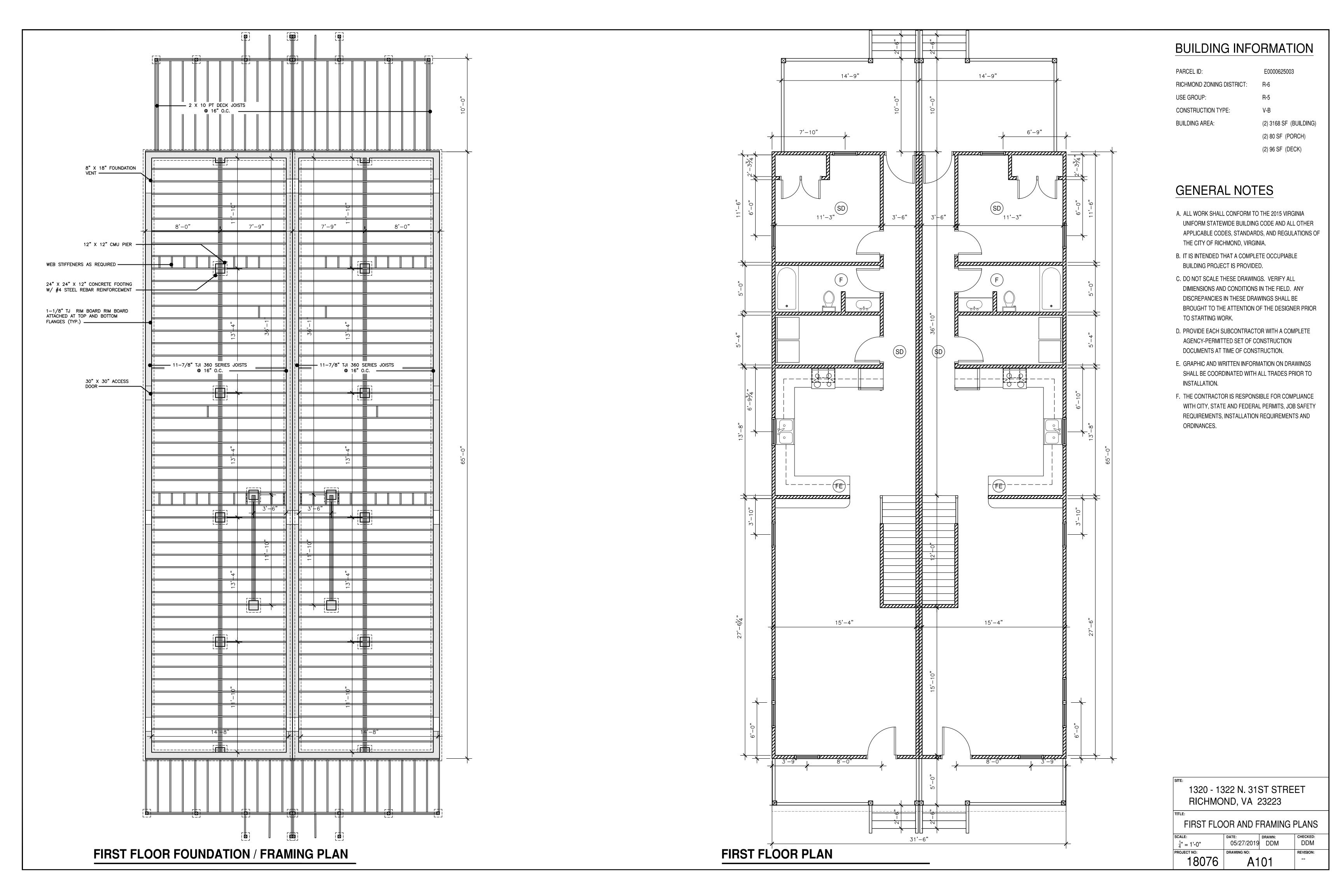
(2) 80 SF (PORCH) (2) 96 SF (DECK)


(2) 3168 SF (BUILDING)

GENERAL NOTES

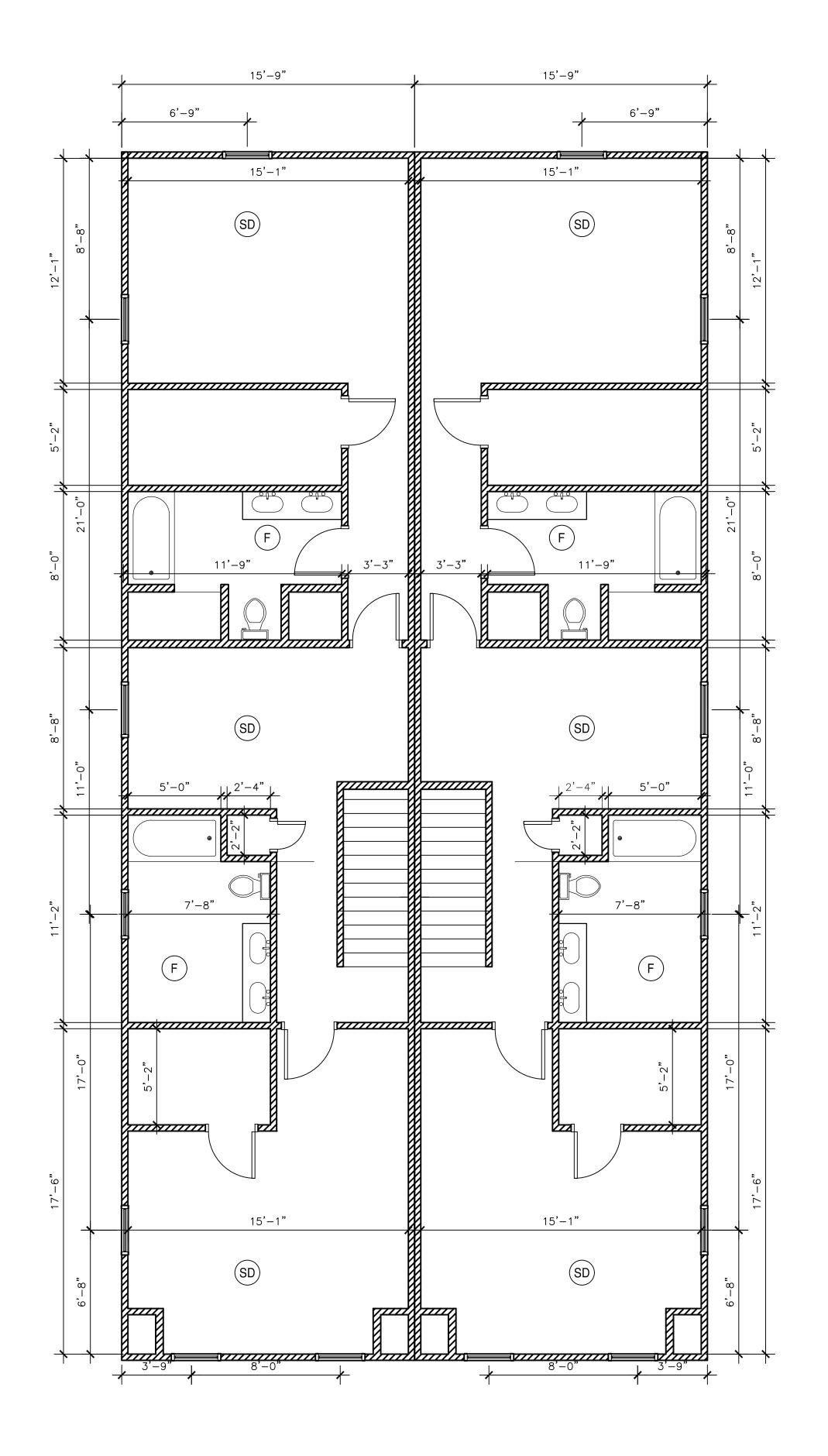
- A. ALL WORK SHALL CONFORM TO THE 2015 VIRGINIA
 UNIFORM STATEWIDE BUILDING CODE AND ALL OTHER
 APPLICABLE CODES, STANDARDS, AND REGULATIONS OF
 THE CITY OF RICHMOND, VIRGINIA.
- B. IT IS INTENDED THAT A COMPLETE OCCUPIABLE BUILDING PROJECT IS PROVIDED.
- C. DO NOT SCALE THESE DRAWINGS. VERIFY ALL
 DIMIENSIONS AND CONDITIONS IN THE FIELD. ANY
 DISCREPANCIES IN THESE DRAWINGS SHALL BE
 BROUGHT TO THE ATTENTION OF THE DESIGNER PRIOR
 TO STARTING WORK.
- D. PROVIDE EACH SUBCONTRACTOR WITH A COMPLETE AGENCY-PERMITTED SET OF CONSTRUCTION DOCUMENTS AT TIME OF CONSTRUCTION.
- E. GRAPHIC AND WRITTEN INFORMATION ON DRAWINGS SHALL BE COORDINATED WITH ALL TRADES PRIOR TO INSTALLATION.
- F. THE CONTRACTOR IS RESPONSIBLE FOR COMPLIANCE WITH CITY, STATE AND FEDERAL PERMITS, JOB SAFETY REQUIREMENTS, INSTALLATION REQUIREMENTS AND ORDINANCES.

1320 - 1322 N. 31ST STREET RICHMOND, VA 23223





SECOND FLOOR FRAMING PLAN



BUILDING INFORMATION

PARCEL ID: E0000625003 RICHMOND ZONING DISTRICT: **USE GROUP:** R-5 CONSTRUCTION TYPE: V-B

(2) 3168 SF (BUILDING) **BUILDING AREA:**

> (2) 80 SF (PORCH) (2) 96 SF (DECK)

GENERAL NOTES

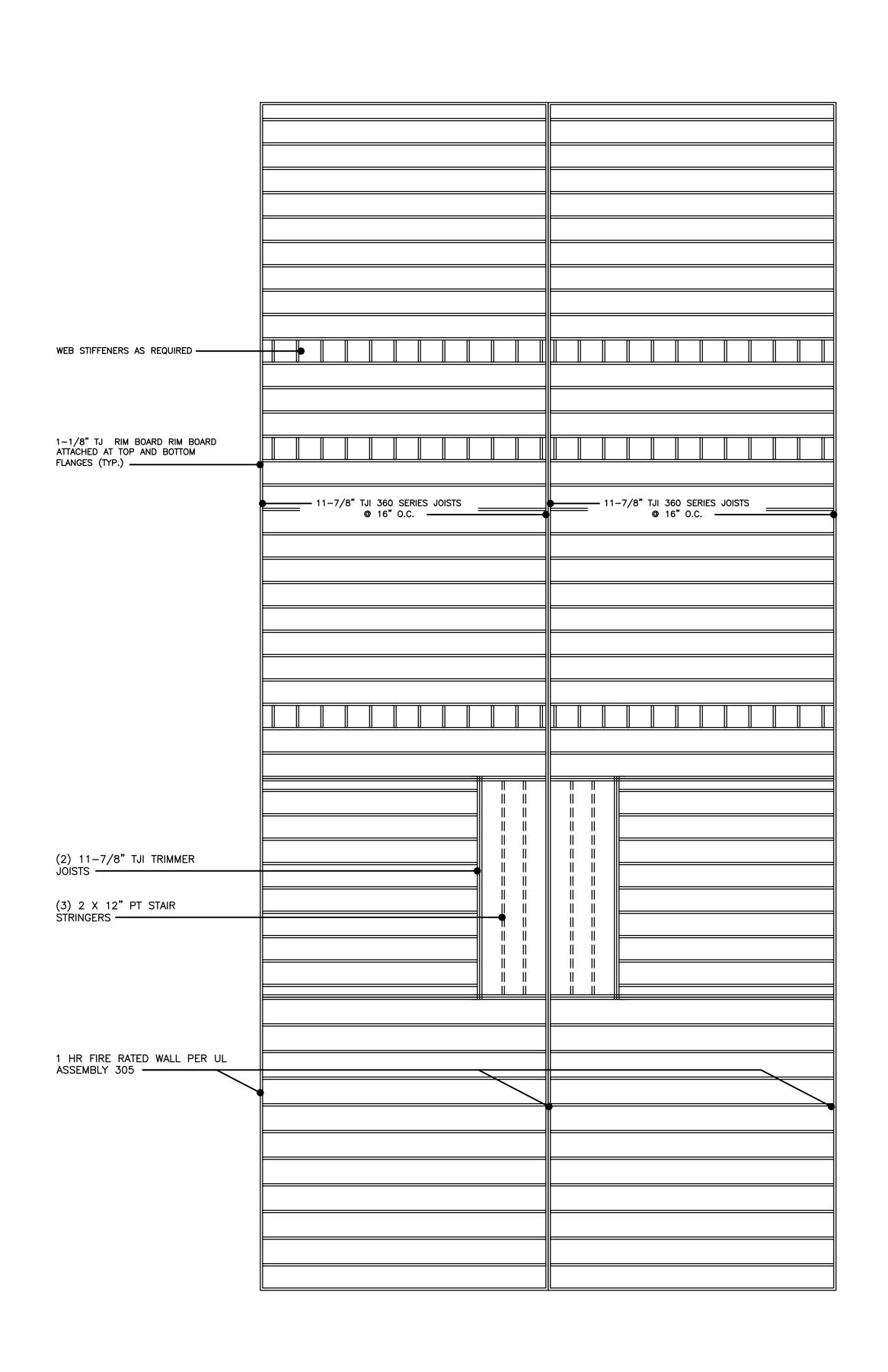
- A. ALL WORK SHALL CONFORM TO THE 2015 VIRGINIA UNIFORM STATEWIDE BUILDING CODE AND ALL OTHER APPLICABLE CODES, STANDARDS, AND REGULATIONS OF THE CITY OF RICHMOND, VIRGINIA.
- B. IT IS INTENDED THAT A COMPLETE OCCUPIABLE BUILDING PROJECT IS PROVIDED.
- C. DO NOT SCALE THESE DRAWINGS. VERIFY ALL DIMIENSIONS AND CONDITIONS IN THE FIELD. ANY DISCREPANCIES IN THESE DRAWINGS SHALL BE BROUGHT TO THE ATTENTION OF THE DESIGNER PRIOR TO STARTING WORK.
- D. PROVIDE EACH SUBCONTRACTOR WITH A COMPLETE AGENCY-PERMITTED SET OF CONSTRUCTION DOCUMENTS AT TIME OF CONSTRUCTION.
- E. GRAPHIC AND WRITTEN INFORMATION ON DRAWINGS SHALL BE COORDINATED WITH ALL TRADES PRIOR TO INSTALLATION.
- F. THE CONTRACTOR IS RESPONSIBLE FOR COMPLIANCE WITH CITY, STATE AND FEDERAL PERMITS, JOB SAFETY REQUIREMENTS, INSTALLATION REQUIREMENTS AND ORDINANCES.

1320 - 1322 N. 31ST STREET RICHMOND, VA 23223

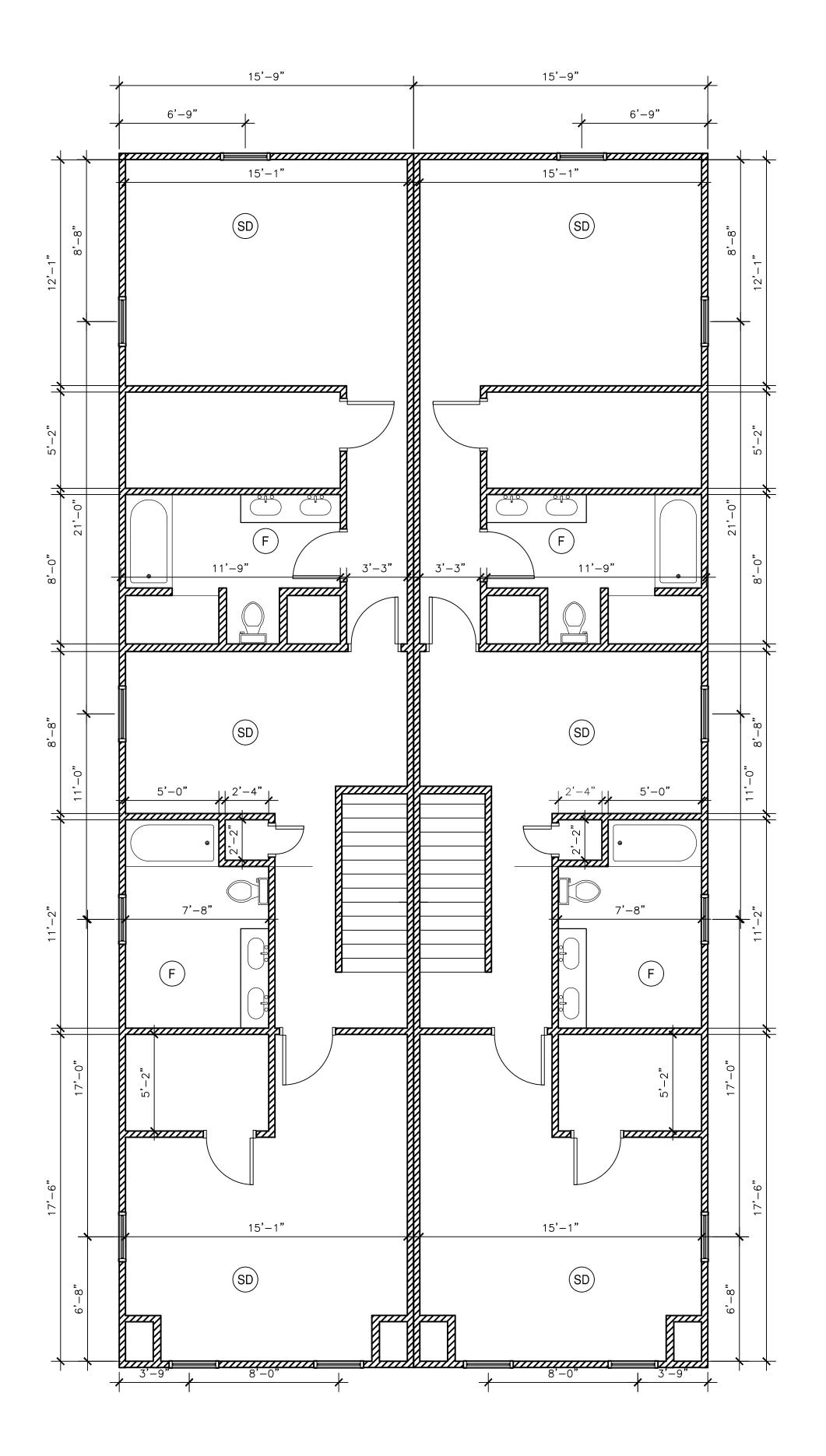
SECOND FLOOR AND FRAMING PLANS

DATE: DRAWN: 05/27/2019 DDM $\frac{1}{4}$ " = 1'-0" 18076 A102

SECOND FLOOR PLAN



THIRD FLOOR FRAMING PLAN



BUILDING INFORMATION

PARCEL ID: E0000625003

RICHMOND ZONING DISTRICT: R-6

USE GROUP: R-5

CONSTRUCTION TYPE: V-B

BUILDING AREA: (2) 3168 SF (BUILDING)

(2) 80 SF (PORCH) (2) 96 SF (DECK)

GENERAL NOTES

- A. ALL WORK SHALL CONFORM TO THE 2015 VIRGINIA
 UNIFORM STATEWIDE BUILDING CODE AND ALL OTHER
 APPLICABLE CODES, STANDARDS, AND REGULATIONS OF
 THE CITY OF RICHMOND, VIRGINIA.
- B. IT IS INTENDED THAT A COMPLETE OCCUPIABLE BUILDING PROJECT IS PROVIDED.
- C. DO NOT SCALE THESE DRAWINGS. VERIFY ALL
 DIMIENSIONS AND CONDITIONS IN THE FIELD. ANY
 DISCREPANCIES IN THESE DRAWINGS SHALL BE
 BROUGHT TO THE ATTENTION OF THE DESIGNER PRIOR
 TO STARTING WORK.
- D. PROVIDE EACH SUBCONTRACTOR WITH A COMPLETE AGENCY-PERMITTED SET OF CONSTRUCTION DOCUMENTS AT TIME OF CONSTRUCTION.
- E. GRAPHIC AND WRITTEN INFORMATION ON DRAWINGS SHALL BE COORDINATED WITH ALL TRADES PRIOR TO INSTALLATION.
- F. THE CONTRACTOR IS RESPONSIBLE FOR COMPLIANCE WITH CITY, STATE AND FEDERAL PERMITS, JOB SAFETY REQUIREMENTS, INSTALLATION REQUIREMENTS AND ORDINANCES.

1320 - 1322 N. 31ST STREET RICHMOND, VA 23223

THIRD FLOOR AND FRAMING PLANS

SCALE:

1/4" = 1'-0"

DATE:

05/27/2019

DDM

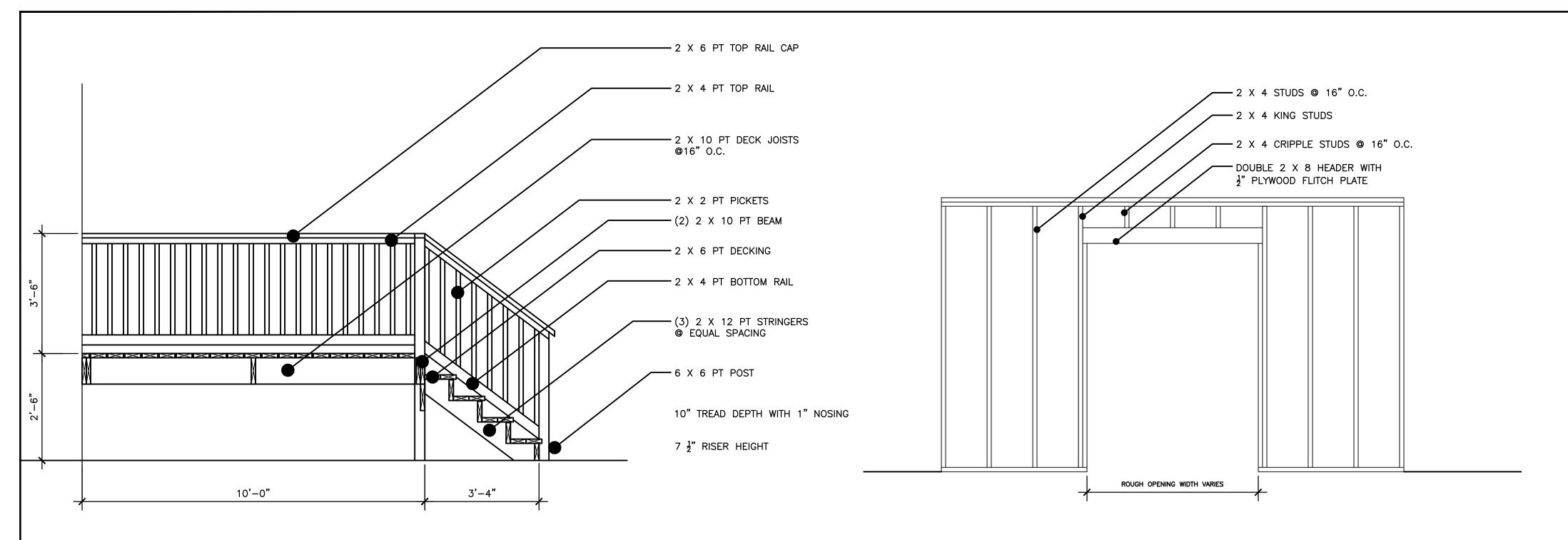
CHECKED:
DDM

A103

18076

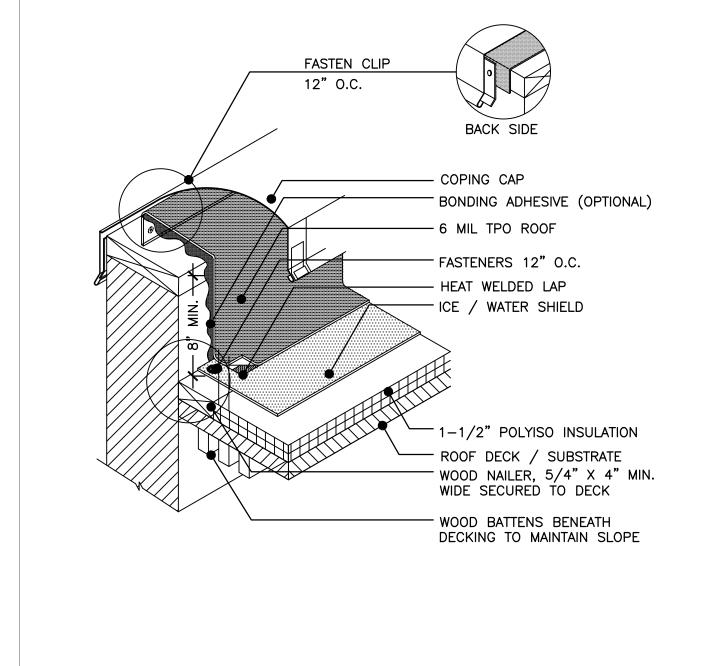
THIRD FLOOR PLAN





TYPICAL OPENING FRAMING

SCALE: 1/2" = 1'-0"



TYPICAL FLAT ROOF WITH COPING DETAIL

SCALE: 1" = 1'-0"

BUILDING INFORMATION

PARCEL ID: E0000625003

RICHMOND ZONING DISTRICT: R-6

USE GROUP: R-5

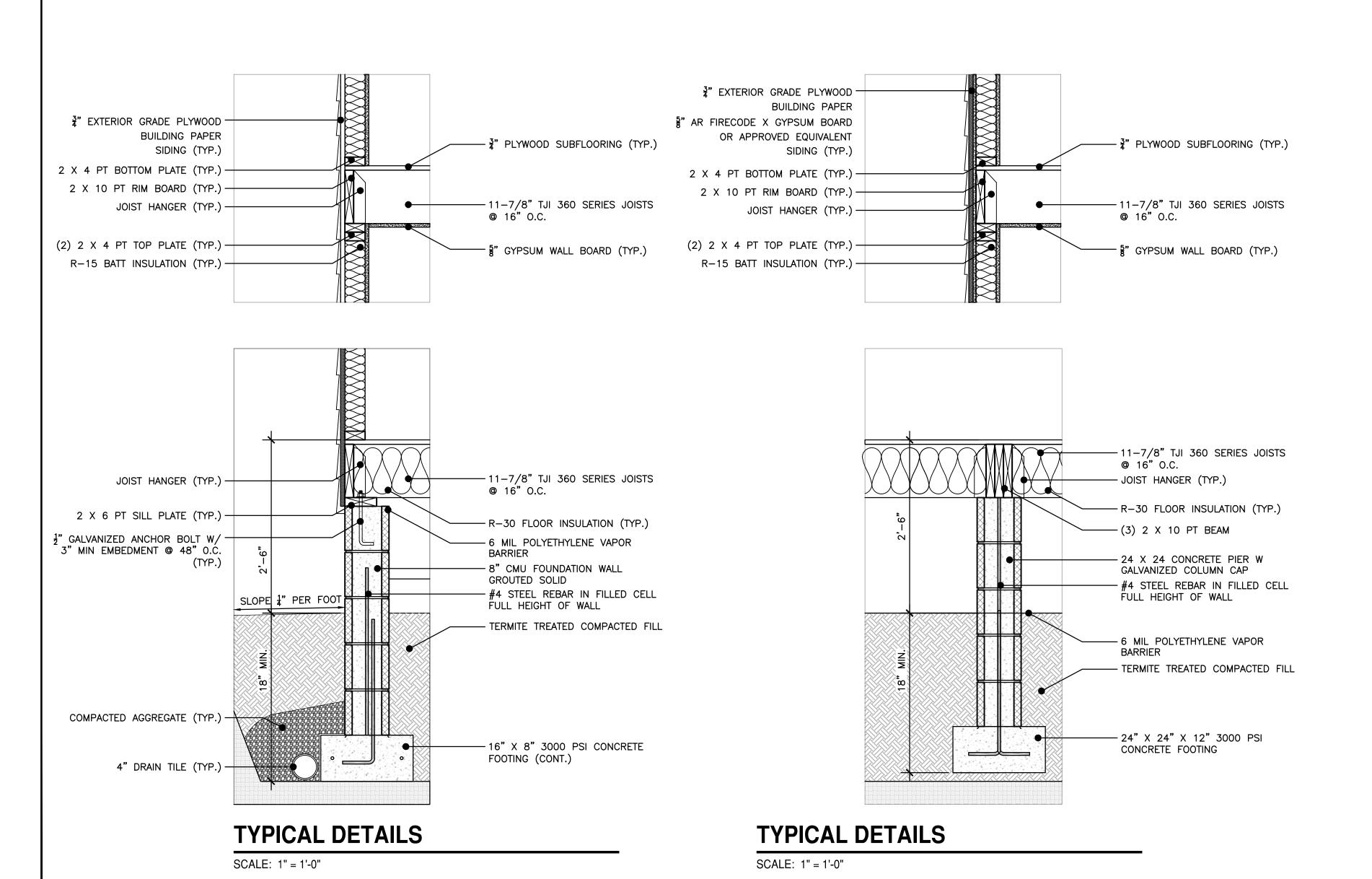
CONSTRUCTION TYPE: V-B

BUILDING AREA: (2) 3168 SF (BUILDING)

(2) 80 SF (PORCH) (2) 96 SF (DECK)

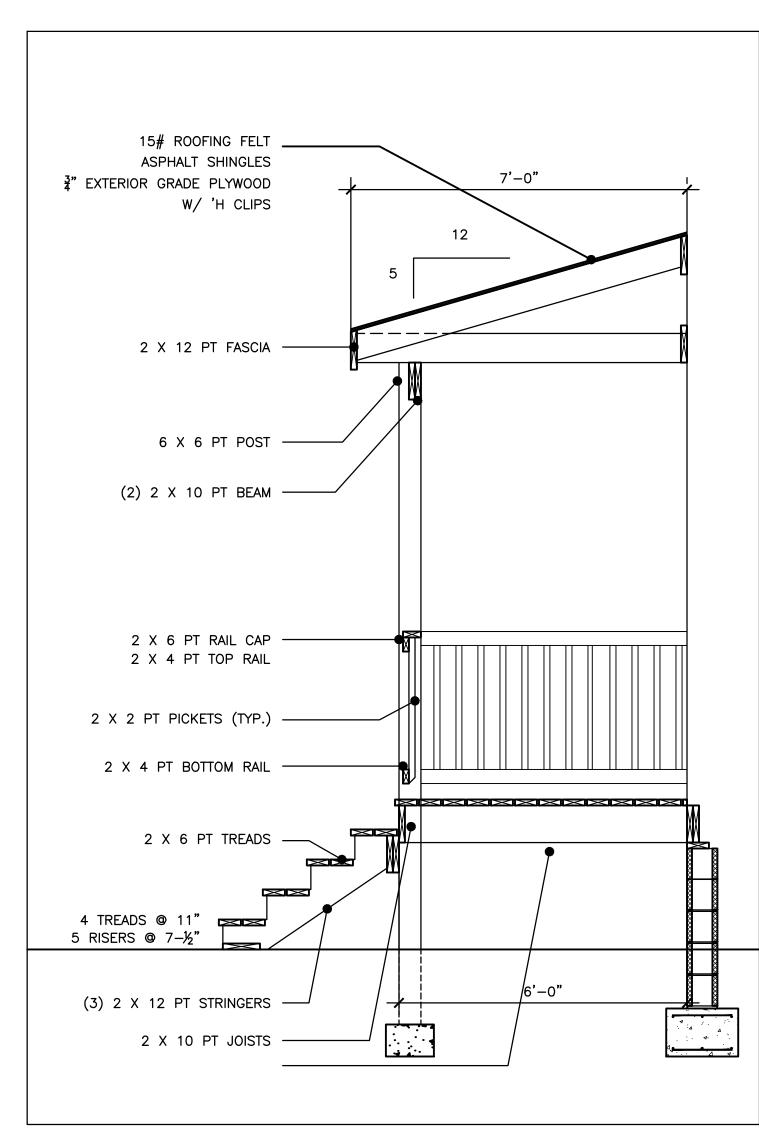
GENERAL NOTES

- A. ALL WORK SHALL CONFORM TO THE 2015 VIRGINIA
 UNIFORM STATEWIDE BUILDING CODE AND ALL OTHER
 APPLICABLE CODES, STANDARDS, AND REGULATIONS OF
 THE CITY OF RICHMOND, VIRGINIA.
- B. IT IS INTENDED THAT A COMPLETE OCCUPIABLE BUILDING PROJECT IS PROVIDED.
- C. DO NOT SCALE THESE DRAWINGS. VERIFY ALL
 DIMIENSIONS AND CONDITIONS IN THE FIELD. ANY
 DISCREPANCIES IN THESE DRAWINGS SHALL BE
 BROUGHT TO THE ATTENTION OF THE DESIGNER PRIOR
 TO STARTING WORK.
- D. ALL PROPOSED SUBSTITUTIONS SHALL BE APPROVED BY THE CONSTRUCTION MANAGER IN WRITING, PRIOR TO INSTALLATION.
- E. PROVIDE EACH SUBCONTRACTOR WITH A COMPLETE AGENCY-PERMITTED SET OF CONSTRUCTION DOCUMENTS AT TIME OF CONSTRUCTION.
- F. GRAPHIC AND WRITTEN INFORMATION ON DRAWINGS SHALL BE COORDINATED WITH ALL TRADES PRIOR TO INSTALLATION.



DECK FRAMING DETAIL

SCALE: 1/2" = 1'-0"



PORCH FRAMING DETAIL

SCALE: 1" = 1'-0"

1320 - 1322 N. 31ST STREET RICHMOND, VA 23223

SECTIONS AND DETAILS

SCALE: $\frac{1}{4}" = 1' - 0"$ DATE: 05/27/2019DATE: DDM DDM

PROJECT NO: DRAWING NO: REVISION AND DETAILS

A 301