

COMMISSION OF ARCHITECTURAL REVIEW

APPLICATION FOR CERTIFICATE OF APPROPRIATE MERSINE

RGINIE			
PROPERTY (loca Address 330 Historic district	9 Monument	AVE.	Date/time rec # OCT 2 5 2019 Rec'd by: Application #: Hearing date: ///26/19
	1		a nearing date.
APPLICANT INF			
Name DA	NE CHO		Phone 804-240-4676
Company			Email cands 2005@gmail.com
Mailing Address RICH VA.	P.O.BOX 7386 23221	5	Applicant Type: ✓ Owner ☐ Agent ☐ Lessee ☐ Architect ☐ Contractor ☐ Other (please specify):
OWNER INFOR	MATION (if different from	above)	
Name		· ·	Company
Mailing Address		(5)	Phone
			Email
PROJECT INFO	RMATION	****	
Review Type:	☐ Conceptual Review	☐ Final Reviev	N
Project Type:	☐ Alteration	☐ Demolition	□ New Construction (Conceptual Review Required)
Project Description	on: (attach additional sheets i	if needed)	,
Relocate	e a doct aw	ndow on r	fear elevetion.

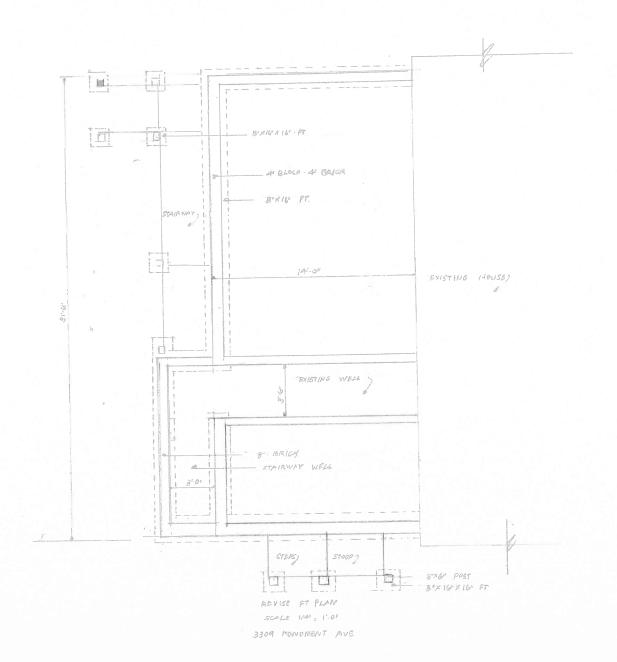
ACKNOWLEDGEMENT OF RESPONSIBILITY

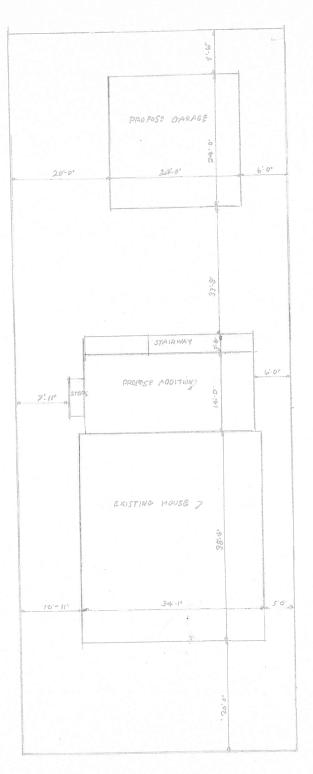
Compliance: If granted, you agree to comply with all conditions of the COA. Revisions to approved work require staff review and may require a new application and CAR approval. Failure to comply with the COA may result in project delays or legal action. The COA is valid for one (1) year and may be extended for an additional year, upon written request.

Requirements: A complete application includes all applicable information requested on checklists to provide a complete and accurate description of existing and proposed conditions. Applicants proposing major new construction, including additions, should meet with Staff to review the application and requirements prior to submitting an application. Owner contact information and signature is required. Late or incomplete applications will not be considered.

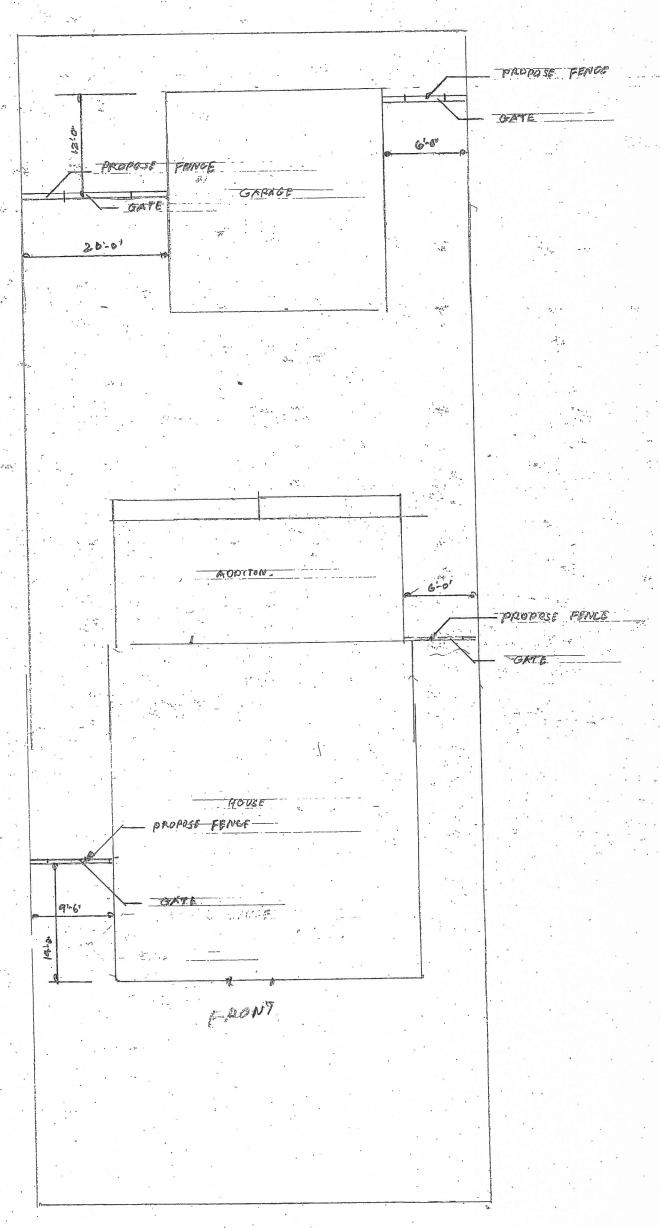
Zoning Requirements: Prior to Commission review, it is the responsibility of the applicant to determine if zoning approval is required and application materials should be prepared in compliance with zoning.

Signature of Owner	The	cho	Date 10-21-19





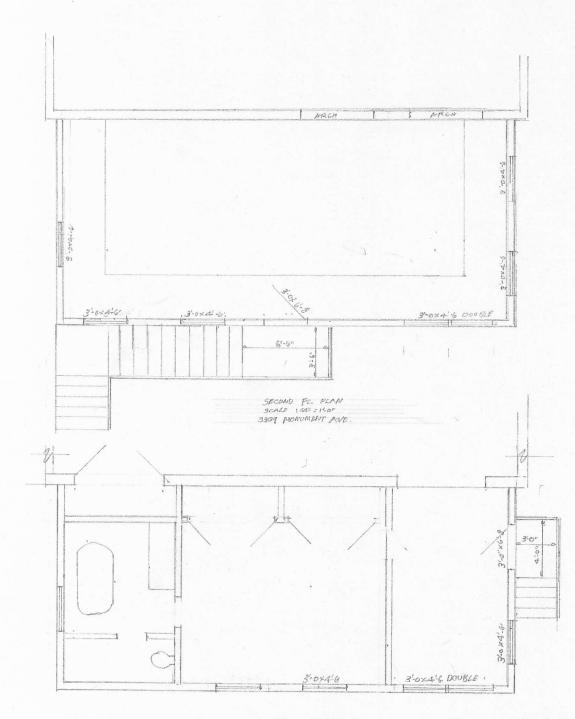
PLOT PLAN 3/32 = 11.011 MONUMONT AVE.




3309 MONUMENT AVE



REAR ELEV. SUALE I/AH: 17g, 2309 MONUMENT AVE



FIRST PL PLAN
SCALE WAS I'VOU
3309 MONUMENT AVE



BIGHT SIDE ELEV SCALE IA" = 1'0" 3309 MODOMENT AVE

