INTRODUCED: July 22, 2019

## AN ORDINANCE No. 2019-200

To authorize the special use of the property known as 1117 North 31<sup>st</sup> Street for the purpose of the expansion of an existing single-family attached dwelling, upon certain terms and conditions.

Patron – Mayor Stoney (By Request)

Approved as to form and legality by the City Attorney

PUBLIC HEARING: SEP 9 2019 AT 6 P.M.

WHEREAS, the owner of the property known as 1117 North 31<sup>st</sup> Street, which is situated in a R-6 Single-Family Attached Residential District, desires to use such property for the purpose of the expansion of an existing single-family attached dwelling, which use, among other things, is not currently allowed by section 30-412.5(2)(b), concerning setback requirements for side yards, of the Code of the City of Richmond (2015), as amended, and;

WHEREAS, in accordance with section 17.11 of the Charter of the City of Richmond (2019), as amended, it has been made to appear that, if granted subject to the terms and conditions set forth in this ordinance, the special use granted by this ordinance will not be detrimental to the safety, health, morals and general welfare of the community involved, will not tend to create

| AYES:    | 9          | NOES:     | 0 | ABSTAIN:  |  |
|----------|------------|-----------|---|-----------|--|
|          |            | _         |   |           |  |
| ADOPTED: | SEP 9 2019 | REJECTED: |   | STRICKEN: |  |

congestion in streets, roads, alleys and other public ways and places in the area involved, will not create hazards from fire, panic or other dangers, will not tend to overcrowding of land and cause an undue concentration of population, will not adversely affect or interfere with public or private schools, parks, playgrounds, water supplies, sewage disposal, transportation or other public requirements, conveniences and improvements, and will not interfere with adequate light and air; and

WHEREAS, (i) the City Planning Commission has conducted a public hearing to investigate the circumstances and conditions upon which the Council is empowered to authorize such use, (ii) the City Planning Commission has reported to the Council the results of such public hearing and investigation and its recommendations with respect thereto, and (iii) the Council has conducted a public hearing on this ordinance at which the person in interest and all other persons have had an opportunity to be heard;

## NOW, THEREFORE,

## THE CITY OF RICHMOND HEREBY ORDAINS:

§ 1. **Finding.** Pursuant to section 30-1050.1 of the Code of the City of Richmond (2015), as amended, the Council hereby finds that the special use set forth in and subject to the terms and conditions of this ordinance will not (i) be detrimental to the safety, health, morals and general welfare of the community involved, (ii) tend to create congestion in streets, roads, alleys and other public ways and places in the area involved, (iii) create hazards from fire, panic or other dangers, (iv) tend to overcrowding of land and cause an undue concentration of population, (v) adversely affect or interfere with public or private schools, parks, playgrounds, water supplies, sewage disposal, transportation or other public requirements, conveniences and improvements, or (vi) interfere with adequate light and air.

## § 2. Grant of Special Use Permit.

- (a) Subject to the terms and conditions set forth in this ordinance, the property known as 1117 North 31<sup>st</sup> Street and identified as Tax Parcel No. E000-0722/030 in the 2019 records of the City Assessor, being more particularly shown on a survey entitled "Plat Showing Improvements on 1117 N. 31<sup>st</sup> Street, City of Richmond, Virginia," prepared by Harvey L. Parks, Inc., and dated May 24, 2019, a copy of which is attached to and made a part of this ordinance, hereinafter referred to as "the Property," is hereby permitted for the purpose of the expansion of an existing single-family attached dwelling that encroaches into the side yard, hereafter referred to as "the Special Use," substantially as shown on the plans entitled "House Renovation, 1117 N3 31<sup>st</sup> Street, Richmond VA," prepared by Trinity HDC, dated February 4, 2019, and last revised April 22, 2019, hereinafter referred to as "the Plans," copies of which are attached to and made a part of this ordinance.
- (b) The adoption of this ordinance shall constitute the issuance of a special use permit for the Property. The special use permit shall inure to the benefit of the owner or owners of the fee simple title to the Property as of the date on which this ordinance is adopted and their successors in fee simple title, all of which are hereinafter referred to as "the Owner." The conditions contained in this ordinance shall be binding on the Owner.
- § 3. **Special Terms and Conditions.** This special use permit is conditioned on the following special terms and conditions:
- (a) The Special Use of the Property shall be as a single-family attached dwelling with an addition that encroaches into the side yard, substantially as shown on the Plans.
- (b) All mechanical equipment serving the Property shall be located or screened so as not to be visible from any public right-of-way.

- (c) The height of the Special Use shall not exceed the height shown on the Plans.
- (d) All building materials and elevations shall be substantially as shown on the Plans.
- (e) One on-site parking space shall be provided for the Special Use.
- § 4. **Supplemental Terms and Conditions.** This special use permit is conditioned on the following supplemental terms and conditions:
- (a) All required final grading and drainage plans, together with all easements made necessary by such plans, must be approved by the Director of Public Utilities prior to the issuance of the building permit.
- (b) Storm or surface water shall not be allowed to accumulate on the land. The Owner, at its sole cost and expense, shall provide and maintain at all times adequate facilities for the drainage of storm or surface water from the Property so as not to adversely affect or damage any other property or public streets and the use thereof.
- (c) Facilities for the collection of refuse shall be provided in accordance with the requirements of the Director of Public Works. Such facilities shall be located or screened so as not to be visible from adjacent properties and public streets.
- (d) Any encroachments existing, proposed on the Plans or contemplated in the future shall require separate authorization and shall be subject to the applicable provisions of the Code of the City of Richmond (2015), as amended, and all future amendments to such laws.
- (e) In all other respects, the use of the Property shall be in accordance with the applicable underlying zoning regulations.
- § 5. **General Terms and Conditions.** This special use permit is conditioned on the following general terms and conditions:

- (a) No permit implementing this special use permit shall be approved until satisfactory evidence has been presented to the Zoning Administrator that any delinquent real estate taxes applicable to the Property have been paid.
- (b) The Owner shall be bound by, shall observe and shall comply with all other laws, ordinances, rules and regulations applicable to the Property, except as otherwise expressly provided in this ordinance.
- (c) Words and phrases used in this ordinance shall be interpreted to have the meanings ascribed to them by section 30-1220 of the Code of the City of Richmond (2015), as amended, unless the context clearly indicates that a different meaning is intended.
- (d) Notwithstanding any other provision of law, this special use permit is being approved due, in part, to the mitigating effects of each and every condition attached hereto; consequently, if any portion of this ordinance is determined to be invalid for any reason by a final, non-appealable order of any Virginia or federal court of competent jurisdiction, the invalidity shall cause the entire ordinance to be void and of no further effect from the effective date of such order.
- (e) The privileges granted by this ordinance may be revoked pursuant to the provisions of sections 30-1050.7 through 30-1050.11 of the Code of the City of Richmond (2015), as amended, and all future amendments to such laws. Failure to comply with the terms and conditions of this ordinance shall constitute a violation of section 30-1080 of the Code of the City of Richmond (2015), as amended, and all future amendments to such law, or any other applicable laws or regulations.
- (f) When the privileges granted by this ordinance terminate and the special use permit granted hereby becomes null and void, whether as a result of the Owner relinquishing this special use permit in a writing addressed to the Director of Planning and Development Review or

otherwise, use of the Property shall be governed thereafter by the zoning regulations prescribed for the district in which the Property is then situated.

- § 6. **Implementation.** The Commissioner of Buildings is authorized to issue a building permit substantially in accordance with the Plans for the Special Use subject to the terms and conditions set forth in this ordinance. An application for the building permit shall be made within 730 calendar days following the date on which this ordinance becomes effective. If either the application for the building permit is not made within the time period stated in the previous sentence or the building permit terminates under any provision of the Virginia Statewide Building Code, this ordinance and the special use permit granted hereby shall terminate and become null and void.
  - § 7. **Effective Date.** This ordinance shall be in force and effect upon adoption.

A TRUE COPY:

TESTE:

City Clerk

## City of Richmond

900 East Broad Street 2nd Floor of City Hall Richmond, VA 23219 www.richmondgov.com

## Item Request

File Number: PRE.2019.307

O & R REQUEST

4-8936 JUN 2**'6** 2019

Office of the Chief Administrative Officer

O & R Request

June 25, 2019

EDITION: 1

RECEIVED

TO:

DATE:

The Honorable Members of City Council

JUL 15 2019

THROUGH: The Honorable Levar M. Stoney, Mayor (Patron: Mayor, by Request

(This in no way reflects a recommendation on behalf of the Mayo

QF THE CITY ATTORNEY

THROUGH: Selena Cuffee-Glenn, Chief Administrative Officer

THROUGH: Sharon L. Ebert, Deputy Chief Administrative Officer for Economic Development and Planning

FROM:

Mark A. Olinger, Director, Department of Planning and Development Review

RE:

To authorize the special use of the property known as 1117 North 31st Street for the purpose

of a single-family attached dwelling, upon certain terms and conditions.

ORD. OR RES. No.

PURPOSE: To authorize the special use of the property known as 1117 North 31st Street for the purpose of a single-family attached dwelling, upon certain terms and conditions.

REASON: The applicant has proposed to rehabilitate and expand the existing structure, for use as a single-family attached dwelling unit. The special use will enable an encroachment into the required 3' side yard setback.

RECOMMENDATION: In accordance with the requirements of the City Charter and the Zoning Ordinance, the City Planning Commission will review this request and make a recommendation to City Council. This item will be scheduled for consideration by the Commission at its September 3, 2019, meeting. A letter outlining the Commission's recommendation will be forwarded to City Council following that meeting.

BACKGROUND: The subject property consists of a 2,376 SF (.055 acre) parcel of land containing a two-story structure. It is located in the Church Hill North Neighborhood within the City's East Planning District on N. 31st Street, between Q and R Streets. This property is being rehabilitated in tandem with the attached property located at 1119 N. 31st Street and a Special Use request has also been made for this property.

The City of Richmond's Master Plan designates the subject property for Single-Family (Medium Density) uses. Primary uses in this category are "single-family detached dwellings at densities between 8 and 20 units per acre." The density of the property would remain at 18 units per acre.

All properties surrounding the subject property are located within the same R-6 Single-Family Attached Residential zoning district. A mix of single-family detached residential, single-family attached residential, and vacant land uses predominate the vicinity of the subject property.

FISCAL IMPACT / COST: The Department of Planning and Development Review does not anticipate any impact to the City's budget for this or future fiscal years.

FISCAL IMPLICATIONS: Staff time for processing the request; preparation of draft ordinance; and publishing, mailing and posting of public notices.

BUDGET AMENDMENT NECESSARY: No.

REVENUE TO CITY: \$300 application fee.

**DESIRED EFFECTIVE DATE:** Upon Adoption

**REQUESTED INTRODUCTION DATE:** July 22, 2019

CITY COUNCIL PUBLIC HEARING DATE: September 9, 2019

REQUESTED AGENDA: Consent

RECOMMENDED COUNCIL COMMITTEE: None

CONSIDERATION BY OTHER GOVERNMENTAL ENTITIES: City Planning Commission

September 3, 2019

AFFECTED AGENCIES: Office of Chief Administration Officer

Law Department (for review of draft ordinance)

City Assessor (for preparation of mailing labels for public notice)

**RELATIONSHIP TO EXISTING ORD. OR RES.:** None

**REQUIRED CHANGES TO WORK PROGRAM(S):** None

ATTACHMENTS: Application Form, Applicant's Report, Plans, Survey, Draft Ordinance, Map

STAFF: David Watson, Senior Planner, Land Use Administration 804-646-1036

# House Renovation

1117 N3 31st Street Richmond, VA

| 7 HOMES   | POS 4-0-3727 ANEWS MARKON, CRIMANER   | NOSNHOT   |
|-----------|---|-----------|
| TNIN      | POS de SELECT AND PROPERTY AND | BRENT     |
| DESIGNER: |   | ENGINEER: |

BUILDER: Espinosa Development, LLC

| CHIEF COINS | JAMOCHON INCHESION VA | 10c detaun 45 | Paul, Dies J. Lin, Magesta Late Control of Arty velic bray, Diese (LCD):<br>LCD21- JOHN 14-C, Marches (LCD): | CONTROL OF CONTROL CONTROL CONTROL OF CONTRO |
|-------------|-----------------------|---------------|--|--|
| ır          |                       |               |  | ,  |

A Tryphage (and the control of the c

# ALL THE TREATH AND PRESIDENCES, LATERS AND ESTEEDS AND VALUE OF SEPTEMBER OF SEPTEMBER OF STATES. CONTRACTORS GENERAL NOTES

ng neme beng it door to accessore to the least and every extent access and transferences. Mangement is natery of assets sampled and least and come transference and the transferences. CONTRACTOR YOUL VERS'T ALT DOCUMENT AND SIR COUNTRIES BEFORE STARTING

Developmy weren and so fairly and and to the PALP or SINDS CRITICAL STATE OF STREET STATE OF CENTRACTOR SHALL CALL IN THE PERSON OF PARTICION SHALL IN COLUMN SHALL CALL IN ALL GARDS BY THE PERSON OF THE PERS

And a state of the second of t

he gengenea, fragations of view it sous industrial received the such religious for Lordhaulte of the such december of the following religious for the Lordhaulte Industrial such and the selection attack to a common seal filter following the such this such selection is the filter following the

ALL PLY THE WASTERS OF THE WASTERS O SHARMED TO BE AND THE CONTRACT OF THE CONTRACT Company of the Press Press, 187 544.
 Company of the Press Press, 187 544.

over Elivated Defeated - monthers, in over the file at 10 to 000 file at 10 to 00 to ALL HENDE AND THE PETERS OF THE HENDE GARRETTES OFTON 12' CD. TO PETERS OF THE PETERS OF THE PETERS FRANCIS NOTES

THE SAME WITH PROPERTY OF THE CHARGE WELFARED THE WITHD ASSUMPLY SAME SAME WITH THE PASSUMENT OF THE PROPERTY OF THE PASSUMENT OF THE PASSUMEN all the male of the second of the second of the second sec

Manage 30 % + 1 A CE INCACED AT 4-0" GC HAMMAN

allenster by the property of the "ability and here and the breath of extension and the second of the strength efender finansmungsmithigt (mehomans Pitter). 10 militalijas (omehomans Pitter). 10 militalijas (omehomans).

and the second s ALLENDS HALLS SHALL TO LONGING TO THE SINGS WHICH GARDS SHALL SEALS SHALL SHAL

MOTTER I SPECIFICATIONS CONTINUES

A control of the properties of high we shown have, by a som may also an high sectional expire certains (1940) certains (1944) in the certains school of Possess of

Littor sections when the control of the control of

ATTENDED STATEMENT OF THE TOTAL OF THE THORNESS STATEMENT STATEMENT OF THE THORNESS STATEMENT TO THE STATEMENT OF THE STATEME

Equation (a) programmy transmission for investigation of the programmy consistent of t

or the detected is considerable to the control per attribute to the control and the control of t

At STREETERS SPALL DE A HERMAN OF July P : MATTELLA

AND SAMEDIES IS SET

COMMERCIAL & RESIDENTIAL BU

PLOCH SYS

the motion has send in location in that a 0° sending Lassoff Paug Mitheles We Thasball Formood by the Hoese, figure and Soffich shall. nimedials, are becaused nother the distance from one are resulted to present the salacit of principle of their second contracts and the salacity of the salaci

HANDRAIL PROFILES

THE YEAR OF THE BANKETING, CAR' MAIN DE DETHERM SK' AND METNER REALASTED PRICH THE INCHMENTS THE TREAL

DING DESIGN

| Discontinue (1904 | Disc

The transmission gap between the face of the inclusion total class of the house board board board.

The transmission to the tr

3 SECTION AT PORCH & STOOP CONFICTION TO HOUSE

## STRUCTURAL HOTES

| Christ Christ   | - Arrange Co                         |
|---|--------------------------------------|
| The Spirit  | ove fore                             |
| Tive of Oct   | 40 LtmAndT                           |
| DEAD FLORE IN LA  | James 10                             |
| Live Ricke Peched   | 20 ((9)497)                          |
| DEAD SOUTH RACH CONST   | ( Carrier of Carrier of              |
| ATIL FLOTE STORAGE  | 20 Litterior1                        |
| INE DECE  | 1404/00109                           |
| DE TO SERVE TOWNS TO A SERVENCE OF SMALL PER SERVEY TO SERVEY TO SERVEY THE THE | the Sylver Libert LOUI grasse as and |

£ 5


ALL METROCOLO CONCRETE SMALL DE SOCIO POS PER SOCIO PER SENSO PER

# PLUMBING NOTES

# EXIERIOR MOTES

All 1874 to refer als, and, and the second of the second o

000



| CASTS ATTACATOR TO RESPONDE SETS TO SE | STS CONSTITUTION OF THE PROPERTY OF THE PROPER | 501 | STATE OF THE PROPERTY OF THE P |
|--|--|-----|--|

| Apply Clark of the Control of the Co | CHON AT DECK 1 2 F months concern room |
|--|--|
| 1.4-1  | HOH A                                  |
|  | 100                                    |

XEX

| INI  | SNIM   | ARG<br>WIN                            | Maff I | Ξ. | ¥ |                                    |
|--|--|---------------------------------------|--------|----|---|------------------------------------|
| A PASS CONTINUES OF THE PASS O | 141<br>141<br>141<br>141<br>141<br>141<br>141<br>141<br>141<br>141 | I I I I I I I I I I I I I I I I I I I | T.     |    |   | THE PROPERTY OF THE PERSON AND THE |

SCIED Blocker PRID MINE

| - The below of   | Over Stone                         |
|--|------------------------------------|
| TAME PLOTES  | T401/m4010+                        |
| GAO FLORE IN LA  | 1 drawatio                         |
| Live Ricker Peached  | 20 ((95/49))                       |
| DEAD SOCI RACH CORE!   | Lament Or                          |
| ATIK FLOTE STORAGE   | 20189697                           |
| INE DECE   | 1400,000,000                       |
| the second state of the second | men have been lived I have an area |

|  |                     |                    |           | A MODELLA   |
|--|---------------------|--------------------|-----------|---|
|  | Transmit On         | 20 LENVIORT        | 140494104 | HAN VERLEINE ETT. J. SAMEL INV.   |
| The same of the sa | DEAD SOUP RACH CORE | ATIK PLOTE STORAGE | INE DECA  | ALI STORE GADA, LOURING R.Z. LININ, RANTRON, NEALEND, T'L'I GOORT, NAVY A NOTHLEN<br>EL MÉRICATO STORMANDON MOU ELTRING PORTE ERREPONDO STRETAGO (IT LEAD PAR PORTE<br>TORRE ELTRING VENEROS. |

4) SECTION AT PORCH & STOOP CONFICTION TO HOUSE WARE SHELLING

2 and 977 88.00, TOP AND SOUT 2 asp 977 C.AP

COST ATTACKED TO LEDWIN TO.

SECK ATTACKED TO HOLK

LEDWIN TO -

of the gradient interests from waters and facilities of table, and table, skiells onto in' at any special content of table and ALL ENTRODE BALLD HILL DE 100D ON THE PHOLIT SHOT OF ROCK ALL ENTRODES MAKEN AND PROPERTY AND PROPERTY AND THOMSE AND PROPERTY AND THOMSE AND T

enderby, expander on the form of the error so it in the Louis sed to like the sol for the Louis sed to the L

CLIENT APPROVAL

1117 N3 Mar Street Richmond, VA

House Renovation

шш 31111

(5) SECTION AT DECK

2. ALMERY IS SETTING TO ALL LAND WANTED THE OFFI THE OFFI THE COLD ALL LEAST THE OFFI THE OFFI THE OFFI THE COLD ALL LEAST THE OFFI THE OF

PERMITTED OF THE PROPERTY AND THE PROPERTY AND PPE 2 HALDERA, PROTAL HARACHARA, HO DA A PERDETIF DECATOR THAN DEAL PROTOCOL A DEAL SANDAM HALE WELLE OF BOTH HOUSE OF THE PROFALL, THE PROCES PELICIES SHALLS.

1 TO RELEGI SCHRÄCKER FERR MEK RIVI MITGERFORM FOR THE REPORT IN NAZIO. THE PRESENT OF THE PRESE

A PLANSMAN SHALL BY A NAME OF HIS THEIR LEGISLICIES OF SECTION OF


a) of the long attached the 12 cm to NP verbel, NP exclusional many a may awaited might be severe yells, exclusional decologists for the former limited of the attached with a former or near Activities.

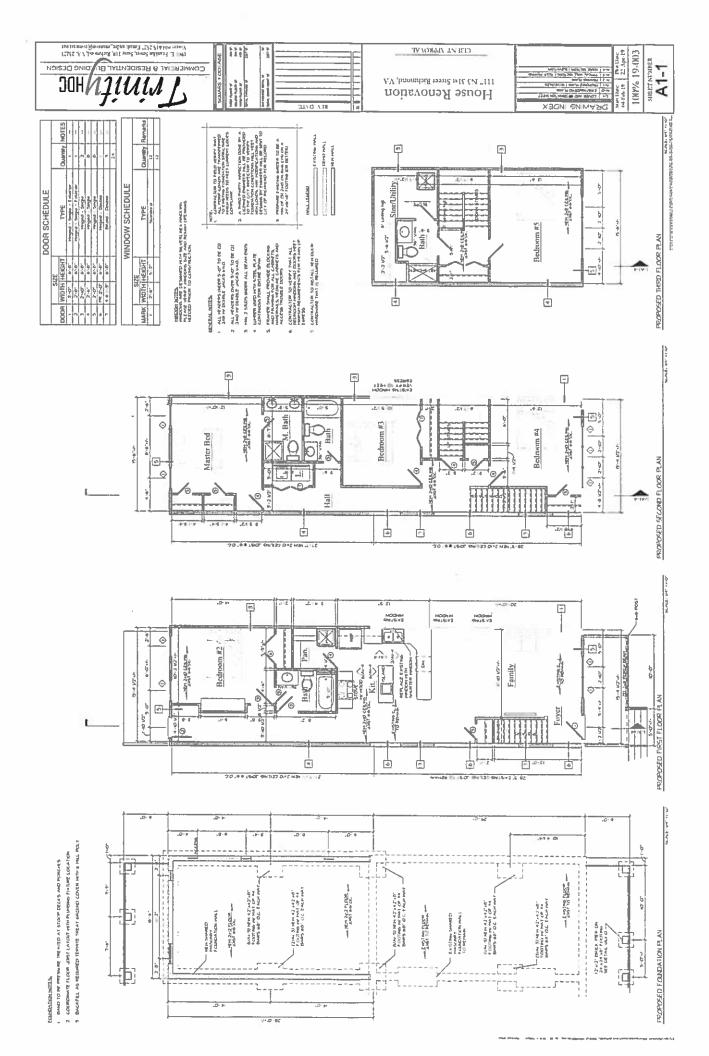
hooping their dict, the and to the solety, committing higher sometimes and some admines to die position to the apparency


2. TO WIT ANTALE HE LITTING BOARD TO OR THROUGH SPILLA WHERE IS DON'T CAROLINE. IT SO SHOWN TO SET IN STAND TO SET IN SET IN STAND TO SET IN S

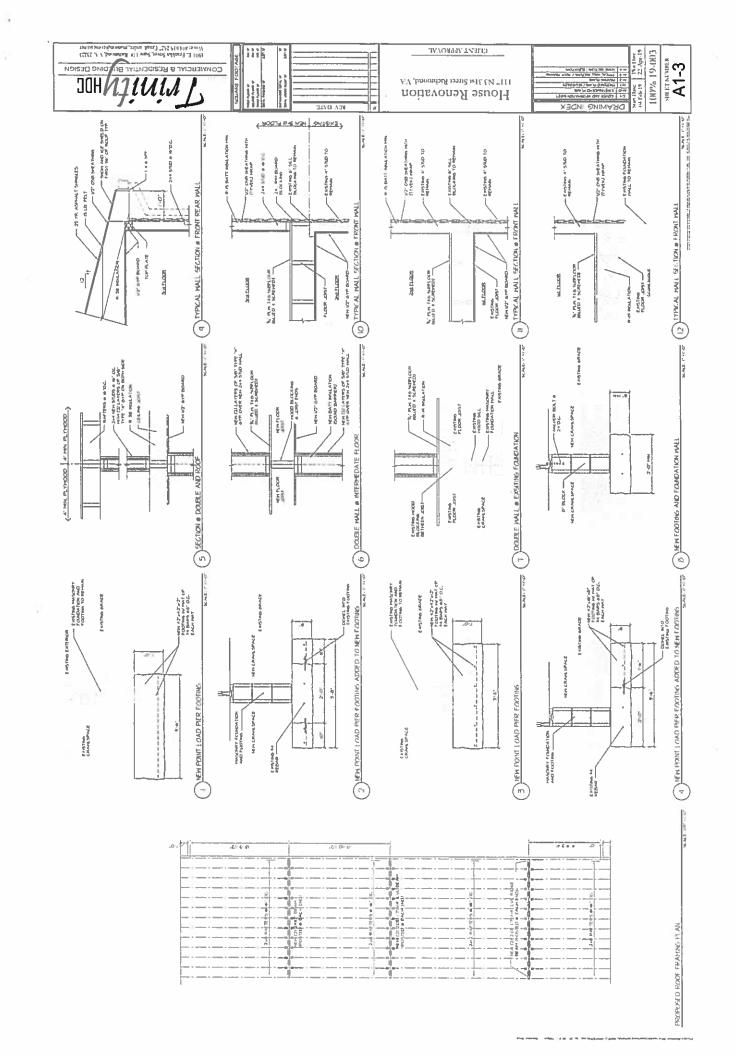
2) DECK POST BRACEING 12" MASONRY PIER

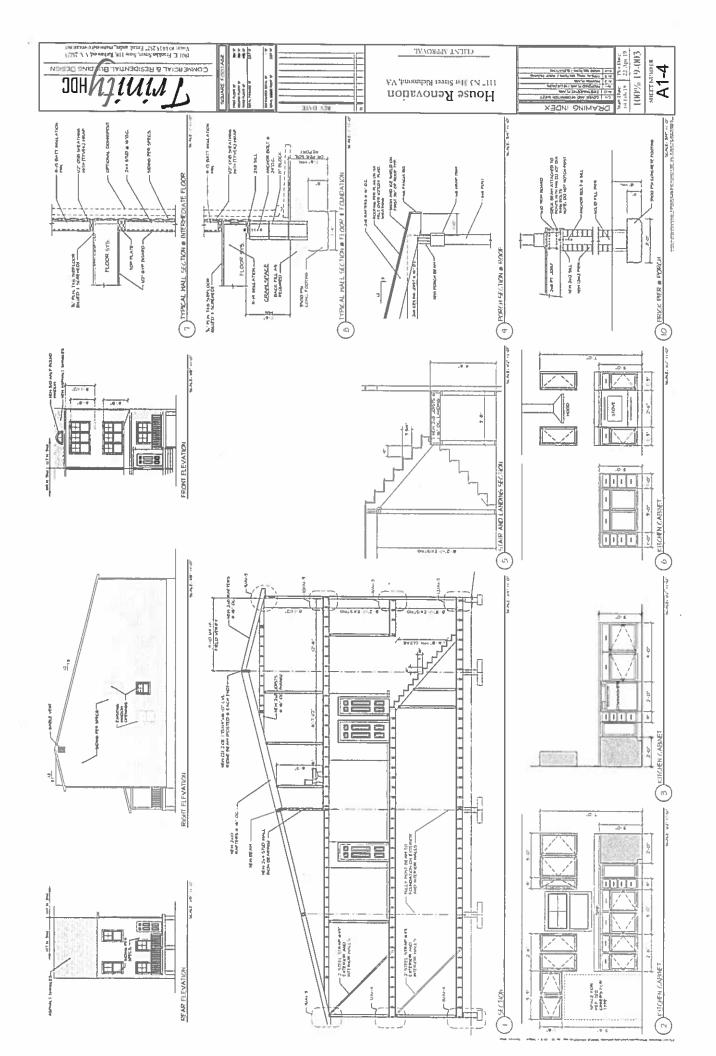
Hos 19-003 C-1



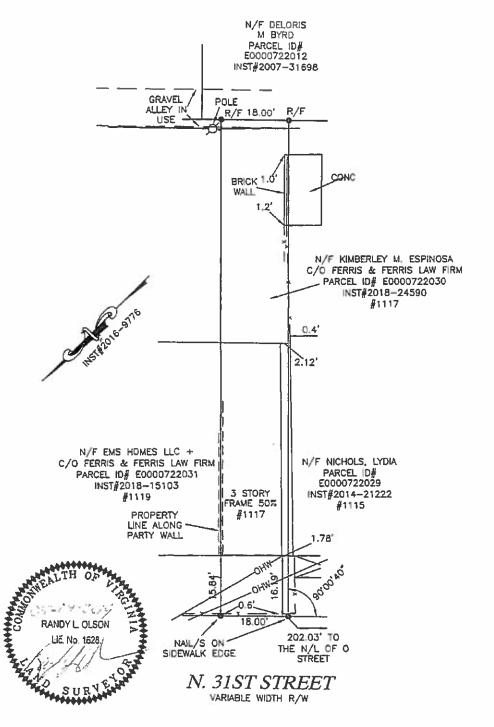








1. THIS IS TO CERTIFY THAT ON MAY 24, 2019, I MADE AN ACCURATE FIELD SURVEY OF THE PREMISES SHOWN HEREON AND THAT THERE ARE NO EASEMENTS OR ENCROACHMENTS VISIBLE ON THE GROUND OTHER THAN THOSE SHOWN HEREON.
2. THIS PROPERTY IS IN H.U.D. DEFINED FLOOD HAZARD AREA. ZONE: "X", AS SHOWN ON FIRM COMMUNITY PANEL #5101290042D, EFFECTIVE DATE APRIL 2, 2009.
3. THIS SURVEY IS SUBJECT TO ANY EASEMENTS OF RECORD AND OTHER PERTINENT FACTS WHICH A TITLE SEARCH MIGHT DISCLOSE.

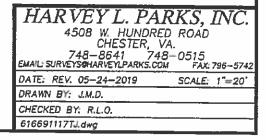


PUR .: KIMBERLEY MCMINN ESPINOSA

PLAT SHOWING IMPROVEMENTS ON

1117 N. 31ST STREET

CITY OF RICHMOND, VIRGINIA



Application for SPECIAL USE PERMIT
Department of Planning and Development Review Land Use Administration Division 900 E. Broad Street, Room 511 Richmond Virginia 23219 (804) 646-6304 http://www.chmondaoy.com/

DEOENTED

| Application is hereby submitted for: (check one)  special use permit, new   | RECFIVED   |
|---|--|
| special use permit, plan amendment  | MAY 3 1 2019   |
| ☐ special use permit, text only amendment   | מיטו איז למוז  |
| Project Name/Location   | LAND USE ADMINISTRATION  |
| Property Address: 1117 N 31st Richmond Va 23223   | Date_ 05/29/19   |
| Tax Map #: E0000722030 Fee: \$500.  | 60   |
| Total area of affected site in acres 0 600 5  | The state of the s |
| (See page 6 for fee schedule, please make check payable to the "Cit   | ty of Richmond")   |
| Zoning  |  |
| Current Zoning: R6  |  |
| Existing Use: R6  |  |
|   |  |
| Proposed Use  |  |
| (Please include a detailed description of the proposed use in the requisingle family home   | uired applicant's report)  |
| Existing Use: single family home  |  |
| Is this property subject to any previous land use cases?  Yes  No  If Yes, please list the Ordinance Number:                                |  |
|   |  |
|   |  |
| Applicant/Contact Person: Kimberley McMinn Espinosa or Eric 8 Company:  | Espinosa   |
| Mailing Address: 12170 Abington Hall Place unit 207   |  |
| City: Reston  | State: VA Zip Code: 20190  |
| Telephone: _(214 ) 435-6833 or 301 901 0314   | Fax: ( )   |
| Email: kim.espinosa898@yahoo.com  |  |
|   |  |
| Property Owner: Kimberley F McMinn  |  |
| If Business Entity, name and title of authorized signee:  | The state of the s |
| (The person or persons executing or attesting the execution of this A she has or have been duly authorized and empowered to so execute (    | oplication on behalf of the Company certifies that he or or attest.)   |
| Mailing Address:  |  |
| City:   | _  |
| Telephone: _()_   |  |
| Email   |  |
| Property Owner Signature:   | - 8-1  |
|   |  |
| The names, addresses, te ephone numbers and signatures of all owners sheets as needed. If a legal representative signs for a property owner | rs of the property are required. Please attach additiona   |
| photocopied signatures will not be accepted   | please attach an executed power of attorney Faxed o  |

NOTE: Please attach the required plans, checklist, and a check for the application fee (see Filing Procedures for special use permits)