INTRODUCED: June 24, 2019

### AN ORDINANCE No. 2019-176

To authorize the special use of the property known as 3151 Moody Avenue for the purpose of two two-family detached dwellings, upon certain terms and conditions.

Patron – Mayor Stoney (By Request)

Approved as to form and legality by the City Attorney

PUBLIC HEARING: JUL 22 2019 AT 6 P.M.

WHEREAS, the owner of the property known as 3151 Moody Avenue, which is situated in a R-5 Single-Family Residential District, desires to use such property for the purpose of two two-family detached dwellings, which use, among other things, is not currently allowed by section 30-410.1 of the Code of the City of Richmond (2015), as amended; and

WHEREAS, in accordance with section 17.11 of the Charter of the City of Richmond (2019), as amended, it has been made to appear that, if granted subject to the terms and conditions set forth in this ordinance, the special use granted by this ordinance will not be detrimental to the safety, health, morals and general welfare of the community involved, will not tend to create congestion in streets, roads, alleys and other public ways and places in the area involved, will not

AYES:	9	NOES:	0	ABSTAIN:	
ADOPTED:	JUL 22 2019	REJECTED:		STRICKEN:	

create hazards from fire, panic or other dangers, will not tend to overcrowding of land and cause an undue concentration of population, will not adversely affect or interfere with public or private schools, parks, playgrounds, water supplies, sewage disposal, transportation or other public requirements, conveniences and improvements, and will not interfere with adequate light and air; and

WHEREAS, (i) the City Planning Commission has conducted a public hearing to investigate the circumstances and conditions upon which the Council is empowered to authorize such use, (ii) the City Planning Commission has reported to the Council the results of such public hearing and investigation and its recommendations with respect thereto, and (iii) the Council has conducted a public hearing on this ordinance at which the person in interest and all other persons have had an opportunity to be heard;

NOW, THEREFORE,

#### THE CITY OF RICHMOND HEREBY ORDAINS:

§ 1. **Finding.** Pursuant to section 30-1050.1 of the Code of the City of Richmond (2015), as amended, the Council hereby finds that the special use set forth in and subject to the terms and conditions of this ordinance will not (i) be detrimental to the safety, health, morals and general welfare of the community involved, (ii) tend to create congestion in streets, roads, alleys and other public ways and places in the area involved, (iii) create hazards from fire, panic or other dangers, (iv) tend to overcrowding of land and cause an undue concentration of population, (v) adversely affect or interfere with public or private schools, parks, playgrounds, water supplies, sewage disposal, transportation or other public requirements, conveniences and improvements, or (vi) interfere with adequate light and air.

## § 2. Grant of Special Use Permit.

- (a) Subject to the terms and conditions set forth in this ordinance, the property known as 3151 Moody Avenue and identified as Tax Parcel No. S000-1726/001 in the 2019 records of the City Assessor, being more particularly described on a plat entitled "Preliminary Subdivision Plat, Moody Avenue Place, 3151 Moody Avenue, City of Richmond, VA," prepared by Nyfeler Associates, and dated March 27, 2019, a copy of which is attached to and made a part of this ordinance, hereinafter referred to as "the Property," is hereby permitted to be used for the purpose of two two-family detached dwellings, hereinafter referred to as "the Special Use," substantially as shown on the plat entitled "Preliminary Subdivision Plat, Moody Avenue Place, 3151 Moody Avenue, City of Richmond, VA," prepared by Nyfeler Associates, and dated March 27, 2019, and the plans entitled "Duplex Rendering for Parcel 1 at 3151 Moody Avenue," prepared by an unknown preparer, and undated, and on the plans untitled, by an unknown preparer, and undated, hereinafter collectively referred to as "the Plans," copies of which are attached to and made a part of this ordinance.
- (b) The adoption of this ordinance shall constitute the issuance of a special use permit for the Property. The special use permit shall inure to the benefit of the owner or owners of the fee simple title to the Property as of the date on which this ordinance is adopted and their successors in fee simple title, all of which are hereinafter referred to as "the Owner." The conditions contained in this ordinance shall be binding on the Owner.
- § 3. **Special Terms and Conditions.** This special use permit is conditioned on the following special terms and conditions:
- (a) The Special Use of the Property shall be as two two-family detached dwellings, substantially as shown on the Plans.

- (b) Four parking spaces shall be provided on the Property, substantially as shown on the Plans.
- (c) The height of the Special Use shall be substantially as shown on the Plans and shall not exceed an overall height of 33 feet.
  - (d) All building materials and elevations shall be substantially as shown on the Plans.
- (e) All mechanical equipment serving the Property shall be located or screened so as not to be visible from any public right-of-way.
- (f) Prior to the issuance of any certificate of occupancy for the Special Use, the establishment of two residential lots, substantially as shown on the Plans, shall be accomplished by obtaining subdivision approvals from the City and recording the appropriate plats among the land records of the Clerk of the Circuit Court of the City of Richmond.
- § 4. **Supplemental Terms and Conditions.** This special use permit is conditioned on the following supplemental terms and conditions:
- (a) All required final grading and drainage plans, together with all easements made necessary by such plans, must be approved by the Director of Public Utilities prior to the issuance of the building permit.
- (b) Storm or surface water shall not be allowed to accumulate on the land. The Owner, at its sole cost and expense, shall provide and maintain at all times adequate facilities for the drainage of storm or surface water from the Property so as not to adversely affect or damage any other property or public streets and the use thereof.
- (c) Facilities for the collection of refuse shall be provided in accordance with the requirements of the Director of Public Works. Such facilities shall be located or screened so as not to be visible from adjacent properties and public streets.

- (d) Any encroachments existing, proposed on the Plans or contemplated in the future shall require separate authorization and shall be subject to the applicable provisions of the Code of the City of Richmond (2015), as amended, and all future amendments to such laws.
- (e) In all other respects, the use of the Property shall be in accordance with the applicable underlying zoning regulations.
- § 5. **General Terms and Conditions.** This special use permit is conditioned on the following general terms and conditions:
- (a) No permit implementing this special use permit shall be approved until satisfactory evidence has been presented to the Zoning Administrator that any delinquent real estate taxes applicable to the Property have been paid.
- (b) The Owner shall be bound by, shall observe and shall comply with all other laws, ordinances, rules and regulations applicable to the Property, except as otherwise expressly provided in this ordinance.
- (c) Words and phrases used in this ordinance shall be interpreted to have the meanings ascribed to them by section 30-1220 of the Code of the City of Richmond (2015), as amended, unless the context clearly indicates that a different meaning is intended.
- (d) Notwithstanding any other provision of law, this special use permit is being approved due, in part, to the mitigating effects of each and every condition attached hereto; consequently, if any portion of this ordinance is determined to be invalid for any reason by a final, non-appealable order of any Virginia or federal court of competent jurisdiction, the invalidity shall cause the entire ordinance to be void and of no further effect from the effective date of such order.
- (e) The privileges granted by this ordinance may be revoked pursuant to the provisions of sections 30-1050.7 through 30-1050.11 of the Code of the City of Richmond (2015), as

amended, and all future amendments to such laws. Failure to comply with the terms and conditions of this ordinance shall constitute a violation of section 30-1080 of the Code of the City of Richmond (2015), as amended, and all future amendments to such law, or any other applicable laws or regulations.

- (f) When the privileges granted by this ordinance terminate and the special use permit granted hereby becomes null and void, whether as a result of the Owner relinquishing this special use permit in a writing addressed to the Director of Planning and Development Review or otherwise, use of the Property shall be governed thereafter by the zoning regulations prescribed for the district in which the Property is then situated.
- § 6. **Implementation.** The Commissioner of Buildings is authorized to issue a building permit substantially in accordance with the Plans for the Special Use subject to the terms and conditions set forth in this ordinance. An application for the building permit shall be made within 730 calendar days following the date on which this ordinance becomes effective. If either the application for the building permit is not made within the time period stated in the previous sentence or the building permit terminates under any provision of the Virginia Statewide Building Code, this ordinance and the special use permit granted hereby shall terminate and become null and void.
  - § 7. **Effective Date.** This ordinance shall be in force and effect upon adoption.

A TRUE COPY:

TESTE:

City Clerk

## City of Richmond

900 East Broad Street 2nd Floor of City Hall Richmond, VA 23219 www.richmondgov.com

## **Item Request**

File Number: PRE.2019.242

# RECEIVED & R REQUEST

JUN 18 2019

4-8600 MAY 30 2019

O & R Request OF THE DITY ATTORNEY Office of the Chief Administrative Officer

DATE:

May 28, 2019

**EDITION:1** 

TO:

The Honorable Members of City Council

THROUGH: The Honorable Levar M. Stoney, Mayor (Patron: Mayor, by Request)

(This is no way reflects a recommendation on behalf of the Mayor.)

THROUGH: Selena Cuffee-Glenn, Chief Administrative Officer

THROUGH: Sharon L. Ebert, Deputy Chief Administrative Officer for Economic Development and

Planning

FROM:

Mark A. Olinger, Director, Department of Planning and Development Review

RE:

To authorize the special use of the property known as 3151 Moody Avenue for the purpose of

permitting two two-family detached dwellings, upon certain terms and conditions.

ORD. OR RES. No.

**PURPOSE:** To authorize the special use of the property known as 3151 Moody Avenue for the purpose of permitting two two-family detached dwellings, upon certain terms and conditions.

**REASON:** The applicant is proposing to construct a two-family detached dwelling on a newly created parcel of land. Such a use is not permitted in the R-5 district. The subject property is currently improved with a two-family dwelling that was authorized by the Board of Zoning Appeals. The proposed special use permit would authorize both the existing and proposed two-family dwellings.

**RECOMMENDATION:** In accordance with the requirements of the City Charter and the Zoning Ordinance, the City Planning Commission will review this request and make a recommendation to City Council. This item will be scheduled for consideration by the Commission at its July 15, 2019, meeting. A letter outlining the Commission's recommendation will be forwarded to City Council following that meeting.

**BACKGROUND:** The subject property is a lot measuring 11,717 SF (0.269 acres) located at 3151 Moody Avenue, between a public gravel alley to the west and West Blake Lane to the east, in the Reedy Creek neighborhood of the Old South Planning District. The property is improved with a 2-story building constructed in 1920, which has since been converted into a two-family dwelling.

In 2016, the applicant acquired the vacant house at 3151 Moody Avenue and renovated the existing dwelling. The applicant intends to continue this effort by subdividing the lot and building a new two-family dwelling.

The City of Richmond's Master Plan designates the subject property along Moody Avenue for Single-Family (Low-Density) land use. Primary uses in this category are single-family detached dwellings at up to seven units per acre.

All surrounding properties are also located in the R-5 District. Residential land use predominates the area, consisting of single-family and two-family dwellings and some multi-family dwellings. Some non-residential uses are present along Midlothian Turnpike to the south.

FISCAL IMPACT / COST: The Department of Planning and Development Review does not anticipate any impact to the City's budget for this or future fiscal years.

**FISCAL IMPLICATIONS:** Staff time for processing the request; preparation of draft ordinance; and publishing, mailing and posting of public notices.

**BUDGET AMENDMENT NECESSARY: No** 

**REVENUE TO CITY:** \$300 application fee

**DESIRED EFFECTIVE DATE:** Upon adoption

REQUESTED INTRODUCTION DATE: June 24, 2019

CITY COUNCIL PUBLIC HEARING DATE: July 22, 2019

REQUESTED AGENDA: Consent

**RECOMMENDED COUNCIL COMMITTEE: None** 

CONSIDERATION BY OTHER GOVERNMENTAL ENTITIES: City Planning Commission

July 15, 2019

AFFECTED AGENCIES: Office of Chief Administrative Officer

Law Department (for review of draft ordinance)

City Assessor (for preparation of mailing labels for public notice)

**RELATIONSHIP TO EXISTING ORD. OR RES.:** None

**REQUIRED CHANGES TO WORK PROGRAM(S):** None

ATTACHMENTS: Draft Ordinance, Application Form, Applicant's Report, Plans, Survey, Map

STAFF: Leigh V. Kelley, Senior Planner, Land Use Administration 804-646-6384





Department of Planning and Development Review Land Use Administration Division 900 E. Broad Street, Room 511 Richmond, Virginia 23219 (804) 646-6304 http://www.richmondgov.com/

# 54P-038139-2618

Project Name/Location		
Property Adress: 3151 Moody Avenue		Date: 07/05/2018
TOO TOO TO TOO TOO TOO TOO TOO TOO TOO		Date, unazzota
Total area of affected site in acres: 0 269		<del></del>
(See <b>page 6</b> for fee schedule, please make check payable	to the "City of Richmond")	MOITARTSINIMOA 32U GWA
Zoning		
Current Zoning: R-5		202 9 705
Existing Use:		
	_	HECEINED
Proposed Use		
(Please include a detailed description of the proposed us	e in the required applicant's report	t)
(Please include a detailed description of the proposed us Subdivido axisting lot into two separate parcels. An "overfunder" duplex (each Existing Use:  Is this property subject to any previous land uyes. No	Se cases?	no subdivided lpt.
(Please include a detailed description of the proposed us Subdivide existing let into two separate parcels. An "everfunder" duplex (each Existing Use:  Is this property subject to any previous land uniques. No   If Yes, please list the Ordinance    Applicant/Contact Person: J Mark Stack   Company: Virginia Realty Ventures, LLC   Mailing Address: 7706 Sunderland Road	se cases?  Number:	io subdivided lot.
(Please include a detailed description of the proposed us Subdivide existing let into two separate parcels. An "everfunder" duplex (each Existing Use:  Is this property subject to any previous land uniques. No   If Yes, please list the Ordinance    Applicant/Contact Person: J Mark Stack   Company: Virginia Realty Ventures, LLC   Mailing Address: 7706 Sunderland Road	se cases?  Number:	Zip Code: 23229
(Please include a detailed description of the proposed us Subdivido existing lot into two separate parcels. An "overfunder" duplex (each Existing Use:  Is this property subject to any previous land unity of the property subject to any previous land unity. If Yes, please list the Ordinance of the Person:  Applicant/Contact Person:  Applicant/Contact Person:  Mark Stack  Company: Virginia Realty Ventures, LLC  Mailing Address: 7706 Sunderland Road  City: Richmond  Telephone: (804) 3,708,384	se cases?  Number:	io subdivided lot.
(Please include a detailed description of the proposed us Subdivide existing let into two separate parcels. An "overfunder" duplex (each Existing Use:  Its this property subject to any previous land uniques. No   If Yes, please list the Ordinance    Applicant/Contact Person: J. Mark Stack    Company: Virginia Reaky Ventures, LLC   Mailing Address: 7706 Sunderland Read    City: Richmond    Telephone: (804 ) 3,708,384    Email: J.MarkStack@KanawhaRA.com	se cases?  Number:	Zip Code: 23229
(Please include a detailed description of the proposed us Subdivido existing lot into two separate parcels. An "overfunder" duplex (each Existing Use:  Is this property subject to any previous land ue Yes No  If Yes, please list the Ordinance  Applicant/Contact Person:  J. Mark Stack  Company: Virginia Reaky Ventures, LLC  Mailing Address: 7706 Sunderland Road  City: Richmond  Telephone: (804) 3,708,384  Email: J.Mark Stack @ KanawhaRA.com  Property Owner: Virginia Realty Ventures, LLC	State: VA Fax:State	Zip Code: 23229 ) 7,407,838
(Please include a detailed description of the proposed us Subdivide existing let into two separate parcels. An "overfunder" duplex (each Existing Use:  Its this property subject to any previous land use the No If Yes, please list the Ordinance If Yes, please list the Ordinance If Yes, please list the Ordinance Ordinance If Yes, please list the Ordinance If Yes, please If Yes, please list the Ordinance If Yes, please If Yes,	State: VA Fax: State: VA Fax: State: State: VA Fax: State: State: VA Fax:	Zip Code: 23229  ) 7,407,838
(Please include a detailed description of the proposed us Subdivido existing lot into two separate parcels. An "overfunder" duplex (each Existing Use:  Is this property subject to any previous land universe land universe land universe land universe land land land universe land land land land land land land land	State: VA Fax: State: VA Fax: State: State: VA Fax: State: State: VA Fax:	Zip Code: 23229  ) 7,407,838
(Please include a detailed description of the proposed us Subdivido existing lot into two separate parcels. An "overfunder" duplex (each Existing Use:  Is this property subject to any previous land unity of the property subject to any previous land unity.  If Yes, please list the Ordinance of the property of the property of the person:  Applicant/Contact Person:  If Yes, please list the Ordinance of the property of the person of persons executing or attesting the execution of the person or persons executing or attesting the execution of the person or persons executing or attesting the execution of the person or persons executing or attesting the execution of the person or persons executing or attesting the execution of the person or persons executing or attesting the execution of the person or persons executing or attesting the execution of the person or persons executing or attesting the execution of the person or persons executing or attesting the execution of the person or persons executing or attesting the execution of the person or persons executing or attesting the execution of the person or persons executing or attesting the execution of the person or persons executing or attesting the execution of the person or persons executing or attesting the execution of the person of the person or persons executing or attesting the execution of the person	State: VA Fax: State: VA Fax: (804)  I signee: J Mark Stack, co-Managing Mon of this Application on behalf of so execute or attest )	Zip Code: 23229 ) 7,407,838
(Please include a detailed description of the proposed us Subdivido existing lot into two separate parcels. An "overfunder" duplex (each Existing Use:  Is this property subject to any previous land unityes. No.  If Yes, please list the Ordinance	State: VA Fax: State: VA Fax: (804)  I signee: J Mark Stack, co-Managing Mon of this Application on behalf of so execute or attest )	Zip Code: 23229  ) 7,407,838

NOTE: Please attach the required plans, checklist, and a check for the application fee (see Filing Procedures for special use permits)

# Virginia Realty Ventures, LLC

2314 W. Main Street Richmond, VA 23220

March 8, 2018

9886

Joseph Gahan 203 W. Blake Avenue Richmond, VA 23225

RE: Proposed Subdivision of 3151 Moody Avenue

Dear Mr. Gahan:

In 2016, Virginia Realty Ventures, LLC (VRV) acquired the vacant and dilapidated house at 3151 Moody Avenue, and in 2017 proudly opened the renovated duplex to new residents. Attached are photographs showing the before and after views of the house. We hope you are as pleased with the outcome as we are. In addition to the Moody property, VRV also owns two other duplexes in the neighborhood which have also been recently renovated.

We wish to continue our revitalization efforts within this well located and important neighborhood by subdividing the Moody lot, and building a new duplex on the additional land. Attached for your review is a copy of a survey showing line approximating where we would like to subdivide the lot, as well as the estimated location of where the new house would be built. Also enclosed are the elevation and floor plans of what we propose to build. We plan to incorporate Hardiplank, LP SmartSide or other similar high-quality siding material, which along with the elevation, will allow our proposed new home to complement the existing architectural fabric of the neighborhood.

To achieve this goal, the City of Richmond requires that we discuss our plans with nearby neighborhood homeowners, and ultimately obtain approval from City Council. We have already had preliminary discussions with Amy Robins in Councilman Parker Agelasto's office (646-5724), and Leigh Kelley with the City Planning Department (646-6384). We have worked with both Mr. Agelasto and Mr. Kelley on a previously successful subdivision in this council district.

We hope that we will be able to win your support for these plans, and would like to invite you to join us on Tuesday March 27, 2018 at 5:00 p.m. at the Westover Hills Library (1408 Westover Hills Boulevard) to meet us in person, and discuss this subdivision proposal in greater detail. We look forward to seeing you then if you care to attend.

Best regards,

J. Mark Slack
Co-managing member

Andrew Fuqua 101 W. 32nd Street Richmond, VA 23225

Chas Allen 103 W. 32nd Street Richmond, VA 23225

Beverly Cobb and Michelle Edwards 105 W. 32nd Street Richmond, VA 23225

Chelsea Lahmers 111 W. 32nd Street Richmond, VA 23225

Floyd and Ernestine Simmons 113 W 32<sup>nd</sup> Street Richmond, VA 23225

James Farmer 115 W. 32<sup>nd</sup> Street Richmond, VA 23225

Elyse M. Bates 3152 Moody Avenue Richmond, VA 23225

Patty Fowkes 3154 Moody Avenue Richmond, VA 23225

Vivian Faulkner 3156 Moody Avenue Richmond, VA 23225

Melvin Wall Sr. 3158 Moody Avenue Richmond, VA 23225

Julie Faye 3160 Moody Avenue Richmond, VA 23225

Cornelius Harris 3162 Moody Avenue Richmond, VA 23225 Deborah Hubbard 5 W. Blake Avenue Richmond, VA 23225

Northstar Development 7 W Blake Avenue Richmond, VA 23225

Lorraine Mc Cullen 101 W. Blake Avenue Richmond, VA 23225 Alt address: 4 Brodziak Rd. Denville NJ 07834

Betty Free and Forcythia Pegram 200 W Blake Avenue Richmond, VA 23225

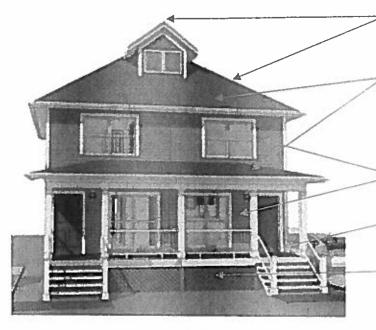
Tim and Ginnetta Smith 201 W. Blake Avenue Richmond, VA 23225

Bettina Pamplona 202 W. Blake Avenue Richmond, VA 23225

Joseph Gahan 203 W. Blake Avenue Richmond, VA 23225

Carolyn Mabry 102 W Blake Avenue Richmond, VA 23225

## Duplex Rendering for Parcel 1 at 3151 Moody Avenue




Building height 26 feet+/- to rafter midline. 31 feet +/- overall


Asphalt shingles

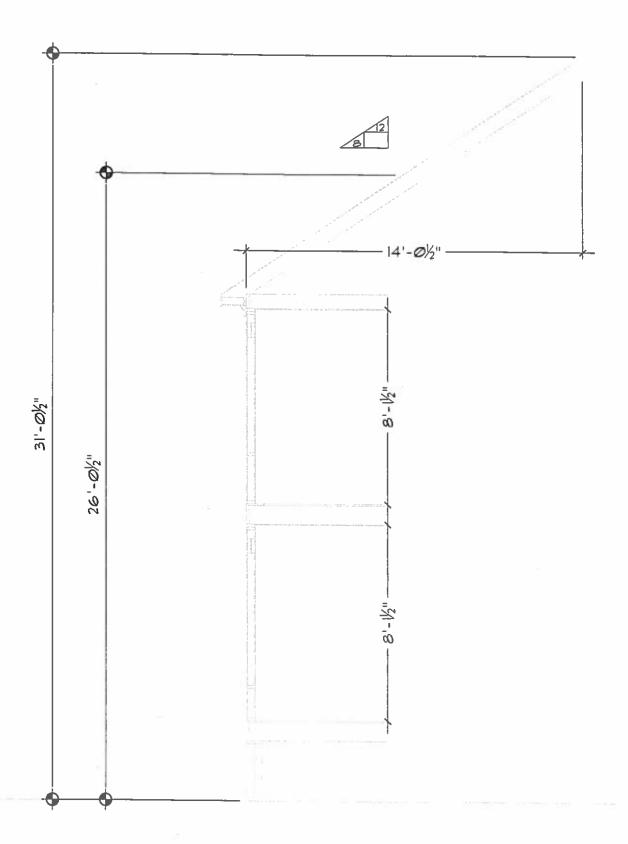
Cementous siding

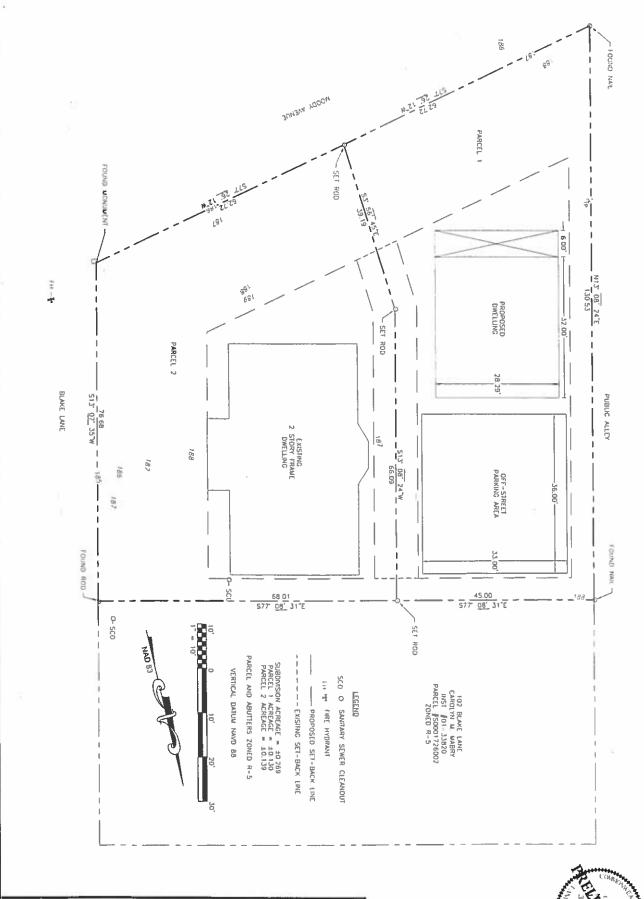
Decking: treated lumber on 6 x 6

Brick foundation









PRELIMINARY SUBDIVISION PLAT

MOODY AVENUE PLACE

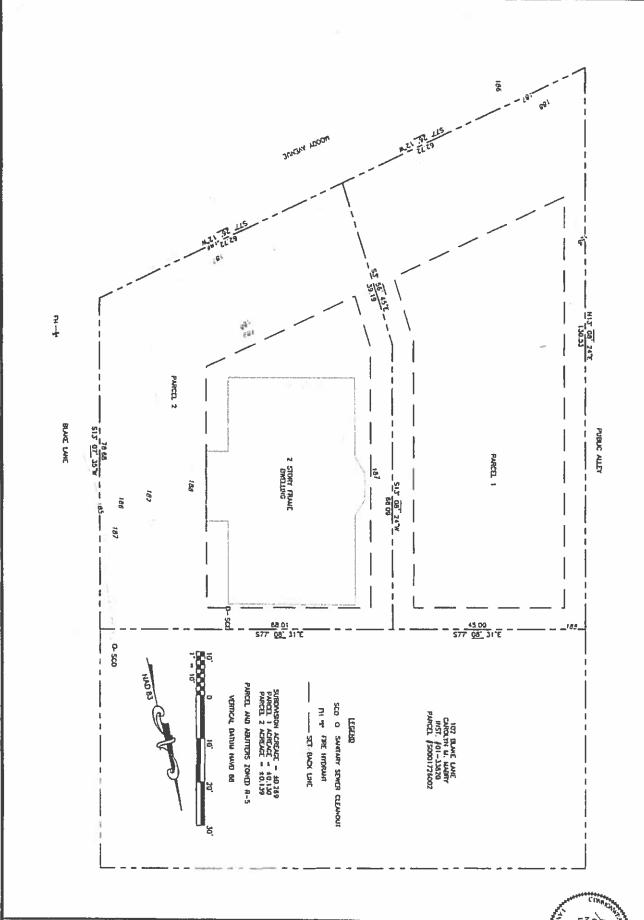
JISI MOODY AVENUE
CITY OF RICHMOND, VA
PARCEL ID# 50001726001
PREPARED FOR VIRGINIA REALTY VENTURES, LLC

	- 0
NYFELER	10
ASSOCIATES	
LAND SURVEYING & MAPPING 619 W CARY ST. RICHMOND, VA 23226	
504-277-4231 was to not element states com	ŀ

SHEET NO	2012		
DATE 3/27/2019	- 55		
JOB NUMBER 18104	DRAWN BY JRW		



10. Develope ** WRICHER ACAITY VENUMES, LLC 11. Develope ** WRICHER ACAITY VENUMES, LLC 12. Total Avent 0.759 Acres & 11,710 square lest Area in Rodat 0. Acres & 11,710 square lest Area of Land Bedicated for Public Purposes. O Acres & 0 square lest Area of Land Bedicated for Public Purposes. O Acres & 0 square lest 13. Number of Lois 2  Line 5,071 Square lest Harbrum Loi Natz 5,019 Square lest Harbrum Loi Natz 5,019 Square lest Average Lot Latz 5,125 Square lest 14. Property within the limits of this subdivision is located in Rood Zone X, as shown on Rood Insurance Rate Liap Humber 50122903092, revised 7/16/2014. 15. Property within the limits of this subdivision shown in contain welford Map dated 1/3/2018 (online). 16. Property within the limits of this subdivision is not located in Chapter 50 of the City Code of 2004.	Matterial All Marchined and based all at the requirements on set forth on the ordennes for opproving pasts of suddristion of the City of Razimond, Virgina force been completed with All monuments have been perviously set or will be set by the LUST day of have 2019.  LOUIS.  LUNC Residential (Single Fornity)  Louis Residential (Residential Residential Re	SCHECE DE TILE  The property embroosed within the knills of this subdivision is that property comeyed to the property embroosed within the knills developed beauty company from CDOS. LC. A WRCHAR REALTY VESTRUETS. LC. a Veryina Limited Library from CDOS in the Veryina Library Lobality Company by deed defed the SDNH deep of August, 2018 and seconded at the Clerk's cilies in the Circum Court of the City of Richmond, Veryina and the CIPTUBETR, 2018 in Institument §16—17089.	CAMUDATE AT IN OF VIRGUIA  CITY/COURTY OF	J. MARY SLACY (OWNER)  BET PATRICCE (OWNER)	eignoture and seel as of this day of 2018.	SIRRAISMAL CERRITION.  The subdivision of kind shown hereon, designated "NDDOY ANDIUS PLACE" is with the free consent and in accordance with the desires of the undersigned convers thereof. These can be set of fruit or Libragores on this property, All attests, adeq and excentants are of the softh and asked shown hereof and conducted to the City of Rethrands.  Angleid free and currentfelse by any provious appearants or essenants, except as noted on this pick of the time of recordance. All resembnests are to sufficient understround distinct, unless noted otherwise. All uncestified expensation of the City of Rethrands. Verprise to extended and advantage of the construction and enablesh and all the construction and enablesh and the property involved. The dedication of the City of Rethrands. All addications of local can be advantaged as the construction and enablesh alloys and the construction and enablesh after a stable of the City of Rethrands. All addications are local as the property involved. The dedication of the City of Rethrands. All addications are local as the property involved. The dedication of the City of Rethrands, and the property involved. The dedication of the City of Rethrands are subject to the city of the City of Rethrands. All addications are local as the property involved.  By WITHERDS WHEREOF, the Owners, Maripogeers, and freaters have/has affined their
PRELIMINARY SUBDIVISION PLAT MOODY AVENUE PLACE JIST MOODT AVENUE CIT'S OF RICHMOND, VA PARCEL DID SOOST 72003 PREPARED FOR VERGINIA REALTY VENTURES, LLC	NYFELER	MET NO. 1 C		VICINITY MAP SCALE: 1" = 500"		



PRELIMINARY SUBDIVISION PLAT

MOODY AVENUE PLACE
JISH MOODT AVENUE
CITY OF RICHMOND, VA
PABCEL TIDE SOORT THREET
FREE ARED FOR VIRGINIA BEALTY VENTURES, LLC

A N	YFELER
A	SSOCIATES
419 W CARY 1	38040, VA 2020



