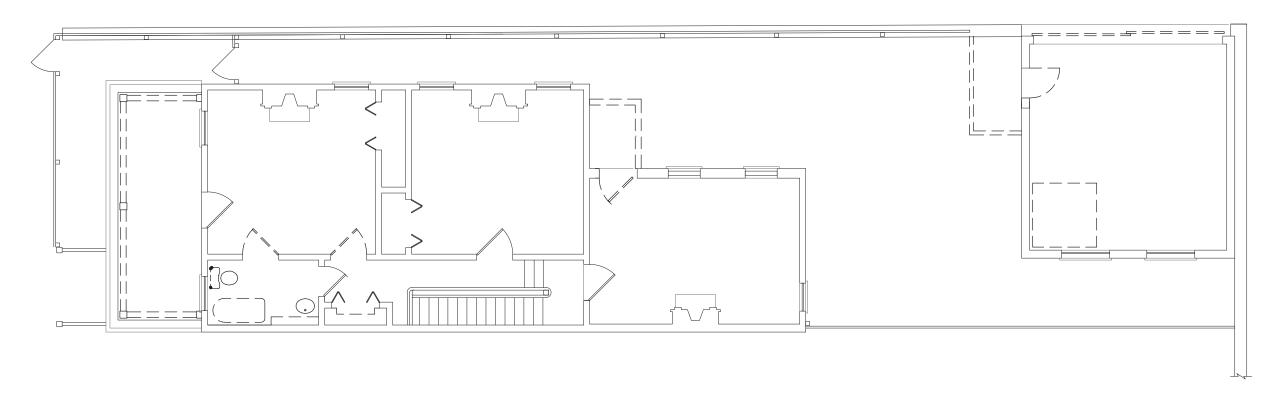


SITE PLAN

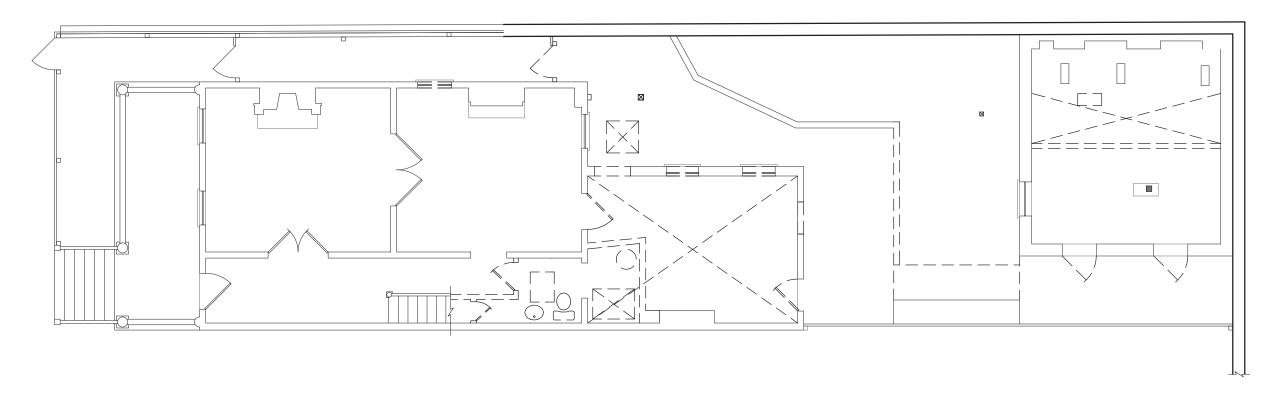
scale: 1/8" = 1'-0"

L9Ch



DEMO PLAN UPPER LEVEL

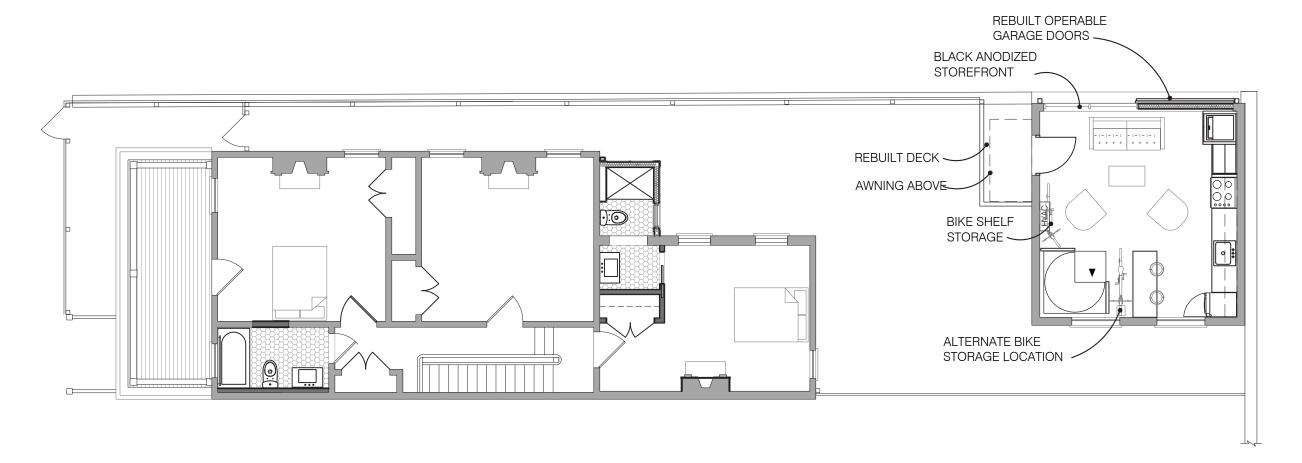
scale: 1/8" = 1'-0"



DEMO PLAN LOWER LEVEL

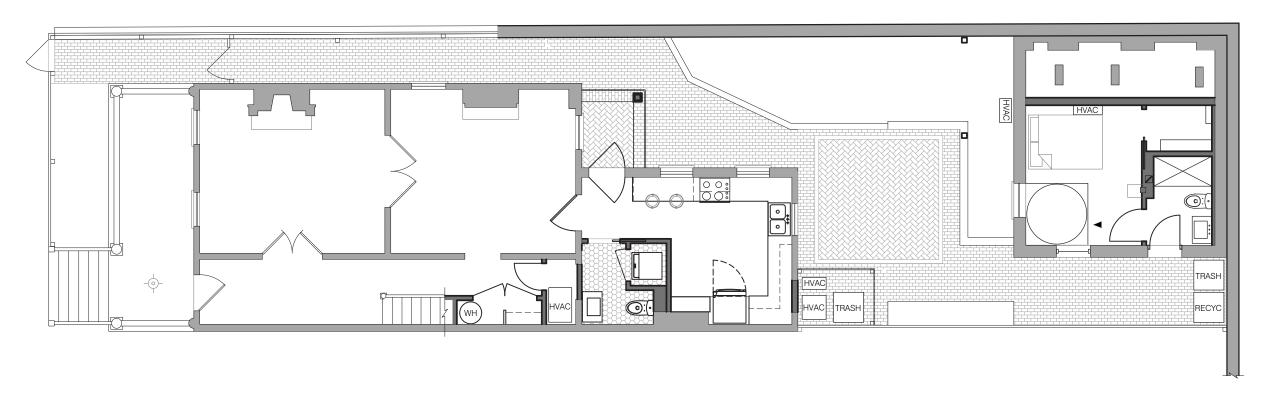
scale: 1/8" = 1'-0"

L9Ch



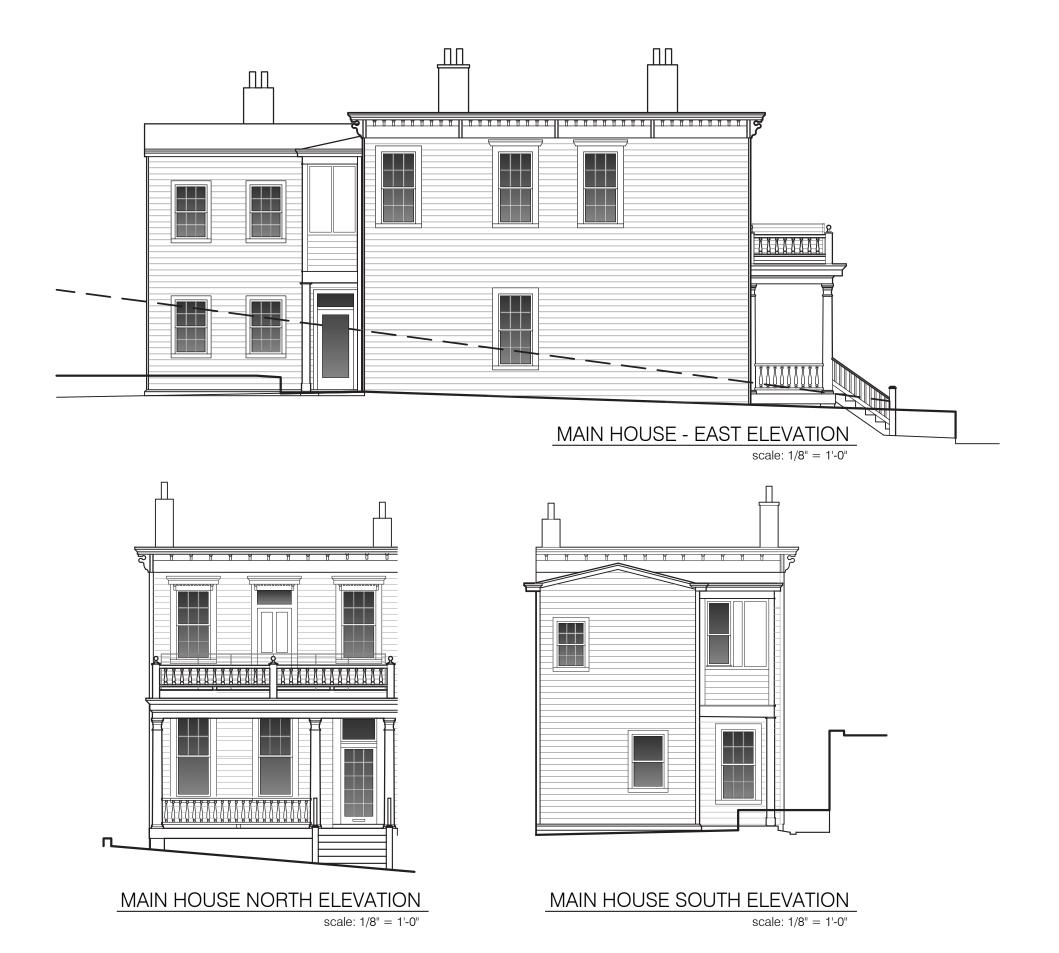
PLAN UPPER LEVEL

scale: 1/8" = 1'-0"

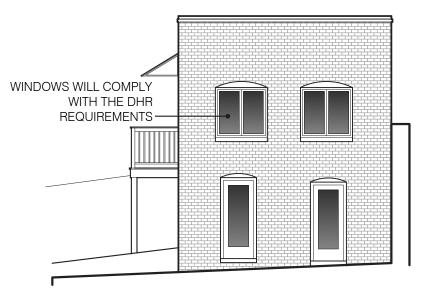


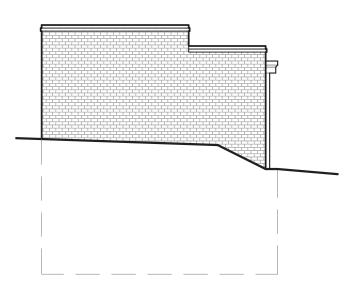
PLAN LOWER LEVEL

scale: 1/8" = 1'-0"







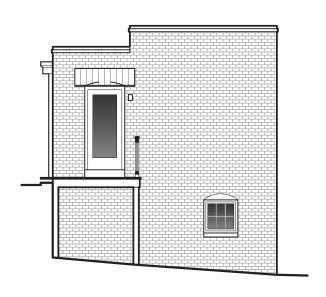


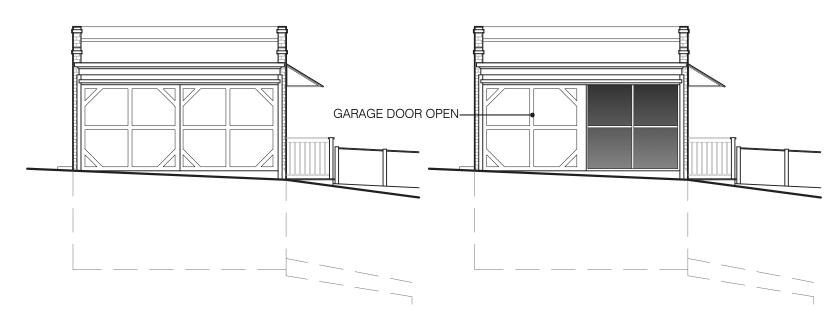
CARRIAGE HOUSE - WEST ELEVATION

scale: 1/8" = 1'-0"

CARRIAGE HOUSE - SOUTH ELEVATION

scale: 1/8" = 1'-0"





CARRIAGE HOUSE - NORTHELEVATION

scale: 1/8" = 1'-0"

CARRIAGE HOUSE - EAST ELEVATION

scale: 1/8" = 1'-0"

CARRIAGE HOUSE - EAST ELEVATION

scale: 1/8" = 1'-0"






EXISTING EXTERIOR PHOTOS

PROJECT: 2119 EAST BROAD STREET
















ADDITIONAL EXISTING EXTERIOR PHOTOS









PROJECT: 2119 EAST BROAD STREET





PHOTOS CARRIAGE HOUSE

9Ch

