
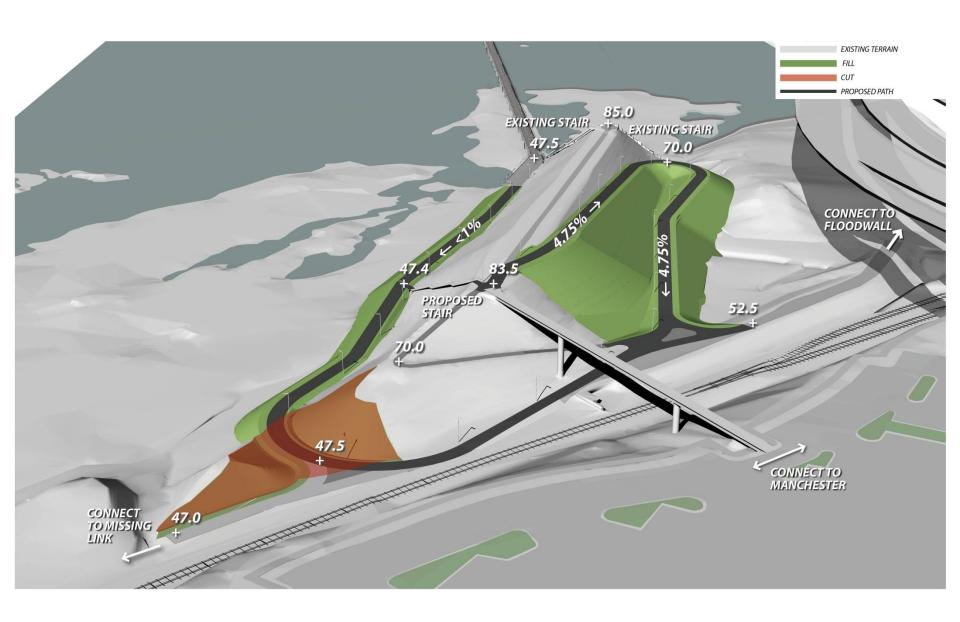


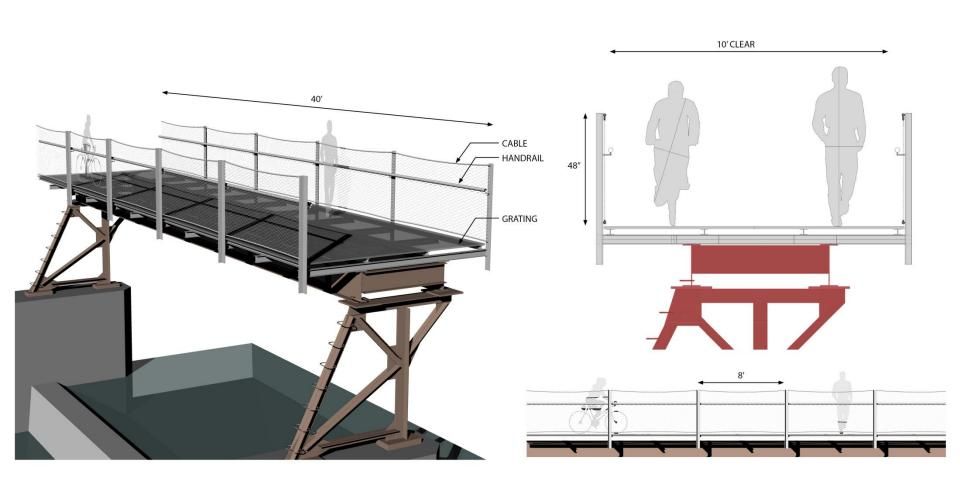


A SINGLE, UNIFIED, COHESIVE SYSTEM


















Photo credit: Natalie Rogers

River People



Photo: J. Betts



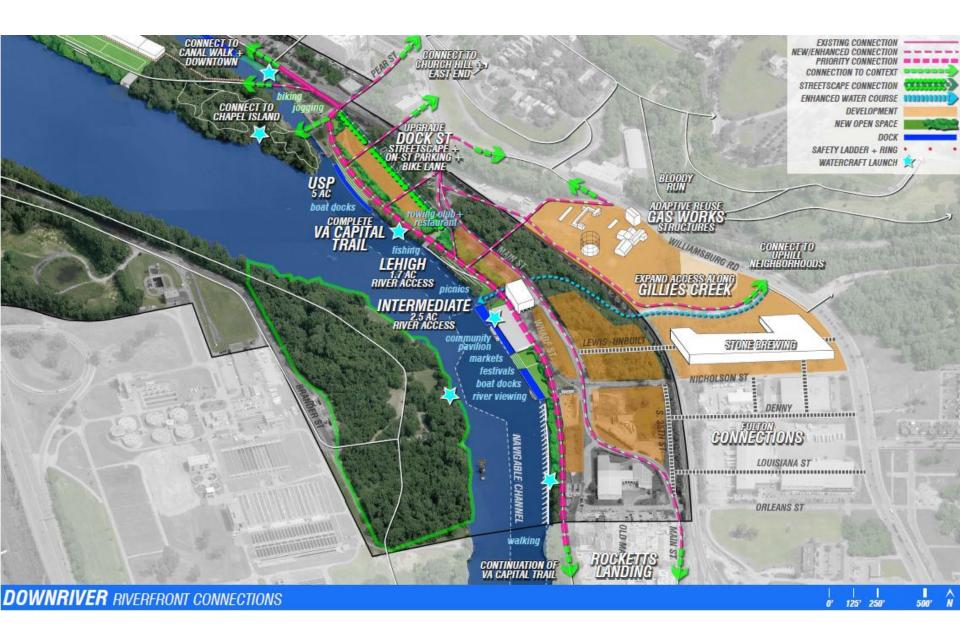


2016 DOWNRIVER PROJECTS

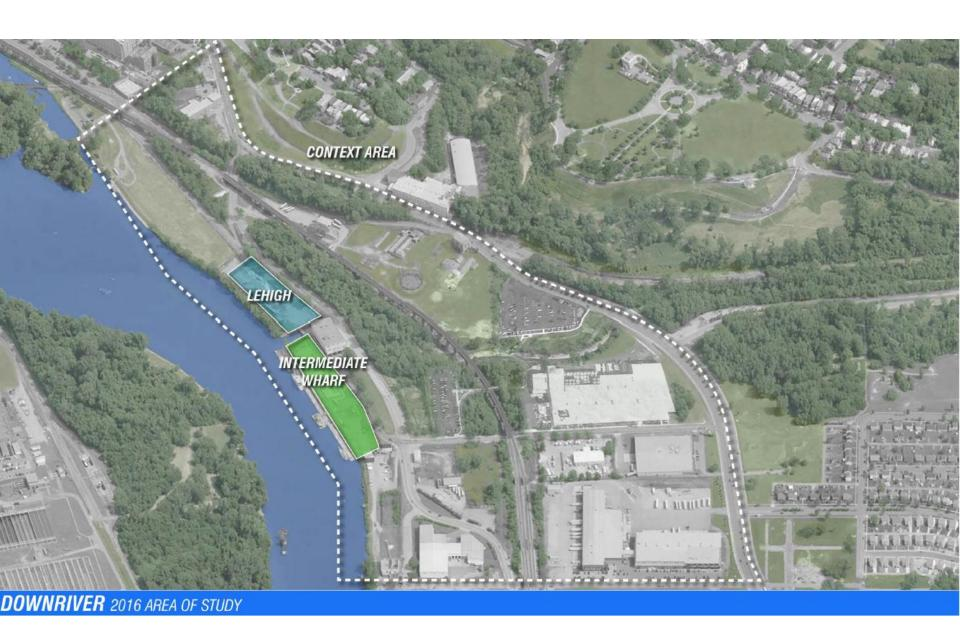














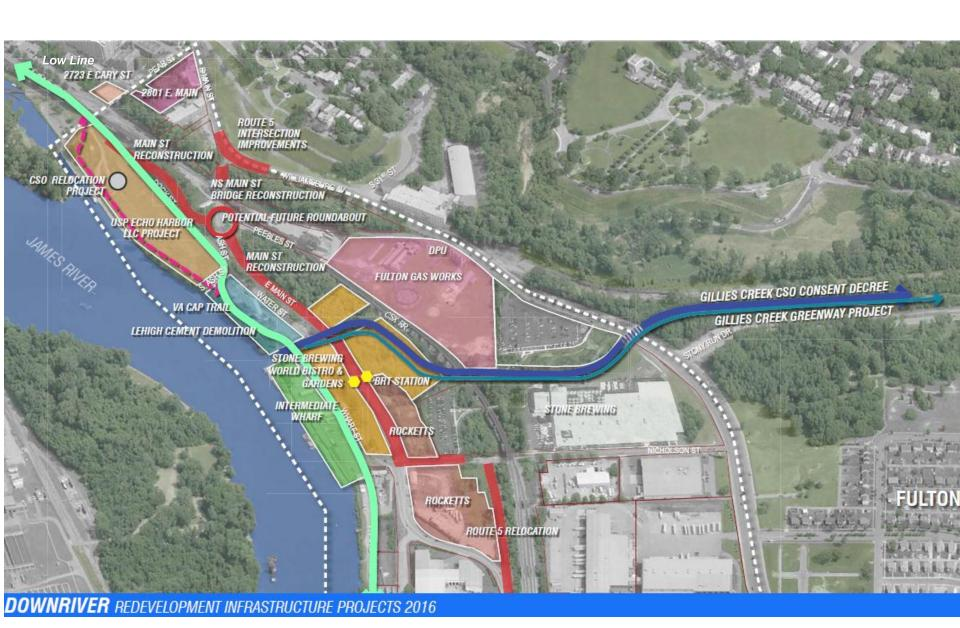
DOWNRIVER OPEN SPACE + RIVER ACCESS

The Lehigh Cement parcel is a prime location for downriver public open space and direct River access. With the demolition of the Lehigh silos and completion of the Virginia Capital Trail in 2015, the interim Lehigh parcel condition is poised to see even greater expansion as Dock Street will be removed. A new landscape balancing open lawn with shade canopy would offer options for passive recreation along the Capital Trail, while river access down to the James River provide public water access. Selective removal and replacement of volunteer species along this river edge will improve the native riparian shoreline.

This 2012 rendering shows an earlier illustration featuring terraced seatwalls stepping down to Gillies Creek, superseded by 2017 work.

CITY OF RICHMOND VIRGINIA

EXISTING











A. ACTIVE



B. NATIVE



C. CULTURE

DOWNRIVER 3 CONCEPTS

CITY OF RICHMOND VIRGINIA

CONSENSUS TOPICS

- Virginia Capital Trail alignment modification
- Maximize the 'green'/vegetative aspect of Lehigh, and Intermediate, too
 - Maintain the social culture of Ash St
 - Encourage fishing, beyond Ash St
 - Accentuate Richmond historical narrative for this particular property
 - Vendors, focused on river sports and food concessions
 - Play environment to be custom & James River-inspired
 - Acknowledge that the full wish list cannot all "fit"









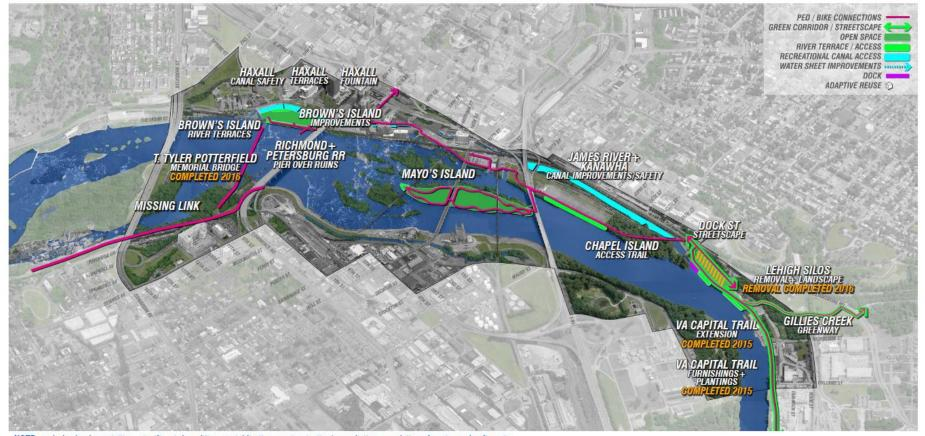
DOWNRIVER SECTION 1 - LEHIGH





DOWNRIVER SECTION 2 - INTERMEDIATE

CITY OF RICHMOND VIRGINIA



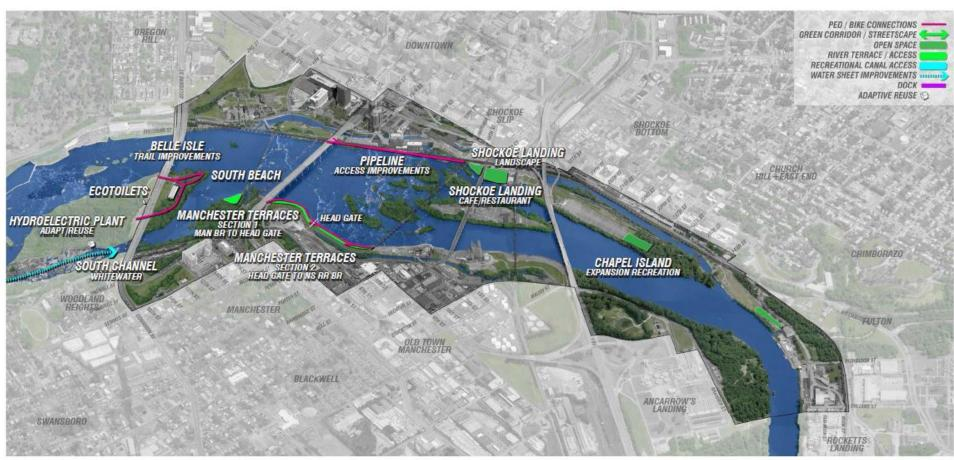
NOTE: excludes land acquisition, significant demolition or stablization, contamination/remediation, escalation of costs, and soft costs.

PRIORITY 1

0' 250' 500' 1000' N

Initial Priority One projects are connective, favoring the ultimate completion of the Virginia Capital Trail, Brown's Island Dam Walk, the Missing Link Trail, and the Lehigh & Intermediate properties. Allocating funding to life safety improvements along both the Haxall and James River & Kanawha Canals provides added initiative to make the two water sheets available for recreational opportunities. The remainder of Priority One focuses on Brown's Island improvements and acquisition of Mayo's Island, with both expected to be phased upgrades.

PAGE 204 SECTION 9: AMENDMENT 1




NOTE: excludes land acquisition, significant demolition or stablization, contamination/remediation, escalation of costs, and soft costs.

PRIORITY 2

o' 250' 500' 1000'

Connective projects remain in the majority, with accessibility improvements to existing routes, including the Pipeline Walk, the Manchester Terraces and Belle Isle trails. New destinations include Shockoe Landing, South Beach, and landscape program for the top of the anticipated expansion of the retention basin on Chapel Island.

CITY OF RICHMOND VIRGINIA



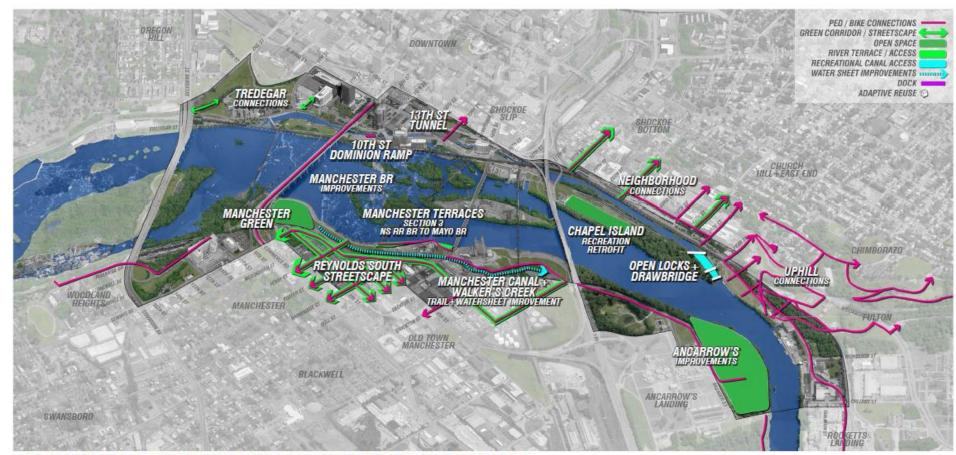
NOTE: excludes land acquisition, significant demolition or stablization, contamination/remediation, escalation of costs, and soft costs.

PRIORITY 2

o' 250' 500' 1000'

Connective projects remain in the majority, with accessibility improvements to existing routes, including the Pipeline Walk, the Manchester Terraces and Belle Isle trails. New destinations include Shockoe Landing, South Beach, and landscape program for the top of the anticipated expansion of the retention basin on Chapel Island.

CITY OF RICHMOND VIRGINIA



NOTE: excludes land acquisition, significant demolition or stablization, contamination/remediation, escalation of costs, and soft costs.

PRIORITY 3

0° 250° 500° 1000°

Priority Three projects include reinstating operation of both the Great Shiplock and Chapel Island drawbridge, allowing boats to once again enter the lower James River & Kanawha Canal basin. Manchester Green is the primary new destination landscape, and the reconfiguration of the existing Chapel Island retention basin roof for recreational access. The remainder of projects are connective, embracing accessibility and streetscape improvements to maximize physical connections between river and neighborhoods.

CITY OF RICHMOND VIRGINIA

