INTRODUCED: December 12, 2016

AN ORDINANCE No. 2016-315

To authorize the special use of the property known as 2808½ East Leigh Street for the purpose of a single-family attached dwelling, upon certain terms and conditions.

Patron – Mayor Jones (By Request)

Approved as to form and legality by the City Attorney

PUBLIC HEARING: JAN 9 2017 AT 6 P.M.

WHEREAS, the owner of the property known as 2808½ East Leigh Street, which is situated in a R-63 Multifamily Urban Residential District, desires to use such property for the purpose of a single-family detached dwelling, which use, among other things, does not currently meet the lot area and width requirements of section 30-419.5 of the Code of the City of Richmond (2015), as amended; and

WHEREAS, in accordance with section 17.11 of the Charter of the City of Richmond (2010), as amended, it has been made to appear that, if granted subject to the terms and conditions set forth in this ordinance, the special use granted by this ordinance will not be detrimental to the safety, health, morals and general welfare of the community involved, will not tend to create

AYES:	9	NOES:	0	ABSTAIN:	
A D O DEED	14310 2017				
ADOPTED:	JAN 9 2017	_ REJECTED: _		STRICKEN:	

congestion in streets, roads, alleys and other public ways and places in the area involved, will not create hazards from fire, panic or other dangers, will not tend to overcrowding of land and cause an undue concentration of population, will not adversely affect or interfere with public or private schools, parks, playgrounds, water supplies, sewage disposal, transportation or other public requirements, conveniences and improvements, and will not interfere with adequate light and air; and

WHEREAS, (i) the City Planning Commission has conducted a public hearing to investigate the circumstances and conditions upon which the Council is empowered to authorize such use, (ii) the City Planning Commission has reported to the Council the results of such public hearing and investigation and its recommendations with respect thereto, and (iii) the Council has conducted a public hearing on this ordinance at which the person in interest and all other persons have had an opportunity to be heard;

NOW, THEREFORE,

THE CITY OF RICHMOND HEREBY ORDAINS:

§ 1. **Finding.** Pursuant to section 30-1050.1 of the Code of the City of Richmond (2015), as amended, the Council hereby finds that the special use set forth in and subject to the terms and conditions of this ordinance will not (i) be detrimental to the safety, health, morals and general welfare of the community involved, (ii) tend to create congestion in streets, roads, alleys and other public ways and places in the area involved, (iii) create hazards from fire, panic or other dangers, (iv) tend to overcrowding of land and cause an undue concentration of population, (v) adversely affect or interfere with public or private schools, parks, playgrounds, water supplies, sewage disposal, transportation or other public requirements, conveniences and improvements, or (vi) interfere with adequate light and air.

§ 2. Grant of Special Use Permit.

- (a) Subject to the terms and conditions set forth in this ordinance, the property known as 2808½ East Leigh Street and identified as Tax Parcel No. E000-0527/027 in the 2016 records of the City Assessor, being more particularly shown on a survey entitled "Survey and Plat of the Property Known as #2808½ E. Leigh Street in the City of Richmond, VA," prepared by Edwards, Kretz, Lohr & Associates, PLLC, and dated November 24, 2015, a copy of which is attached to and made a part of this ordinance, hereinafter referred to as "the Property," is hereby permitted to be used for the purpose of a single-family detached dwelling, hereinafter referred to as "the Special Use," substantially as shown on the plans entitled "Single Family Residence at 2808.5 E Leigh Street, Richmond, VA 23223," prepared by Cava Capital, and dated May 24, 2016, hereinafter referred to as "the Plans," copies of which are attached to and made a part of this ordinance.
- (b) The adoption of this ordinance shall constitute the issuance of a special use permit for the Property. The special use permit shall inure to the benefit of the owner or owners of the fee simple title to the Property as of the date on which this ordinance is adopted and their successors in fee simple title, all of which are hereinafter referred to as "the Owner." The conditions contained in this ordinance shall be binding on the Owner.
- § 3. **Special Terms and Conditions.** This special use permit is conditioned on the following special terms and conditions:
- (a) The use of the Property shall be as a single-family detached dwelling as shown on the Plans.
 - (b) No off street parking shall be required for the single-family detached dwelling.

- (c) Exterior building materials shall be substantially as shown on the Plans. Alternative materials, alternative colors, or both may be used if approved by the Director of Planning and Development Review.
- § 4. **Supplemental Terms and Conditions.** This special use permit is conditioned on the following supplemental terms and conditions:
- (a) All required final grading and drainage plans, together with all easements made necessary by such plans, must be approved by the Director of Public Utilities prior to the issuance of the building permit.
- (b) Storm or surface water shall not be allowed to accumulate on the land. The Owner, at its sole cost and expense, shall provide and maintain at all times adequate facilities for the drainage of storm or surface water from the Property so as not to adversely affect or damage any other property or public streets and the use thereof.
- (c) Facilities for the collection of refuse shall be provided in accordance with the requirements of the Director of Public Works. Such facilities shall be located or screened so as not to be visible from adjacent properties and public streets.
- (d) Any encroachments existing, proposed on the Plans or contemplated in the future shall require separate authorization and shall be subject to the applicable provisions of the Code of the City of Richmond (2015), as amended, and all future amendments to such laws.
- (e) In all other respects, the use of the Property shall be in accordance with the applicable underlying zoning regulations.
- § 5. **General Terms and Conditions.** This special use permit is conditioned on the following general terms and conditions:

- (a) No permit implementing this special use permit shall be approved until satisfactory evidence has been presented to the Zoning Administrator that any delinquent real estate taxes applicable to the Property have been paid.
- (b) The Owner shall be bound by, shall observe and shall comply with all other laws, ordinances, rules and regulations applicable to the Property, except as otherwise expressly provided in this ordinance.
- (c) Words and phrases used in this ordinance shall be interpreted to have the meanings ascribed to them by section 30-1220 of the Code of the City of Richmond (2015), as amended, unless the context clearly indicates that a different meaning is intended.
- (d) Notwithstanding any other provision of law, this special use permit is being approved due, in part, to the mitigating effects of each and every condition attached hereto; consequently, if any portion of this ordinance is determined to be invalid for any reason by a final, non-appealable order of any Virginia or federal court of competent jurisdiction, the invalidity shall cause the entire ordinance to be void and of no further effect from the effective date of such order.
- (e) The privileges granted by this ordinance may be revoked pursuant to the provisions of sections 30-1050.7 through 30-1050.11 of the Code of the City of Richmond (2015), as amended, and all future amendments to such laws. Failure to comply with the terms and conditions of this ordinance shall constitute a violation of section 30-1080 of the Code of the City of Richmond (2015), as amended, and all future amendments to such law, or any other applicable laws or regulations.
- (f) When the privileges granted by this ordinance terminate and the special use permit granted hereby becomes null and void or when the Special Use of the Property as authorized by this ordinance is abandoned for a period of 730 consecutive calendar days, whether as a result of

the Owner relinquishing this special use permit in a writing addressed to the Director of Planning and Development Review or otherwise, use of the Property shall be governed thereafter by the zoning regulations prescribed for the district in which the Property is then situated.

- § 6. **Implementation.** The Commissioner of Buildings is authorized to issue a building permit substantially in accordance with the Plans for the Special Use subject to the terms and conditions set forth in this ordinance. An application for the building permit shall be made within 730 calendar days following the date on which this ordinance becomes effective. If either the application for the building permit is not made within the time period stated in the previous sentence or the building permit terminates under any provision of the Virginia Statewide Building Code, this ordinance and the special use permit granted hereby shall terminate and become null and void.
 - § 7. **Effective Date.** This ordinance shall be in force and effect upon adoption.



City of Richmond

Intracity Correspondence

Pre Introduction to Council: PRE. 2016-335

900 East Broad Street 2nd Floor of City Hall Richmond, VA 23219 www.richmondgov.com

4-5935

O & R REQUEST

File Number: PRE. 2016-335

NOV 18 2016

To authorize the special use of the property known as 2808 ½ East Leigh Street for the purpose of permitting a single-family detached dwelling, upon certain terms and conditions.

O&R Request

RECEIVED

NOV 3 0 2016

EDITION: 1

TO:

The Honorable Members of City Council

OFFICE OF CITY ATTORNEY

THROUGH: Dwight C. Jones, Mayor (Patron: Mayor, by Request)

(This in no way reflects a recommendation on behalf of the Mayor.)

THROUGH:

Selena Cuffee-Glenn, Chief Administrative Officer

THROUGH:

Peter L. Downey, Deputy Chief Administrative Officer for Economic Development

and Planning

FROM:

Mark A. Olinger, Director, Department of Planning and Development Review

SUBJECT: To authorize the special use of the property known as 2808 ½ East Leigh Street for the purpose of permitting a single-family detached dwelling, upon certain terms and conditions.

ORD. OR RES. No.

PURPOSE: To authorize the special use of the property known as 2808 ½ East Leigh Street for the purpose of permitting a single-family detached dwelling, upon certain terms and conditions.

REASON: The applicant is proposing to construct a single-family detached dwelling. While such a use is permitted in the R-63 district, the subject property does not meet the minimum lot area or minimum lot width requirements for a single-family detached dwelling in the R-63 district. Therefore, the applicant is requesting a special use permit.

RECOMMENDATION: In accordance with the requirements of the City Charter and the Zoning Ordinance, the City Planning Commission will review this request and make a recommendation to City Council. This item will be scheduled for consideration by the Commission at its January 16, 2017, meeting. A letter outlining the Commission's recommendation will be forwarded to City

Council following that meeting.

BACKGROUND: The subject property is a vacant lot of 1,936 square feet located at 2808.5 East Leigh Street between North 28th Street to the west and North 29th Street to the east. The proposed single-family detached dwelling is comprised of a two story 3-bedroom dwelling.

Per the City of Richmond Zoning Ordinance, an R-63 lot must be not be less than 3,000 square feet in area with a width of not less than 25 feet to accommodate a single-family detached dwelling. The subject property is 1,936 square feet in area with a width of 22 feet.

Per the Zoning Ordinance, a total of one parking space is required for the dwelling. No spaces have been provided on the subject property because there is no alley access to the rear of the property.

All surrounding properties are also located in the R-63 and R-8 districts. The predominant land uses on the 2800 block of East Leigh Street are single-family detached. Single-family detached residences are located directly to the east and west of the subject property.

The City of Richmond's Master Plan designates the subject property along East Leigh Street for Single-Family (Medium Density) land use. Primary uses in this category are single-family and two-family dwelling units, both detached and attached.

FISCAL IMPACT: The Department of Planning and Development Review does not anticipate any impact to the City's budget for this or future fiscal years.

COST TO CITY: Staff time for processing the request; preparation of draft ordinance; and publishing, mailing and posting of public notices.

REVENUE TO CITY: \$300 application fee

DESIRED EFFECTIVE DATE: Upon adoption

REQUESTED INTRODUCTION DATE: December 12, 2016

CITY COUNCIL PUBLIC HEARING DATE: January 23, 2017

REQUESTED AGENDA: Consent

RECOMMENDED COUNCIL COMMITTEE:

None

CONSIDERATION BY OTHER GOVERNMENTAL AGENCIES: City Planning Commission, January 16, 2016

AFFECTED AGENCIES: Office of Chief Administrative Officer
Law Department (for review of draft ordinance)

City Assessor (for preparation of mailing labels for public notice)

RELATIONSHIP TO EXISTING ORDINANCES: None.

ATTACHMENTS:

Application Form, Applicant's Letter, Draft Ordinance, Survey, Plans

STAFF:

Leigh V. Kelley, Planner II

Land Use Administration (Room 511) 646-6384

PDR O&R No.16-37

SINGLE FAMILY RESIDENCE 2808.5 E LEIGH STREET RICHMOND, VA 23223

BUILDING INFORMATION:

SHONIS ANOVE GRADE: ." IHIGHT APOVE GRADE: 271/
D3 GPOUT: SHIGHT HAMILY SPETIMLE SYSTEM HO
THE D4 RECTION: 125. HAFF WARDS MOOL, DETECTION SYSTEM
HIGHATION VALUES: RESULT MATTINGUE
FLOOPS: R-30 BATT INSUE
FLOOPS: R-30 BATT INSUE CONSTRUCTION FOUR, VCC 2012, IPC 2013 CONSTRUCTION TYPEVER BUILDING ON A CONSTRUCTION OF SPECIAL PROPERTY OF WALL 1,750 SET TOTAL 1,750 SET

DRAWING INDEX:

- Ξ THE SHIFT OF BURVEY A MUNICIPAL WIND
- S − V < CONTEXT LELAVITORS
- 1 GINFKA COPY-IPUCTION NOTES
 2 IOUNDATION FIALL ROOF FIALL
 WALL SECTION 4 FORCH DETAIL
 3 15T FLOW FIAM 4 2ND FLOOF FIAM
 4 FXTERIOF FLEVALIONS

GEMERAL STRUCTURAL NOTE: STRUCTURAL ITEMS ARE SHOWN FOR REFERENCE. ALL STRUCTURAL ELEMINTS ARE TO BE 5P; CIFILIDALY ROVED BY A STRUCTURAL ENGINEER PRICK TO CONSTRUCTION.

By C. Line
 Comparing the control of the

Chief a continue to contact. A continue to the property of the

About the constitution of the content of any of conditions that is place and it will not be the read that the conditions of the conditions

Residential statement also participate and promotion programs and on a month of the contempt of participate and other participate and other participates and ot teeds appropriately consistent with extension properties of the audio

lend Confedency Staff, as december as the "cas ection performance active" for Central for all personyon to activities and that it is not expense are associated to only as staff, improveding

and and extensionates (and to entire large state, extension process of the entertainty for and persons and the state of th

terform for agrabativated province and another pool of state above opposition, in professional strongs by the distribution of the first and section and the section of the first and the section and the section of the first and the section of the s

en de elle fil belging for promote for time an energy particulation de depth autoprise of special and by foreign and the foreign energy of the special of the class for its particulation and the class foreign energy of the special of the class foreign energy of the class foreign energy of the special of the class foreign energy o

Chain at turberay and equipment 24 hr-m strations and gloring

Contractor shall proper a constant form of application, to be a necessic surfriences as of the contractors of the surfriences of the contractors of the first properties of the first properties of the properties of the first properties of the firs

what may, weigh width inflymmes, yield be is call by desiring a but may shall a simply may be in possible or the formation of the state of the state

independent of the second of the special section of the second of the se

der bestehnde persist te speepfold en bled bleibe op gover foldoer zo sollte obzonzant och och on sollten bleibe en speedbald kandina to do blei persist fold met de endelsy and by sollte observation and och on observation of oddoern

Middel Maria Autoritation of Maria M

demand all down in short adherence to the approves when thesesting by the effective and second feeting according and massly lifted and second feeting demand impliced.

The field and the field price price in the property of the property of the property of the control of the property of the control of the cont

e de man de la proportion de matematica de proposition de la formation de la proposition della proposition della proposition della proposition della proposition della proposi der für fri ist der midder finder in ein ministen schiedlinge syndlig unterlangt an eigen zu der einstellung in das

The Property Known as #2808 1/2 E. Leigh Street in the City of Richmond, VA E. LEIGH STREET

PROPOSED SURVEY PLAN

SINGLE FAMILY RESIDENCE

2808.5 E LEIGH STREET RICHMOND, VA 23223



DIRECTION DESCRIPTION OF SECURIAR A RECEIVED FOR DOCUMENT OF SECURIAR CONTROL OF SECUR TREST LIME DEP IN ... SUBFACT NE BOTTOM OF ALL FOOTINGS LIMES DE A LIME OF TY BELOW FISHL GLUG CRAINEL AREA, AS TRY DE ... SUBJECT) - MODELANT TO MAKEN REAN META AS PER DE. SUBJECT) - SLIGHT TO MODERANT HAL INCHES AS COST SECTIONARY AND THE PROPERTY COST THE PROPERTY OF COSTS AND COSTS AN HOLE WAS THE EAST MEDIATIONS WHI ASSENT VICTOR WEST MEDICALLY SHE AND THE EAST MEDICALLY SHE ASSENT VICTOR VICTOR WEST ASSENTATION. DANS ARE DEATH HONDS PLUS UNIT HONDS BELOW, UNELSS. DAD CONTRES ONLY STRIKK U.O.H.) AS PER TABLE Y VID 71 JAHL FESHE H 301.2 4 NOWS AND CETTROR DOTHS SHALL DE OFEMEN AS PER TABLES P.301.2(2) SERVING MATCH FOR THE STATE OF DESTRICTION - 1987, 1994 1997

SOUTH THE STATE OF THE STATE OF THE STATE OF THE STANSON OF THE S HOD-LAW BEARS MITS MAYE (3) 2 IF 4 SRD MOSS UNDER EACH HO SUPPORT UNITES MOTED DIRECTIONS. SHEL BEAMS HAST HAVE (4) 2 x 4 STUD MICHS LANDER EACH CH CROSS POOTINGS WAST PASS ARONG FOOTINGS MET UNITS SHALL OF IM ACCORDINGS WITH A STM C-30 FOOM TO A STM. C-370. TIPE 'S' BITON COMES, THE' 'N' ABONG COUNT MAR ACL JHE-MA, ON STANCTHAM TRA COMMENTED TO A MANAGEMENT OF SEA OUT ORDER HAS EXTENDED IN THE PROCESSES COLLEGES AND HE WAS ALSO ID-FAST PRIZECTS OF REAL HAS CORRECT OF A HANGOLD OF "A" HARTS AND FOR OPERATED STAN AND HAS A STREAM AND A LAND CORPOR TO A HAND CONTROL IN IT. THACK (MAK.) WHITH ORDER TO COMMENTS SHALL OF IT. CAREER THAN FOR PRINT IN IT. THACK (MAK.) FAC. RODI. 2(5) - WUDERAN ECCEPT SHAMED RESEAUCH EAST AND ASSESSED OF SECURITY SHAMED RESEAUCH SHAMES AS FOLLOWS.

1. INFO OF BROX ON STORE MAX SHAMES AS FOLLOWS.

2. INFO OF BROX ON STORE MAX SHAMES AS FOLLOWS. W. J.-G. BLOOK PARK OF SHEET S ALL INTERIOR BEAGING WALLS. SHALL DE CONSTRUCIED, FRANCO AND FINE BLOCKED AS RECUSED FOR CYTERIOR WALLS (19662-4) I, i nos ado del trader sem de cembet o accidanciater al Louis desso ma demostrat del rixi dem coust do de supporde Rindots dom id de combanas 15 produc 255 stad tramac spacid o de de o al lunguação debe soa delica 12 HUMOUS MEE 10 DE CESCORTO AS PRE HADE ESCOS(1) OF 11C 7002
BAHRACO CORT STORT FOR TOWN A CORT STAN AND COST STAN AND COST STORT STORT STORT STAN AND COST is, for section 1862.3.1 del ste, reicht and spacing of all stud acabors simili be in accordance with table 1802.3.(5) PROVIDE FIRE BLOCKING IN ALL AREAS AS MANDATED IN BUILDING CODE PROVIDE DRAFTSTOPPING IN ALL ATRICS AND FLODRES AS PER #502.12 BATTON LEWIN MATE WE DERICKE MAD SEVELD BY UDG MOT WEED MADE. PROVED STAD JUSTS AS REQUEED IN PRACT WALL TO CHEMO JUSTS THAT IS JUDICIAN FOR JUSTS AS REQUEED IN PRACT WALL TO CHEMO JUSTS. bistall all seathbas de accordance by Table Regs.10.5 and 1867.3(3) ALL SHEATHING TO BE APA SMOLETHE, DL 5 X 42 SHAFT NE MYEED TO DIMONYT DN WIT OLDN MER LEGON MIRREY DAGS V 10, JEWN V HINNWHIT NE KATEN BRACES MUST HAVE (2) STUDS FROM PLATE 10 WIT MOOD IN 1STH SISOF WHO IT SISOF IN DAY MIT HEICK UMLA FUNCTA MODIZ MIZZI HWAC WHOTE ZECHBETA WAS CONZESSIONE - DREAK WHAT HWAC WHOTE ZECHBETA HACS ON CLINIC THAT, TO TRANSTER TO WERECAL STUTS TO FOLIDATION HERE PARTIES TO FLACTORY FLUTHE TRAINSES 2 X + LADOURS NO FOLIOSES AND THAT TRAINSES TO FACILITY FLUTHERS THAT THE TRAINSES TO FACILITY FLUTHERS TO FACILITY FROM THAT THAT THE TRAINSES TO FRANCE THAT THAT THE TRAINSES TO FRANCE THAT THAT THE TRAINSES TO FRANCE THAT THE TRAINSES TO FRANCE THAT THAT THE TRAINSES TO FRANCE THAT THE TRAINSES TO FRANCE THAT THAT THE TRAINSES TO FRANCE THAT THE TRAINSES TO FRANCE THAT THAT THE TRAINSES TO FRANCE THAT THAT THE TRAINSES TO FRANCE THAT THE TRAINSES TO FRANCE THAT THAT THE TRAINSES TO FRANCE THAT THE TRAINSES TO FRANCE THAT THAT THE TRAINSES TO FRANCE THAT THE TRAINSES THAT THE HOUSE ON ALBEITA HOUSEN HE WANDOWNE HO-BAYN DATION OF DEAL BELOW HE'S IN ALL FLIXES. A PARTO WOOD STRUCTURAL PARELS (REDOLE) AS FOLLOWS:
BRICHESS (HOLMANA)
5/8" THE SECTION RELIEF OF THE REP.

1 PRESCRIPTOR SHALL ALS WE RE.

2 PRESCRIPTOR SHALL ALS WE RESERVE ALSO ALD RESERVED AND ALL RESERVED.

2 PRESCRIPTOR SHALL ARE ALSO ALSO ALSO ALSO ALSO ALL RESERVED.

3 PRESCRIPTOR ALL CREEKS WERE RESERVED AND ALL REPRESERVED.

3 PRESCRIPTOR ALL CREEKS WERE RESERVED ALSO ALL RESERVED ALL REPRESERVED.

4 PRESCRIPTOR ALL CREEKS WERE RESERVED ALS RECORDED AT PRESCRIPTOR ALL RESERVED.

5 PRESCRIPTOR ALL CREEKS WERE RESERVED ALS RECORDED AT PRESCRIPTOR ALL RESERVED.

6 PRESCRIPTOR ALL CREEKS WERE RESERVED ALS RECORDED ALS WERE RESERVED.

7 PRESCRIPTOR ALL CREEKS WERE RESERVED ALS RECORDED ALS WERE RESERVED.

8 PRESCRIPTOR ALL CREEKS WERE RESERVED ALS RECORDED ALL RESERVED ALL RESERVED.

9 PRESCRIPTOR ALL RESERVED ALL RESERVED AND ALL RESERVED ALL RESERVED.

10 PRESCRIPTOR ALL RESERVED ALTO RESERVED ALL RESERVED ALL RESERVED ALL RESERVED.

11 PRESCRIPTOR ALL RESERVED ALTO RESERVED ALL RESERVED ALL RESERVED ALL RESERVED.

12 PRESCRIPTOR ALL RESERVED ALTO RESERVED ALL RESERVED ALL RESERVED ALL RESERVED.

13 PRESCRIPTOR ALL RESERVED ALTO RESERVED ALL RESERVED ALL RESERVED ALL RESERVED.

14 PRESCRIPTOR ALL RESERVED ALTO RESERVED ALL R A ME WAL DIRECTOR SHALL BE COLORENT NOTINED IN ACCIDENCE WITH HALL POINT A PER CECHUM PROTA
PROMOTE COMMENTARIA HALL HALL DE COMMENT IN ACCIDENCE OF STREET OF THE CECHUM PROTA
ALL CONTEN MELL CANDON OF HALL REPORTED AS RECOMMENT OF SECURE LEURS, CLAUDE,
CANDOL AL STREET ALL COMMENTARIA CANDON OF THE CECHUM PROTECTION OF THE CECHUM PROTOCOLOR OF THE CECHUM PROTECTION OF THE CECHUM PROTOCOLOR OF THE CENTRAL OF THE CECHUM PROTOCOLOR OF THE CEC 2.14.805 (3).2.x.4.101 (894)

10 AL ROOT INSESS MASS IR BRAT IN ACCORDANCY OF THIS WANT SCHARES CHARGES DESCRIPTS
11 PROVINCE MASS MASS IR BRAT IN ACCORDANCY OF THIS WANT SHAPE ROWNED THE PROVINCE PROVINCE OF THIS CHARGE AND SHALL CONCOUNT OF THIS FOR THIS PROVINCE AND SHALL CONCOUNT OF THIS PROVINCE AND SHALL CONCOU | PRE SECTION REGIS ALL CODING JEST SPUNS SHALL BE IN ACCORDMENT WITH TABLES "72 4(7) AN "72 4(7)"

• PRE SECTION REGIS ALL AUTRES SPUNS SHALL BE IN ACCORDMENT, WITH TABLES REGIS.(1)() THE PROFESS - 800 > 1(9)

• ACCORDING TO SECTION AREAS 41, AUTRES AND COLUMN JOSS SHALL BEAN

MET 1 1/7 ON WOOD OR METIN, AND METIN JOSS SHALL BEAN

METIN JOSS SHALL SHALL AND METIN JOSS SHALL BEAN

METIN JOSS SHALL S (3) COLLAN TRES MAIN OF ALL MODES FOR MET 27 THE MILES OFFERWARD BY TABLE 800,51 COLLAN TRES — 2 × 4 O MY AT ALL MODES AND AS RECOUNTS BY TABLE 800,51 SML USE 7 × 10 O MF ANTENS WALES OFFERWARD MODES FOR REACHING MODES. UMLISS MOKED DIMLRINSE. SIED DIE DRIJTE COLODE LUMERE IS WIACCEPTA. Rafter – 7 % ib 16° o.C. Umless noted dimediese diety aft die ib To 14%, arrots, etw. Umless noted dimediese L MORACES MART (2) ? 1 4 MARILD BY 168 MARTS AS "CL. CHROCKLY FROM 129 NO DOTTON
SET REVAL MEDICE MARTS S-3" AND LONGER MASS RE MARCH MARTS MART (1) OF MARCH MARTS AND MARK MARTS MART (1) OF MARCH MARTS MART (1) OF MARCH MARK (1) OF MARK (1) OF MARCH MARK (1) OF MARCH MARK (1) OF MARCH MARK (1) OF MARK (1) OF MARCH MARK (1) OF MARK (1 USE (2) 2 X 6 HOGS AT RAPTER WITH (2) 2 X 4 BHACES AT 6, MAJ. SPACING ZILBIG JOSIS. QUI RI ALI RAFILIS USBIC RBOXX, VALLITS, EIC, DAE SAY ARCIE TAMA RAFIER SEY. CELBIG JOSIS. L BRACED LOADS ANST CO TO FOLMEN ROM. WHITE BRACES TO PARTICIONS/BEAUS OR MAN, DY (2) 2 K & HOUS ON TO DIFFERENCE. SUID OR DUFFER SOUND CHINESE SOUNDCEPTABLE. TO THE STAND NATT BE SOUDERN AUTOM WHE NO DIS DANCE-SHIP LIST OF SINGLE FAMILY RESIDENCE

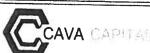
A-1

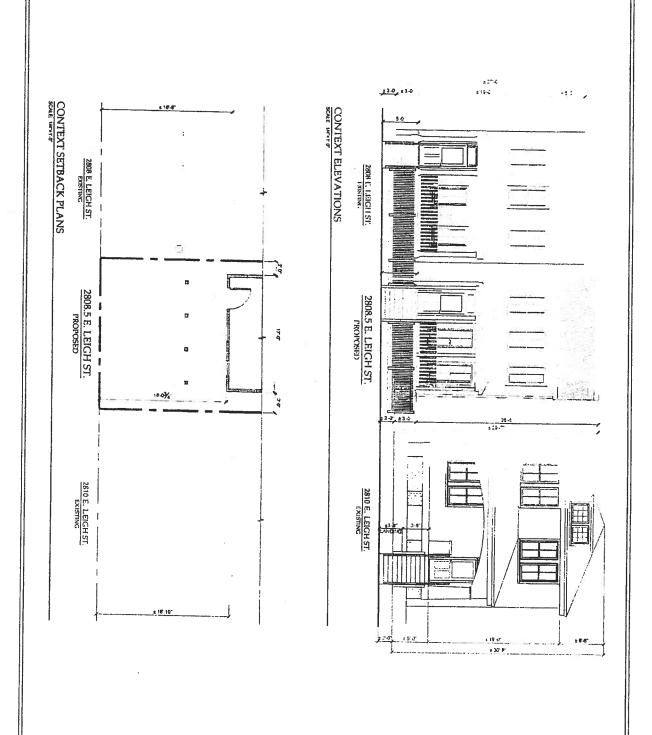
ACT STELL OR OTHER APPROVED WATERWAS AND MO OPDIONESS WITO CARRACT AND FROM THE CARRACT WATERWAS AND AND OPDIONESS WITO CARRACT AND OPPOWERS WITO CARRACT AND OPPOWERS WATER AND OPPOWERS AND AND CARRACT ON COLLEGE.

LICH B. 10 B. RE S. X 7-1/5, X 2/1915ST WICES

) ANTO SELVINOS — PRE PARTO SELVINOS SPICETO IS TO BE BLAZICIARO WOOD PARELS MANUFACTURED BY INTERNATIONAL BARBEER REDARCTOCY

2808.5 E LEIGH STREET RICHMOND, VA 23223

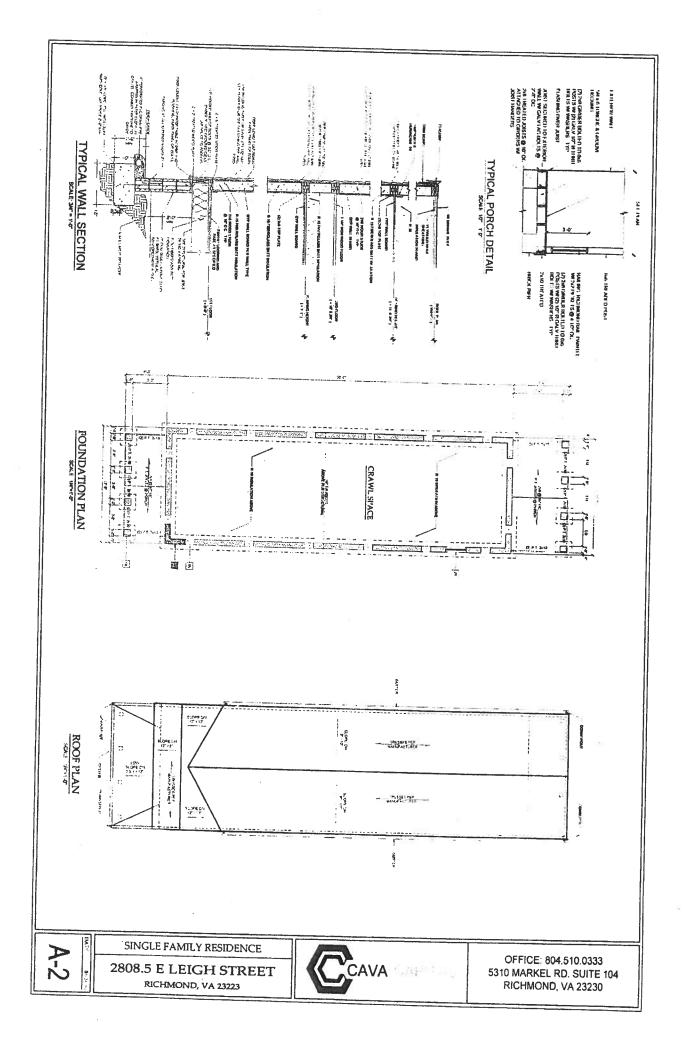





SINGLE FAMILY RESIDENCE

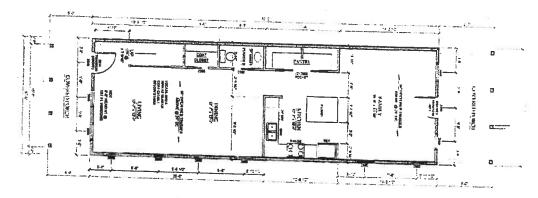
2808.5 E LEIGH STREET RICHMOND, VA 23223



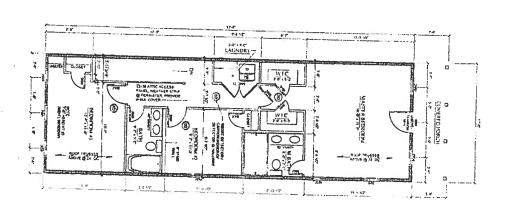




FIRST FLOOR PLAN



SECOND FLOOR PLAN



A-3

SINGLE FAMILY RESIDENCE

2808.5 E LEIGH STREET RICHMOND, VA 23223



REAR ELEVATION FRONT ELEVATION LEFT SIDE ELEVATION RIGHT SIDE ELEVATION SINGLE FAMILY RESIDENCE OFFICE 804.510.0333 5310 MARKEL RD. SUITE 104 2808.5 E LEIGH STREET RICHMOND, VA 23223 RICHMOND, VA 23230

Purchaser: Cava Capital

Current Owners: Lucille H. Webb & Jean C. Williams

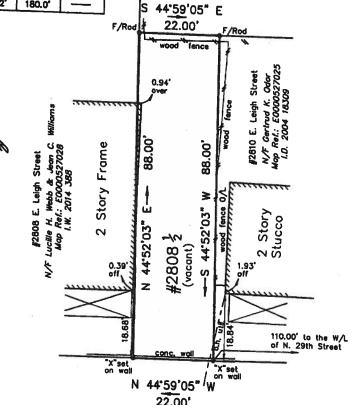
Note: Bearings protracted from Cit Baseline sheet 9 SE.

Map Ref.: E0000527027 I.W. 2014 388


Note: Vertical datum per Dept. of Public Works Sewer Utility Map.

	The state of the s			
	2808	2808%	2810	
GROUND	163.2'	165.4	168.1	
FINISHED FLOOR	187.6'	168.9'	172.4'	
ROOF	193.9'	192.4'	196.6'	
WINDOW (low)	169.7	169.5'		
WINDOW (high)	180.2'	180.0		

#610 North 29th Street N/F Nancy J. & Thomas R. Willis, Jr. Map Ref.: E0000527019 I.O. 2007 20514



E. LEIGH STREET



Survey and Plat of The Property Known as #2808 1/2 E. Leigh Street in the City of Richmond, VA

upon odjobiling promises other than shown hereon. This PLAT WAS MADE WITHOUT THE BENEFIT OF A TITLE SURVEY OR REPORT.

FLOOD INSURANCE NOTE: By graphics plotting only, this property is in ZONE X of the Flood Insurance Rate Map, Community Panel No. 5101290041E effective date of 07/16/14 Exact designations can only be determined by an Elevation Certificate. Based on the above information, this property IS NOT in a Special Flood Hazard Area.



Edwards, Kretz, Lohr & Associates, PLLC

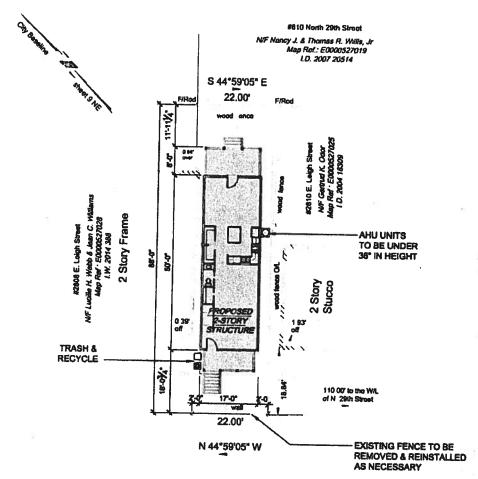
Land Surveyors-Planners

Virginia-North Carolina

1900 Byrd Avenue, Suite 103 Richmond, Virginia, 23230 Phone (804) 573–9565 Fax (804) 673-9990

Scale: 1"=20' Drawn: TCJ Job: 1575-15

Date: 11/24/15 Revised: 04/05/16 Checked: JAL

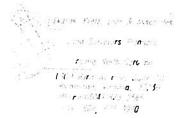


E. LEIGH STREET

The Property Known as #2808 1/2 E. Leigh Street in the City of Richmond, VA

This is to certify this on 11/23/16 I made an accurate bold sarvey of the premises shown horsen from that all emprovements and searners known or visible are shown hereon, that there are no enconcentres by the propriements either from adjoining premises or from soldest premises either from adjoining premises or from soldest premises own adjoining premises does not not be soon the propriement of the propriements of the soldest premises of the soldest premises

FLOOD INSURANCE NOTE. By graphics plotting only, this property is in ZONE X of the Flood Insurance Rate Map. Community Panel No. 5101290041E effective date of 07/16/14 Exact designations can only be determined by an Elevation Cardificate. Based on the above Information, this property IS NOT in a Special Flood Hazard Area.



Scale: 1"=20" Drawn: TCJ Job: 1575-15

Dale: 11/24/15 Checked: JAL