

Richmond City Bike Share UDC – Stations and Locations

June 09, 2016



What is Bike Sharing?





What is Bike Sharing?

- Think of it as bike transit
- Stations with bikes for quickly access
- Used for short trips, usually "utility" not recreational use (errands, meetings, commuting)
- Link to bus transit first and last mile solution
- Not bike rental high turnover, short trips
- Middle mode too far to walk, too short to drive
- Fee based with a variety of fee structures available
- No-cost or low-cost for short trips with a pass
- Web and smart phone app with real-time info
















- Modular stations can be scaled up/down
- Some will be solar, some grid-tied
- Several bolts to keep equipment in place, but not permanent installations
- Phase II expansion <u>may</u> use a limited number of solar canopies





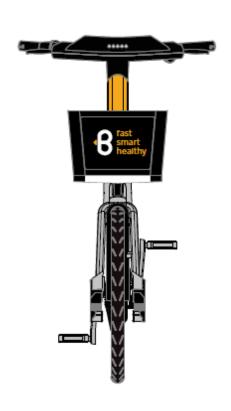






Richmond Bike Share Branding





elev 🕭 tion



Richmond Bike Share Branding







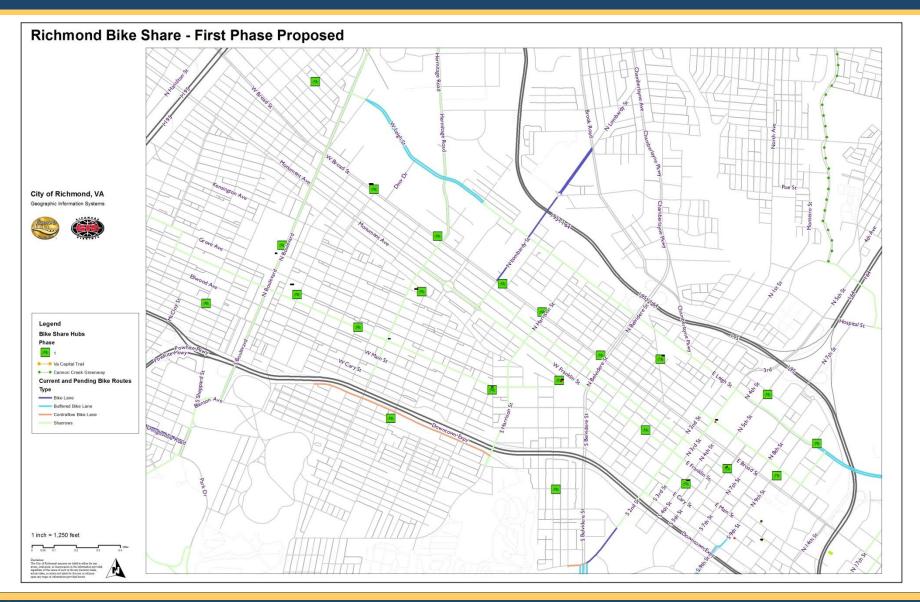


Key features of Bewegen's user app

- Unlock a bike with a mobile device
- Check the status of bikes and docks in real time
- Track ride time and get an alert before the free period expires
- View previous ride routes and times
- Access user profile
- View and modify account information
- Check billing information
- View full system map with integrated points of interest
- View metrics such as distance traveled, money saved, etc
- Share accomplishments with other users
- Contact customer service



Service Area Map – Phase I



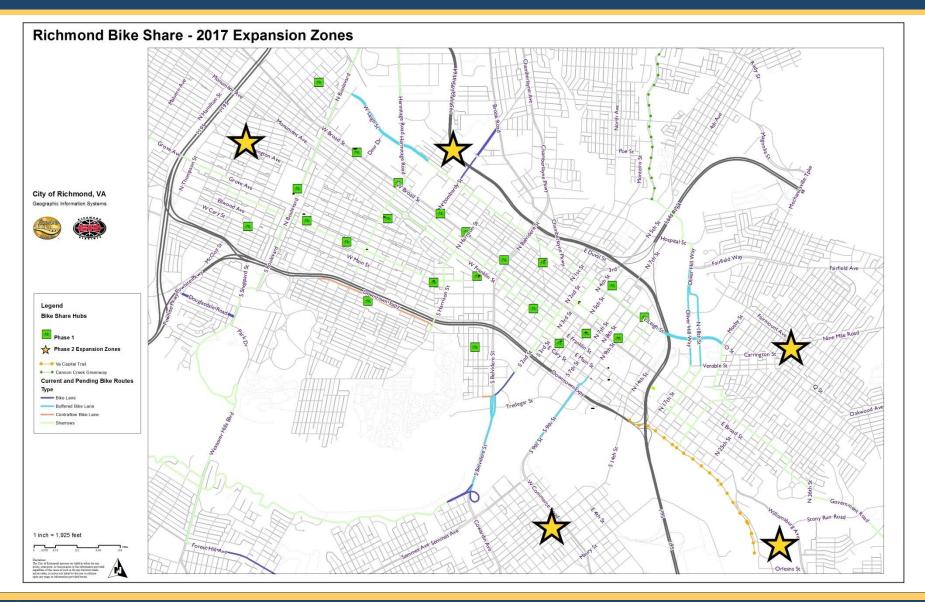


How are Station Locations Selected

- Many factors must be considered in establishing the service area and specific station sites
 - Mixed-use, commercial, and institutional areas are priority
 - Maximum1/2 mile between stations (1/4 mile walking distance to/from a station)
 - Greater station density in locations with heavy activity
 - Spatial constraints sidewalks, utilities, curb ramps, etc.
 - Electrical connections and/or solar exposure
 - Topography Spring 2017 Phase II will introduce pedelec bikes and expand into areas with greater hills
 - BRT co-location or proximity
 - Bewegen staff led site-specific planning of stations



Service Area Map – Phase II (Spring 2017)





Project Overview

- Budget and Funding Source
 - Phase I − \$1.34M
 - \$1,064,000 CMAQ funds, \$280,000 city funds
 - Phase II \$1.9M for expansion and upgrade to pedelec (electric pedal-assist bicycles)
 - All CMAQ funds

- Schedule
 - Phase I launch fall 2016
 - Phase II expansion 2017

