

Commission of Architectural Review Submission Application

City of Richmond, Room 510 - City Hall 900 East Broad Street, Richmond, Virginia 23219 PHONE: (804) 646-6335 FAX: (804) 646-5789

12 COPIES OF SUPPORTING DOCUMENTATION ARE REQUIRED FOR PROCESSING YOUR SUBMISSION	
LOCATION OF WORK: 3317 Monument	Ave DATE: 3/12/16
OWNER'S NAME: Anne M. Griev AND ADDRESS: 3317 Monument A CITY, STATE AND ZIPCODE: R'MOND VA	TEL NO.: <u>804.303-5080</u> Ave EMAIL: <u>annegrier</u> 33 6 - 23221 gmail.co
ARCHITECT/CONTRACTOR'S NAME:	TEL. NO.:
AND ADDRESS:	EMAIL:
CITY, STATE AND ZIPCODE:	
Would you like to receive your staff report via email? Yes	No
REQUEST FOR CONCEPTUAL REVIEW	
I hereby request Conceptual Review under the provisions of Chapter 114, Article IX, Division 4, Section 114-930.6(d) of the Richmond City Code for the proposal outlined below in accordance with materials accompanying this application. I understand that conceptual review is advisory only.	
APPLICATION FOR CERTIFICATE OF APPROPRIATENESS	
I hereby make application for the issuance of a certificate under the provisions of Chapter 114, Article IX, Division 4 (Old and Historic Districts) of the Richmond City Code for the proposal outlined below in accordance with plans and specifications accompanying this application.	
DETAILED DESCRIPTION OF PROPOSED WORK (Required): STATE HOW THE DESIGN REVIEW GUIDELINES INFORM THE DESIGN OF THE WORK PROPOSED. (Include additional sheets of description if necessary, and 12 copies of artwork helpful in describing the project. The 12 copies are not required if the project is being reviewed for an administrative approval. See instruction sheet for requirements.)	
See attached.	
Signature of Owner or Authorized Agent: X Anne M. GRIER. Name of Owner or Authorized Agent (please print legibly): Anne M. GRIER.	
(Space below for staff use only)	
Received by Commission Secretary	APPLICATION NO.
DATE	SCHEDULED FOR

Note: CAR reviews all applications on a case-by-case basis.

City of Richmond Commission of Architectural Review Application for Site Improvement: Patio and Walkway 3317 Monument Avenue Description of Proposed Work

I respectfully submit an application to add a small patio and walkway to the rear of my property. The proposed patio will be located at the bottom of my existing porch steps with a walkway leading to the parking space off the rear alley.

The proposed patio is approximately 11'x 20' and will be constructed using Luck Stone Travertine Paving, color "Noche". This material is visually compatible with the stucco siding on the house addition.

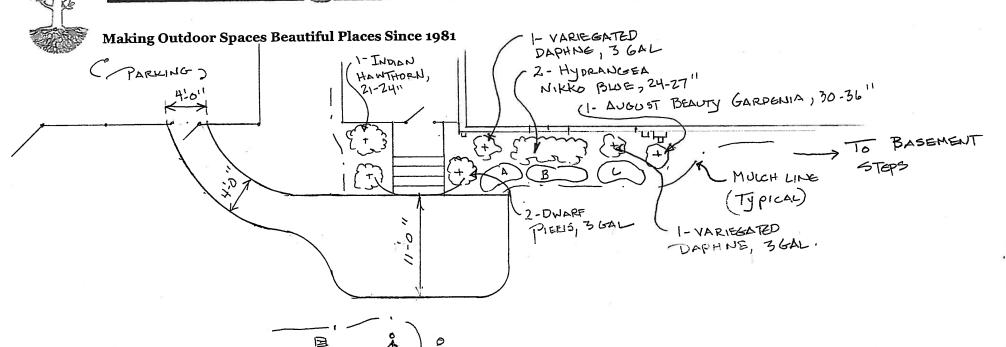
Nancy Dransfield

OF VA, INC

EXISTING.

- EXISTING Drains

TREE



· MORTAR EDGE FROM BELOW TO HELP HOLD PAVERS IN PLACE,

· FINISH ELEVATION OF PATIO 15 THE BOTTOM TREAD, ELIMINATE THE BOTTOM RISER, BACK FILL AROUND TITE NEW PATIO SURFACE. GRADE TO EXISTING DRAING

C EXISTING FENCE

A = 7- GLOBE AMARANTH

B = 6 - LANTANA (12-18" TALL AT

(VYIAUTAM

C = 7 - DWARF ZINNIA

P.O. Box 15582 • Richmond, Virginia 23227-5582 (804) 512-4010 cell

Email: n.dransfield@verizon.net www.landscape-design-expert.com

SCALE: 1:10-01

MARCH 1, 2016

Noce tumbled French pattern set 176 SF



Product specifications

Product Spec Sheet (/site/charles_luck/Spec_Sheets/No_Spec_Sheet_Message.pdf)

Noce travertine is lightly tumbled on all sides and can be installed without a joint between the flagstone pieces. French pattern set is 176 SF.

Weight: 3135lb

Finish: Tumbled

Packaging: Sold by the crate in a mix of different sizes or approximately 176 SF.

Stock is available at these locations

(http://www.luckstonecenter.com/Noce_FS_swatch.jpg)

Related Products >



(/products/lvory-travertinepattern/lvory-Travertinetumbled-French-patternset)

Ivory Travertine tumbled French pattern set (/products/Ivorytravertinepattern/Ivory-

Travertine-tumbled-French-pattern-set)



(/products/Roman-Blend/Roman-Blendtumbled-French-patternset-176-SF)

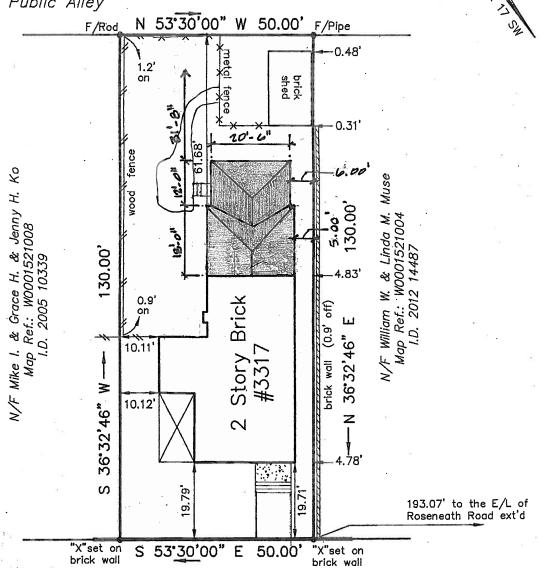
Roman Blend tumbled French pattern set 176 SF (/products/Roman-Blend/Roman-Blendtumbled-Frenchpattern-set-176-SF) Purchaser: Anne Maslin Grier

Current Owners: Thimmoji R. & Girija Nagaraja Map Ref.: W0001521007

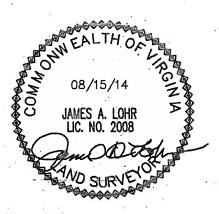
I.D. 2007 25837

Note: Bearings protracted from City Baseline sheet 17 SW.

15' ± Public Alley



MONUMENT AVENUE



Survey and Plat of The Property Known as #3317 Monument Avenue in the City of Richmond,

This is to certify that an 08/15/14 I made an accurate field survey of the premises shown hereon that all improvements and easements known or visible are shown hereon, that there are no encroachments by improvements either from adjoining premises or from subject premises upon adjoining premises other than shown hereon. THIS PLAT WAS MADE WITHOUT THE BENEFIT OF A TITLE SURVEY OR REPORT.

FLOOD INSURANCE NOTE: By graphics plotting only, this property is in ZONE_X of the Flood Insurance Rate Map, Community Panel No. 5101290028D effective date of 04/02/09 Exact designations can only be determined by an Elevation Certificate. Based on the above information, this property IS NOT in a Special Flood Hazard Area.



Fax (804) 673-9990 Scale: 1"=25'

Date: 08/18/14 Checked: JAL Drawn: TCJ Job: 1281-14