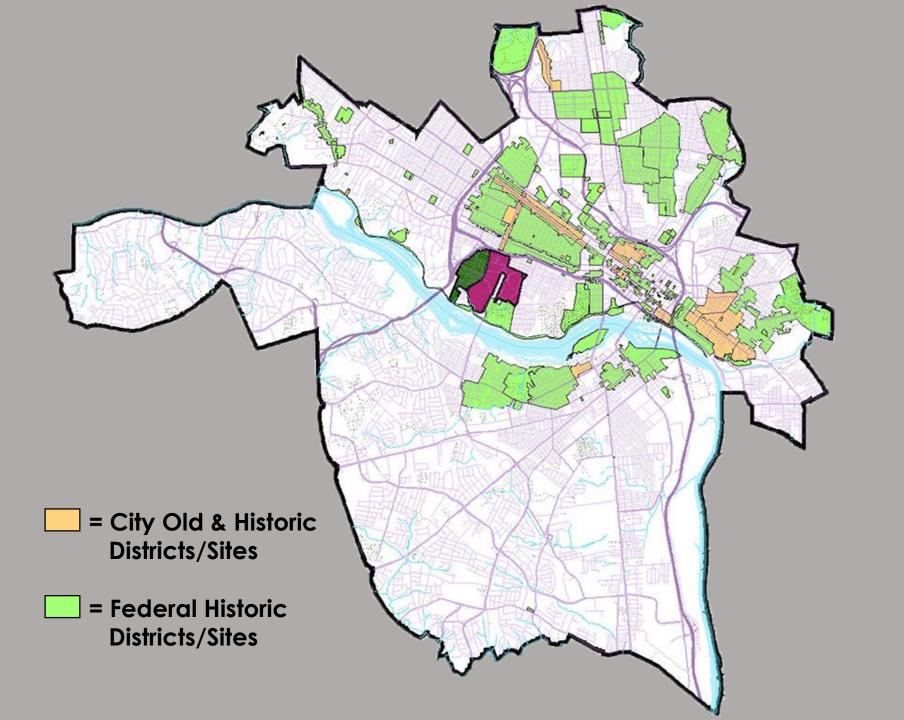
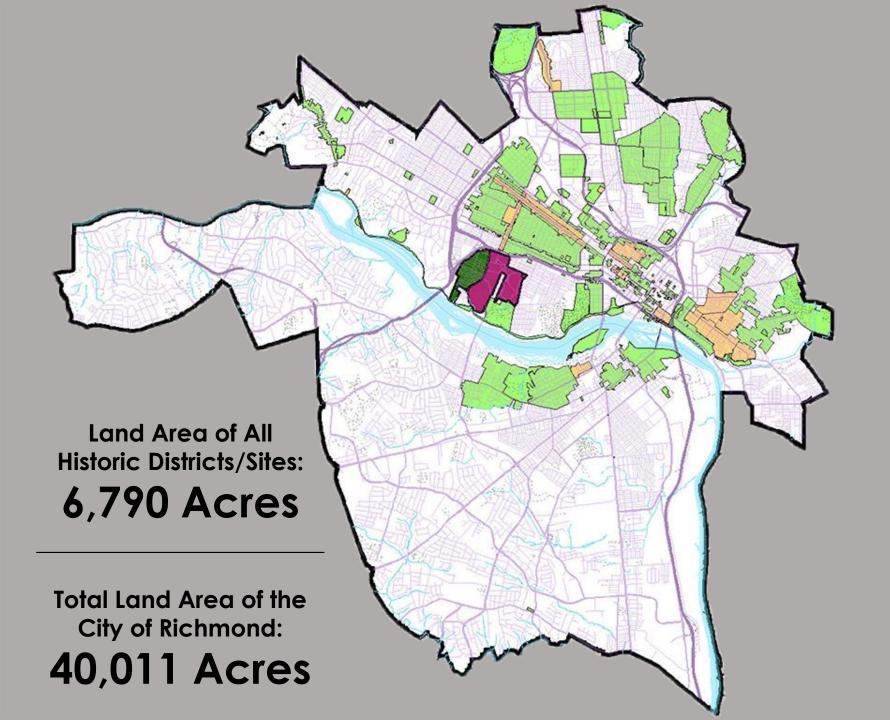


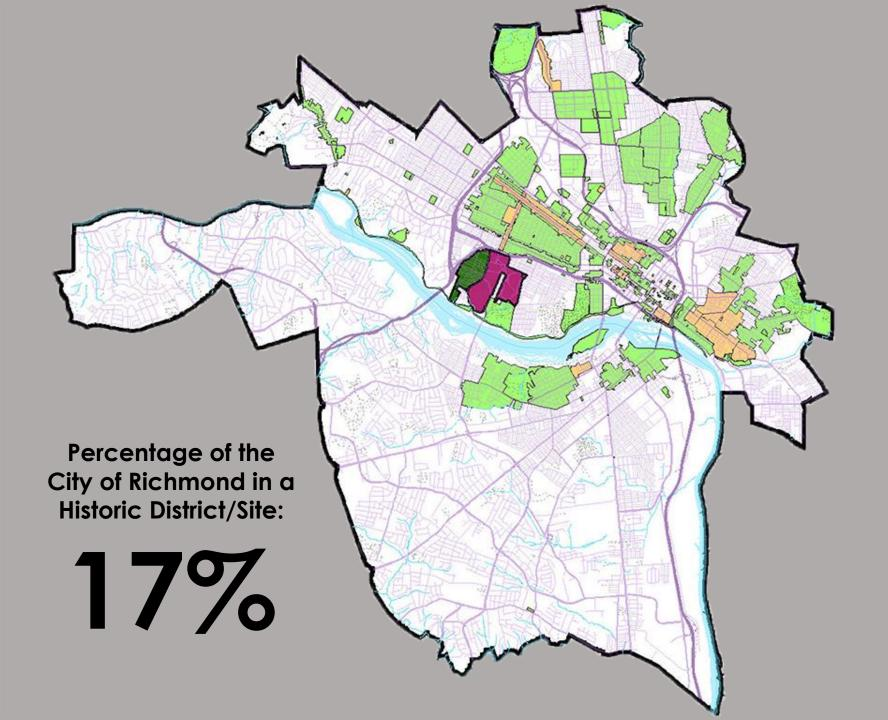
- William Byrd Park +
- Carillon Neighborhood +
 - Byrd Park Court =


642 Acres of Historic Land











Unbuilt master plan for a park, possibly for New Reservoir Park / William Byrd Park, circa 1873. William Byrd Park Map

General View of Park Features

Map detailing
the highlights
and features of
modern-day
William Byrd Park.







Area around Boat Lake, circa 1897.



Southern terminus of Boulevard, circa 1920.



William Byrd Park Comfort Station / Clubhouse, now known as the Round House, circa 1914.




A few pastimes from William Byrd Park's history:

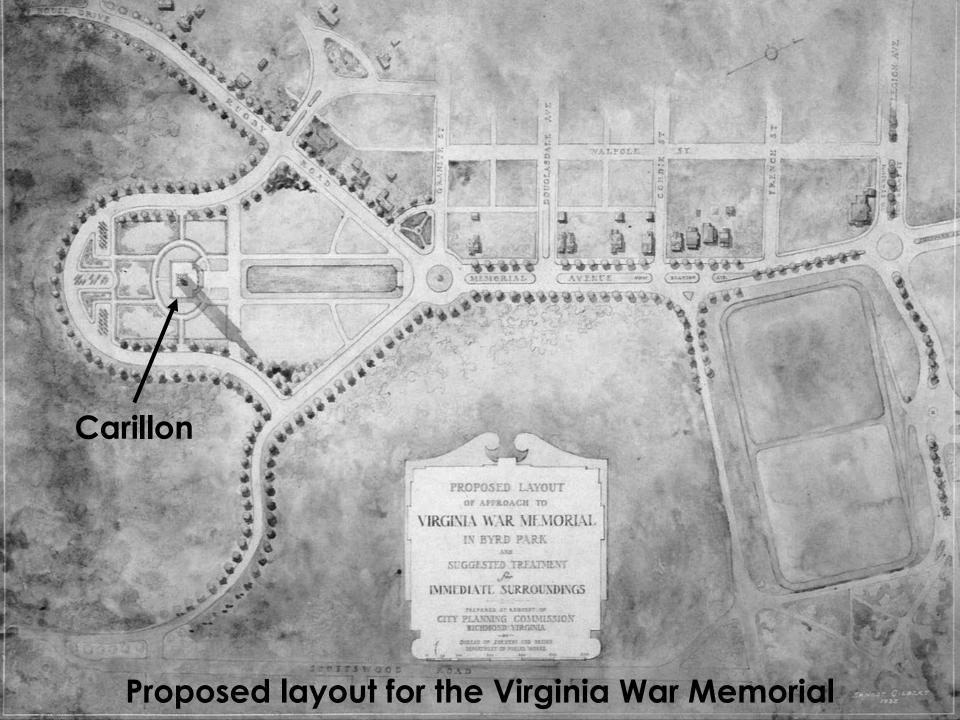
Left: Baseball game.

Bottom Left: Sledding on the reservoir embankments.

Bottom Right: Fishing in Swan Lake.











Walkways around Dogwood Dell, built during the 1930s.



Walkways around Sheilds Lake, built during the 1930s.



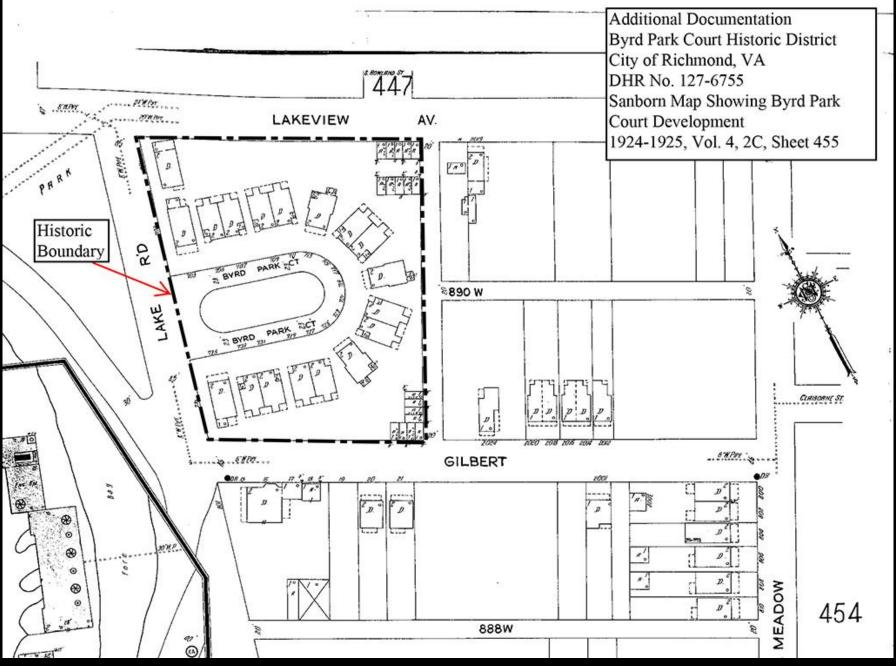
Dogwood Dell Amphitheatre, circa 1957.



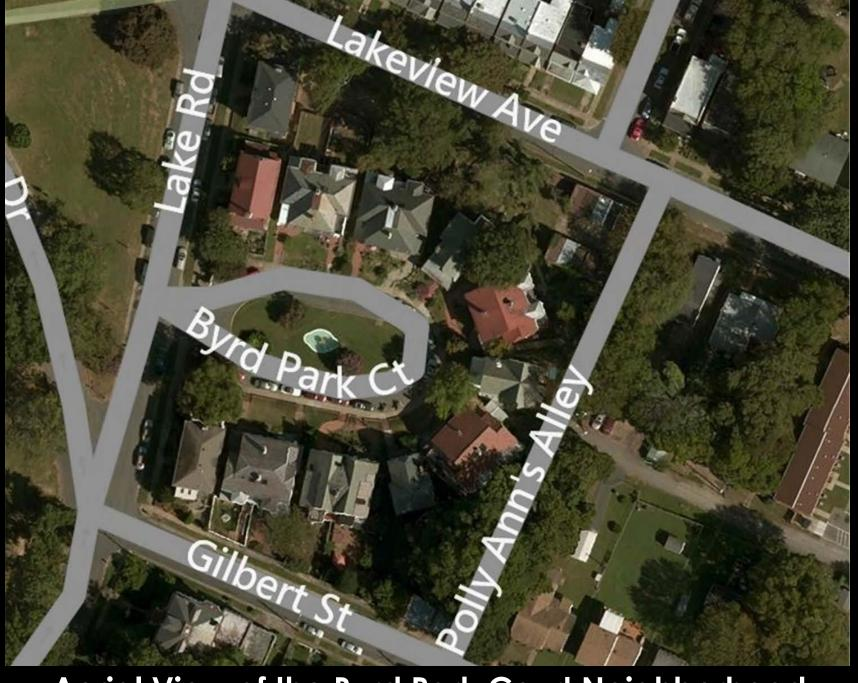
William Byrd Park, facing north, circa 1934.



Construction of the Downtown Expressway during the 1970s.



Map of Byrd Park Court Historic District



Aerial View of the Byrd Park Court Neighborhood









Photos of the Byrd Park Court Neighborhood









Photos of the Byrd Park Court Neighborhood




Plans for the William Byrd Parkway, an early development in the Carillon Neighborhood, circa 1924.



Aerial view facing north of Byrd Park, the Carillon, and some initial large manor homes of the Carillon Neighborhood, circa 1934.

BUILD BEAUTIFUL ENTRANCE TO WILLIAM BYRD PARKWAY



One side of the new entrance to William Byrd Parkway, nearing completion, showing R. E. Hotze (left) and Field Wilbon, officers of the company, caught on an inspection trip over the premises, where every modern improvement is being installed before the first house is started. The top of the gateway will be surmounted by an eagle and the crest of William Byrd. The tent in the background is the company's field office. A similar gateway is located on the other side of the street, which is parked in the center with a beautiful bed of shrubbery. The Parkway Realty Corporation are constructing sewers, light, gas and other improvement work under specifications and inspection furnished by the city.

Construction of the gateway entrance to the Carillon Neighborhood, circa 1924.









Photos of the Carillon Neighborhood



Photos of the Carillon Neighborhood