Architectural and Visual Characterization Of the James at River Bend Project Area

Agenda

- Review of Project Scope
- Project Location
- Previously Recorded Historic Properties
- Historical/Architectural Development of the Project Area
- Viewshed Analysis

Project Scope

Purpose

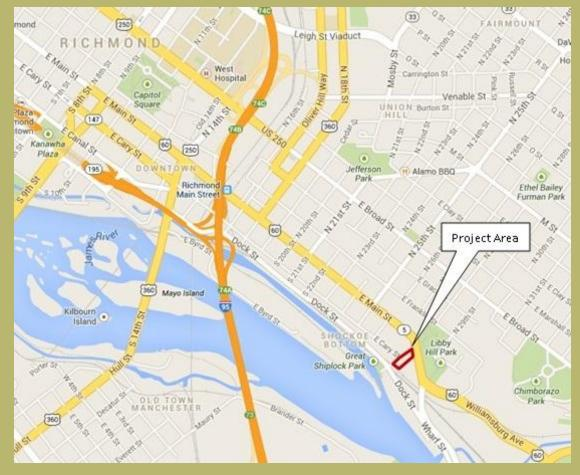
- Planning Level Study
- Identify Architectural Character and Developmental Precedent in the Project Area
- Assess and Characterize the Viewshed from Libby Hill Park (Past and Present)

Methods

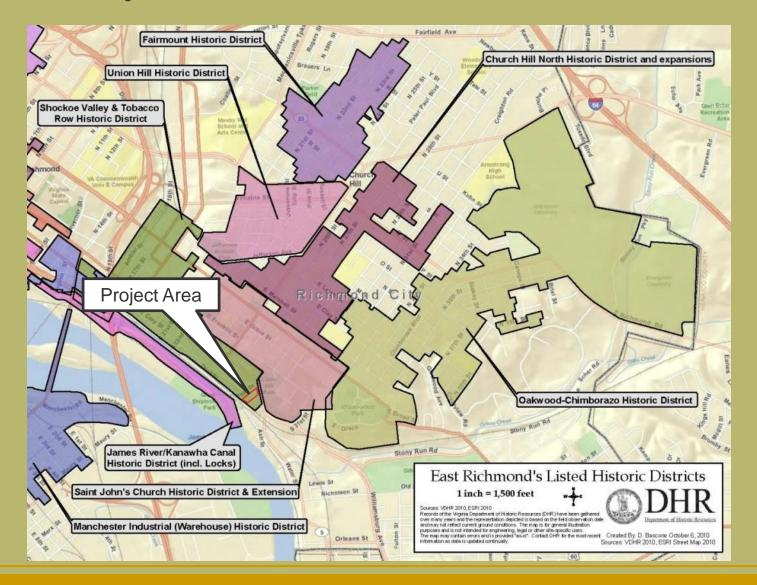
- Site Visit
- Literature Review of Existing Historical Data
- Archival Research

Project Location

- Shockoe Bottom
- East side of Pear
 Street between East
 Main Street and
 Cary Street



Previously Recorded Historic Resources

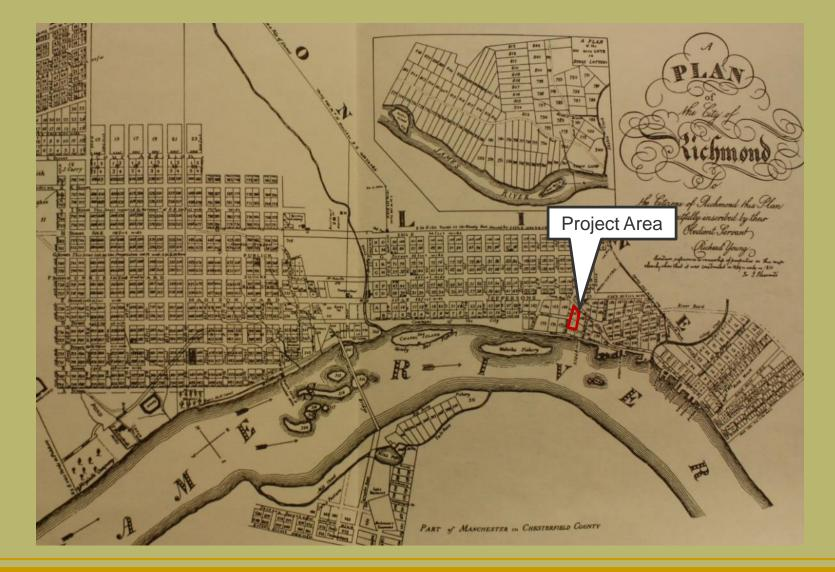


Developmental History

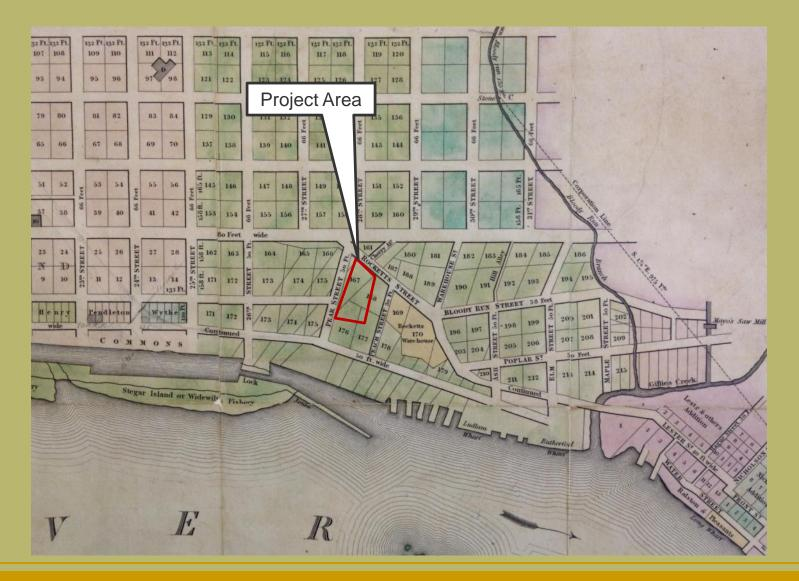
Eighteenth Century



Early Nineteenth Century



Mid Nineteenth Century




Mid Nineteenth Century



- Industrial/Commercial Growth
- High-density
- Large Buildings
- Residential Shift





Twentieth Century

- Continued Industrial/Commercial Growth
- Tobacco Row Develops
- Larger Buildings
- Additional Infrastructure








Architectural Characterization Summary




Viewshed Characterization

Eighteenth Century

The View that Named the City




Early Nineteenth Century



East and South

- Less Developed
- Pastoral
 - River Bend

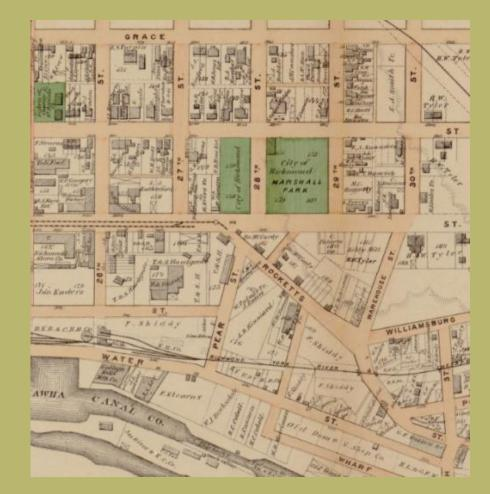


West


- Densely Developed
- Urban

Marshall Park

- Established 1851
- One of three City Parks or "squares"
- Initially called "Eastern Square", later changed to Marshall Square/Park
- Likely Undeveloped or Improved
- Later yet changed to "Libby Hill Park"




Mid Nineteenth Century (South/East)



- Open Vista
- Lower Density
- Bend in River
- Rockett's Port
 - Small Buildings

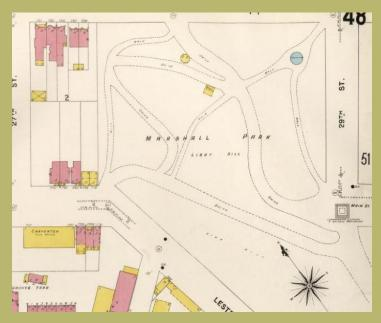
Mid Nineteenth Century (West)

- Urban
- Increasing Growth and Density
- Industrial Waterfront and Canal
- Large Buildings



Libby Hill Park (Late Nineteenth Century)

- Redesigned in 1886
- City Beautiful
- Monuments
- Driveway and walkways
- Landscaping








Libby Hill Park

"From its summit may be obtained a magnificent panoramic view of the city and surrounding country, while at its foot, sweeping South and West in a wide and graceful 'bend,' flows the historic James river"



Early Twentieth Century (South/East)






- Open View Increasingly Developed
- Growth of Industry in Manchester Across River
- Rockett's Port Declined
- Fulton Gas Works

Early Twentieth Century (West)

- Larger Growth and Development
- Tobacco Row Dominant
- Industrial Character







Present Day (South/East)



Present Day (West)





Visual Characterization Summary

South/East





Questions