## PROPOSED SITE PLAN DOCUMENTS



**PROPOSED** 

## BUILDING ADDITION AND PICKUP 2.0 IMPROVEMENTS

REFERENCES AND CONTACTS

PARTIAL TOPOGRAPHIC SURVEY:
BOHLER

12825 WORLD CATE DRIVE

12825 WORLDGATE DRI'SUITE 700
HERNDON, VA 20170
DATED: 12/02/2022
VAC220064.00
ELEVATIONS: NAD88

◆GEOTECHNICAL ENGINEERING REPORT:

"REPORT OF SUBSURFACE EXPLORATION
AND GEOTECHNICAL ENGINEERING
ANALYSIS, WALMART STORE #2821
BUILDING ADDITION"

ECS MID-ATLANTIC, LLC
804 PROFESSIONAL PLACE WEST
CHESAPEAKE, VA 23320
DATED: 09/23/2022
ECS PROJECT NO.: 03:14079

◆ HAZMAT REPORT:

"LIMITED HAZARDOUS MATERIALS SURVEY
REPORT, WALMART SITE #2821, 2410
SHEILA LANE, RICHMOND, VIRGINIA 23225"
ECS MID-ATLANTIC, LLC
804 PROFESSIONAL PLACE WEST
CHESAPEAKE, VA 23320
DATED: 08/03/2022
ECS PROJECT NO.: 47:14978-A

◆PHASE I ENVIRONMENTAL REPORT:
"PHASE I ENVIRONMENTAL SITE
ASSESSMENT REPORT, WALMART, 2401
SHEILA LANE AND 2410 SHEILA LANE,
RICHMOND, VIRGINIA 23225"
ECS MID-ATLANTIC, LLC
804 PROFESSIONAL PLACE WEST
CHESAPEAKE, VA 23320
DATED: 08/17/2022
ECS PROJECT NO.: 47:14978

◆ARCHITECTURAL PLAN: LK ARCHITECTURE 345 N RIVERVIEW ST WICHITA, KS 67203

GOVERNING AGENCIES

◆ CITY OF RICHMOND

PLANNING AND PUBLIC WORKS

900 E BROAD ST, SUITE 700

RICHMOND, VA 23219

DEPARTMENT OF PLANNING &
DEVELOPMENT REVIEW
CONTACT: RICHARD L. SAUNDERS III
PLANNER, LAND USE ADMINISTRATION
DIVISION
SECRETARY TO THE CITY PLANNING

\* THE ABOVE REFERENCED DOCUMENTS ARE INCORPORATED BY REFERENCE AS PART OF THESE PLANS, HOWEVER, BOHLER ENGINEERING DOES NOT CERTIFY THE ACCURACY OF

THE WORK REFERENCED OR DERIVED FROM THESE

EMAIL: RICHARD.SAUNDERS@RVA.GOV

CITY OF RICHMOND, VIRGINIA

PHONE: (804) 646-5648

EROSION CONTROL QUANTITIES
(FOR BOND PURPOSES ONLY)

PRELIMINARY LAND DISTURBANCE
TOTAL LAND DISTURBANCE
TOTAL LAND DISTURBANCE

TEMPORARY SEEDING
SAFETY FENCE
SILT FENCE
INLET PROTECTION
CONSTR. ENTRANCE & WASH RACK

STORM DRAINAGE QUANTITIES

8" HP STORM PIPE
12" HP STORM PIPE
12" HP STORM PIPE
18" HP STORM PIPE
115.58 LF

LOCATION OF SITE
STORE #2821-277
2410 SHEILA LN
RICHMOND, VIRGINIA 23225
PID: C0030177056



LOCATION MAP

SCALE: 1" = 1,000'
Copyright 2021 MICROSOFT CORPORATION

WAL-MART REAL ESTATE BUSINESS TRUST
BENTONVILLE APKANSAS 72712

479- 204-3156 **ENGINEER** 

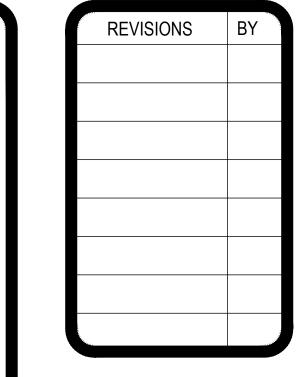
BOHLER 9100 ARBORETUM PARKWAY SUITE 140 RICHMOND, VA 23236 BRIAN MILLER P.E.

SHEET INDEX		
SHEET TITLE	SHEET NUMBERS	
COVER SHEET	C-1	
GENERAL NOTES	C-2	
GENERAL NOTES AND LEGEND	C-3	
ALTA/NSPS LAND TITLE SURVEY	C-4	
PICKUP STRIPING AND SIGNAGE EXHIBIT	C-5	
DEMOLITION AND SITE PLAN	C-6	
GRADING AND UTILITY PLAN	C-7	
EROSION AND SEDIMENT CONTROL PLAN	C-8	
EROSION AND SEDIMENT CONTROL NOTES	C-9	
EROSION AND SEDIMENT CONTROL DETAILS	C-10	
STORMWATER MANAGEMENT PLAN	C-11A - C-11B	
CONSTRUCTION DETAILS	C-12 - C-13	
SPECIFICATIONS SHEET	C-14 - C-15	

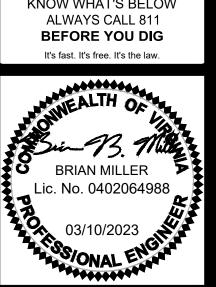
	SITE NOTES:
ZONING:	R-2 - RESIDENTIAL
MAP REFERENCE:	PID: C0030177056
OWNER:	WAL-MART REAL ESTATE BUSINESS TRUST
PROJECT SUMMARY:	BUILDING ADDITION AND PICKUP 2.0 IMPROVEMENTS
EXISTING USE:	COMMERCIAL
PROPOSED USE:	COMMERCIAL
ACREAGE:	27.89 AC
BUILDINGS:	1
STORIES:	1
SQUARE FEET:	EXISTING BUILDING = ±236,430 SF PROPOSED BUILDING EXPANSION = ±7,200 TOTAL = ±243,630 SF
HEIGHT:	±30'
PARKING SPACES REQUIRED:	1 SPACE PER 300 GFA = 812 SPACES
PARKING SPACES PROVIDED:	1034 SPACES PROVIDED, A PARKING WAIVER WILL NOT BE REQUIRED.
REQUIRED PERMITS:	LAND DISTURBANCE PERMIT

SWM SITE INFORMATION		
LATITUDE:	37.5324°N	
LONGITUDE:	-77.5320°W	
VAHU6 WATERSHED CODE:	JM86	
RECEIVING CHANNEL:	JAMES RIVER	
EXISTING ON-SITE IMPERVIOUS COVER:	19,366 SF (0.44 AC)	
PROPOSED ON-SITE IMPERVIOUS COVER:	19,397 SF (0.44 AC)	
TOTAL RPA IMPACT:	0 SF	
TOTAL LAND DISTURBANCE:	19,680 SF (0.45 AC)	
WATER QUALITY REQ.	NOT APPLICABLE - SITE LOCATED OUTSIDE OF CPBA & LESS THAN 1 ACRE	
CURRENT APPROVED PLANS	PROJECT #: 116199028 - 05/05/2010	










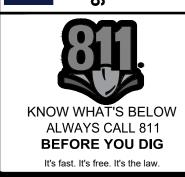



PERCENTER #2821-277 10 SHEILA LN, CHMOND, VIRGINIA 23225 AL-MART STORES, INC.





TITLE NOTES:

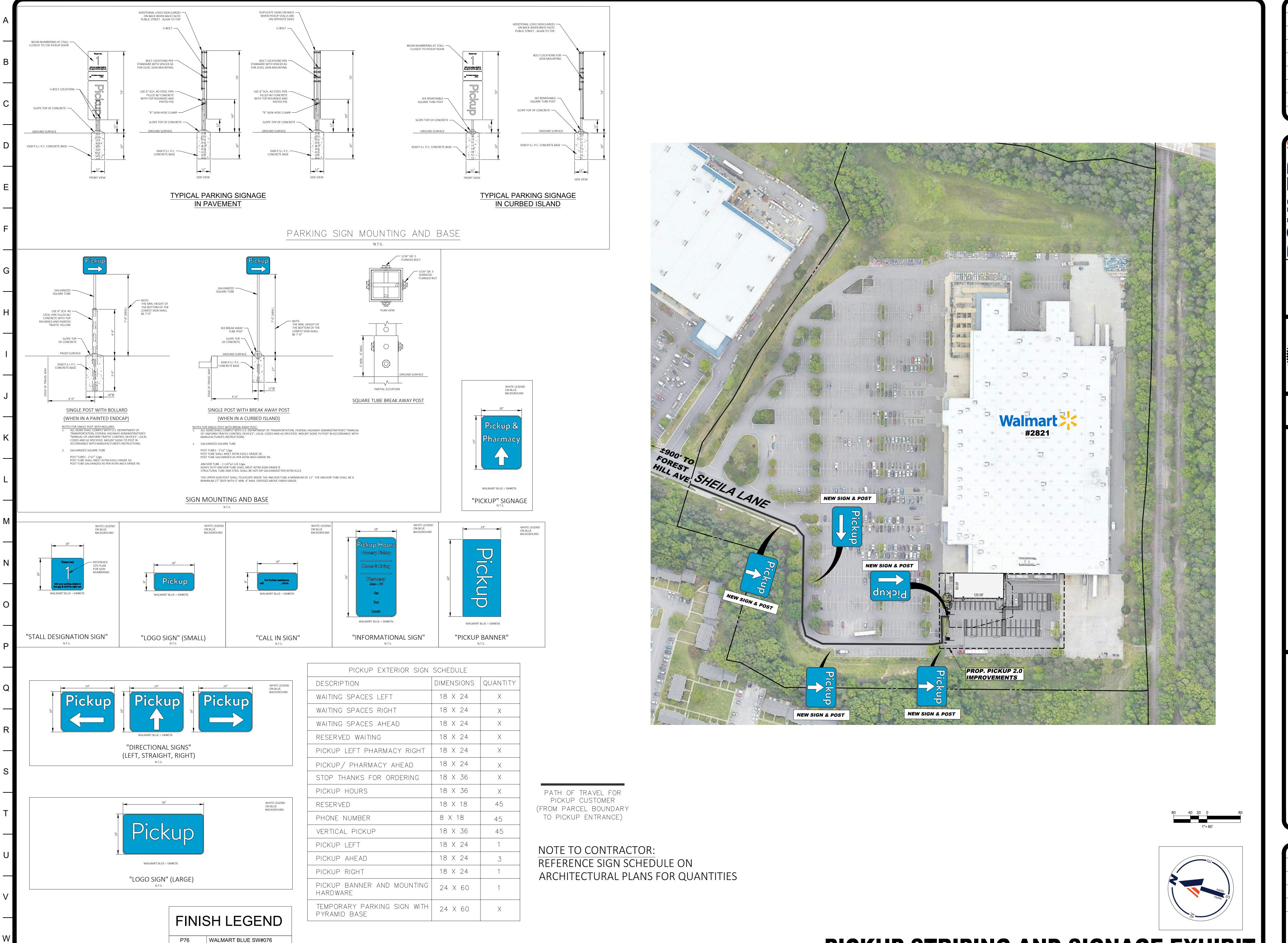





**FOR PERMIT** 




03/10/2023 **SCALE** AS NOTED JOB No. VAC220064 CNDS SHEET



SAFETY YELLOW

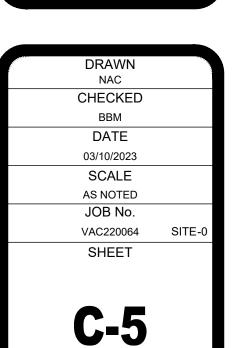


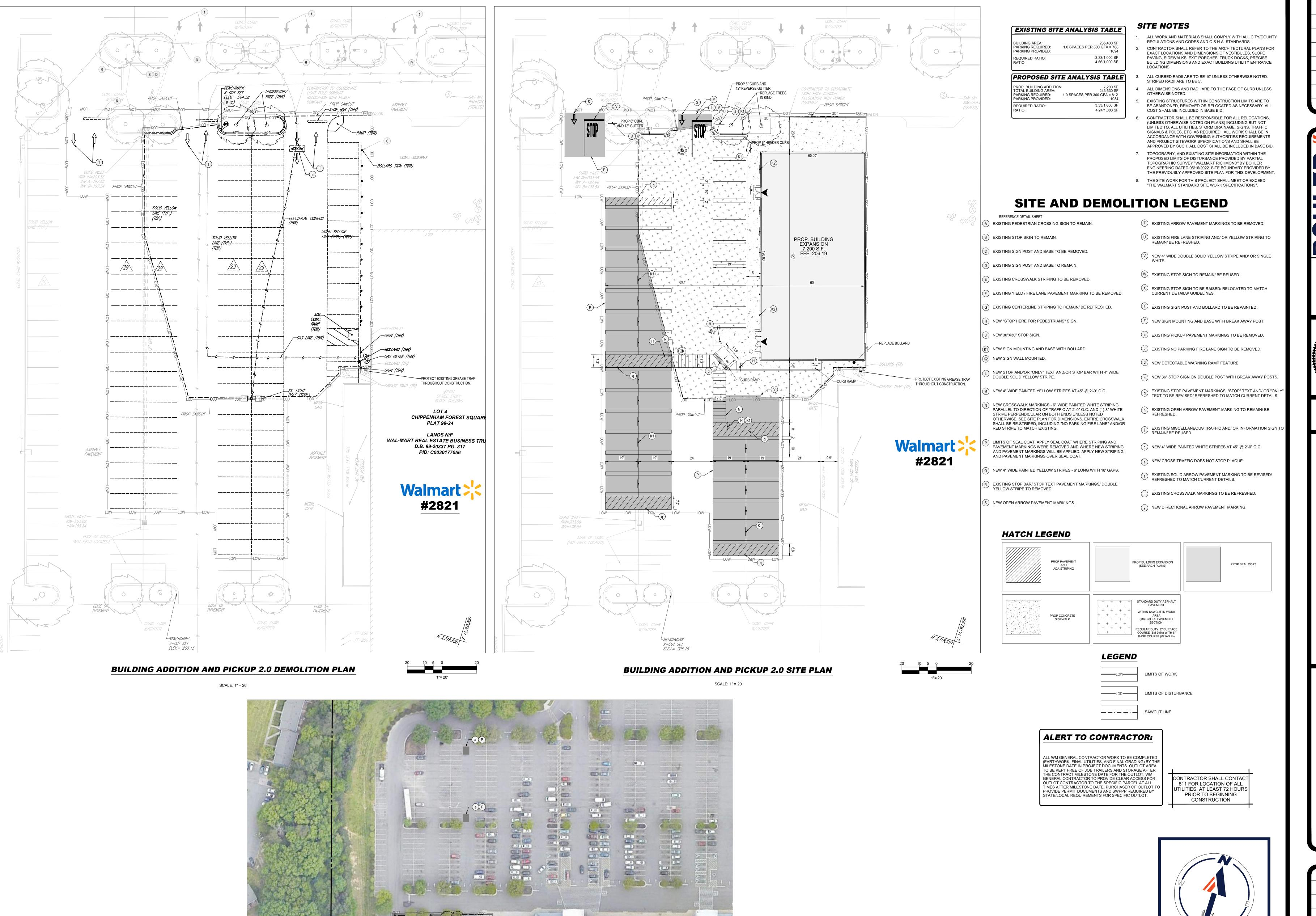
**ALWAYS CALL 811** 



**FOR PERMIT** 







**BUILDING FRONTAGE ROAD DEMO/SITE PLAN** 

PETUM PKWY, SUITE 140
IOND, VIRGINIA 23236
one: (804) 893-8200
hlerEngineering.com

9100 ARBORETUM PK RICHMOND, VIRG Phone: (804)

KNOW WHAT'S BELOW ALWAYS CALL 811 BEFORE YOU DIG It's fast. It's free. It's the law.

BRIAN MILLER
Lic. No. 0402064988

03/10/2023

FOR PERMIT

CENTER #2821-277 HEILA LN, OND, VIRGINIA 23225

2410 SHEILA LN RICHMOND, VII WAL-MART ST



DRAWN
NAC
CHECKED
BBM
DATE
03/10/2023
SCALE
AS NOTED
JOB No.
VAC220064 SITE-0
SHEET

**C-6** 

DEMOLITION AND SITE PLAN