AN ORDINANCE No. 2023-093

To authorize the special use of the properties known as 2100 Newbourne Street, 2102 Newbourne Street, and 2104 Newbourne Street for the purpose of up to three two-family detached dwellings, upon certain terms and conditions.

Patron – Mayor Stoney (By Request)

Approved as to form and legality by the City Attorney

PUBLIC HEARING: APRIL 10 2023 AT 6 P.M.

WHEREAS, the owner of the properties known as 2100 Newbourne Street, 2102 Newbourne Street, and 2104 Newbourne Street, which are situated in a R-5 Single-Family Residential District, desires to use such properties for the purpose of up to three two-family attached dwellings, which use, among other things, is not currently allowed by section 30-410.1 of the Code of the City of Richmond (2020), as amended; and

WHEREAS, in accordance with section 17.11 of the Charter of the City of Richmond (2020), as amended, it has been made to appear that, if granted subject to the terms and conditions set forth in this ordinance, the special use granted by this ordinance will not be detrimental to the safety, health, morals and general welfare of the community involved, will not tend to create

AYES:	9	NOES:	0	ABSTAIN:	
ADOPTED:	APR 10 2023	REJECTED:		STRICKEN:	

congestion in streets, roads, alleys and other public ways and places in the area involved, will not create hazards from fire, panic or other dangers, will not tend to overcrowding of land and cause an undue concentration of population, will not adversely affect or interfere with public or private schools, parks, playgrounds, water supplies, sewage disposal, transportation or other public requirements, conveniences and improvements, and will not interfere with adequate light and air; and

WHEREAS, (i) the City Planning Commission has conducted a public hearing to investigate the circumstances and conditions upon which the Council is empowered to authorize such use, (ii) the City Planning Commission has reported to the Council the results of such public hearing and investigation and its recommendations with respect thereto, and (iii) the Council has conducted a public hearing on this ordinance at which the person in interest and all other persons have had an opportunity to be heard;

NOW, THEREFORE,

THE CITY OF RICHMOND HEREBY ORDAINS:

§ 1. **Finding.** Pursuant to section 30-1050.1 of the Code of the City of Richmond (2020), as amended, the Council hereby finds that the special use set forth in and subject to the terms and conditions of this ordinance will not (i) be detrimental to the safety, health, morals and general welfare of the community involved, (ii) tend to create congestion in streets, roads, alleys and other public ways and places in the area involved, (iii) create hazards from fire, panic or other dangers, (iv) tend to overcrowding of land and cause an undue concentration of population, (v) adversely affect or interfere with public or private schools, parks, playgrounds, water supplies, sewage disposal, transportation or other public requirements, conveniences and improvements, or (vi) interfere with adequate light and air.

§ 2. Grant of Special Use Permit.

- Subject to the terms and conditions set forth in this ordinance, the properties known (a) as 2100 Newbourne Street, 2102 Newbourne Street, and 2104 Newbourne Street and identified as Tax Parcel Nos. E012-0286/032, E012-0286/031, and E012-0286/030, respectively, in the 2023 records of the City Assessor, being more particularly shown on a survey entitled "Plat Showing Physical Improvements of Lots 30-32, Block 23, Woodville Subdivision for Cava Capital LLC., City of Richmond, Virginia," prepared by Townes, and dated January 24, 2022, a copy of which is attached to and made a part of this ordinance, hereinafter referred to as "the Property," is hereby permitted to be used for the purpose of up to three two-family detached dwellings, hereinafter referred to as "the Special Use," substantially as shown on the plans entitled "2100, 2102, & 2104 Newbourne Street, Special Use Permit Request, City of Richmond, Virginia," prepared by Townes, dated January 24, 2022, and last revised November 2, 2022, "Cava Companies, Proposed Dwelling at 2100 & 2102 Newbourne St," prepared by Pinnacle Design, and dated February 11, 2022, and "Cava Companies, Proposed Dwelling at 2104 Newbourne St," prepared by Pinnacle Design, and dated December 8, 2022, hereinafter referred to, collectively, as "the Plans," copies of which are attached to and made a part of this ordinance.
- (b) The adoption of this ordinance shall constitute the issuance of a special use permit for the Property. The special use permit shall inure to the benefit of the owner or owners of the fee simple title to the Property as of the date on which this ordinance is adopted and their successors in fee simple title, all of which are hereinafter referred to as "the Owner." The conditions contained in this ordinance shall be binding on the Owner.
- § 3. **Special Terms and Conditions.** This special use permit is conditioned on the following special terms and conditions:

- (a) The Special Use of the Property shall be as up to three two-family detached dwellings, substantially as shown on the Plans.
- (b) No less than one off-street parking space per dwelling shall be provided on the Property, substantially as shown on the Plans.
- (c) The height of the Special Use shall not exceed two stories, substantially as shown on the Plans.
- (d) All building materials, elevations, and site improvements, including landscaping and sidewalks located on the Property, shall be substantially as shown on the Plans. A different siding color shall be used for each dwelling.
- (e) All mechanical equipment, including heating, ventilation, and air conditioning units, serving the Properties shall be located or screened so as not to be visible from any public right-of-way.
- § 4. **Supplemental Terms and Conditions.** This special use permit is conditioned on the following supplemental terms and conditions:
- (a) All required final grading and drainage plans, together with all easements made necessary by such plans, must be approved by the Director of Public Utilities prior to the issuance of the building permit.
- (b) Storm or surface water shall not be allowed to accumulate on the land. The Owner, at its sole cost and expense, shall provide and maintain at all times adequate facilities for the drainage of storm or surface water from the Property so as not to adversely affect or damage any other property or public streets and the use thereof.

- (c) Facilities for the collection of refuse shall be provided in accordance with the requirements of the Director of Public Works. Such facilities shall be located or screened so as not to be visible from adjacent properties and public streets.
- (d) Any encroachments existing, proposed on the Plans or contemplated in the future shall require separate authorization and shall be subject to the applicable provisions of the Code of the City of Richmond (2020), as amended, and all future amendments to such laws.
- (e) In all other respects, the use of the Property shall be in accordance with the applicable underlying zoning regulations.
- § 5. **General Terms and Conditions.** This special use permit is conditioned on the following general terms and conditions:
- (a) No permit implementing this special use permit shall be approved until satisfactory evidence has been presented to the Zoning Administrator that any delinquent real estate taxes applicable to the Property have been paid.
- (b) The Owner shall be bound by, shall observe and shall comply with all other laws, ordinances, rules and regulations applicable to the Property, except as otherwise expressly provided in this ordinance.
- (c) Words and phrases used in this ordinance shall be interpreted to have the meanings ascribed to them by section 30-1220 of the Code of the City of Richmond (2020), as amended, unless the context clearly indicates that a different meaning is intended.
- (d) Notwithstanding any other provision of law, this special use permit is being approved due, in part, to the mitigating effects of each and every condition attached hereto; consequently, if any portion of this ordinance is determined to be invalid for any reason by a final,

non-appealable order of any Virginia or federal court of competent jurisdiction, the invalidity shall cause the entire ordinance to be void and of no further effect from the effective date of such order.

of sections 30-1050.7 through 30-1050.11 of the Code of the City of Richmond (2020), as

The privileges granted by this ordinance may be revoked pursuant to the provisions

amended, and all future amendments to such laws. Failure to comply with the terms and conditions

of this ordinance shall constitute a violation of section 30-1080 of the Code of the City of

Richmond (2020), as amended, and all future amendments to such law, or any other applicable

laws or regulations.

(e)

(f) When the privileges granted by this ordinance terminate and the special use permit

granted hereby becomes null and void, whether as a result of the Owner relinquishing this special

use permit in a writing addressed to the Director of Planning and Development Review or

otherwise, use of the Property shall be governed thereafter by the zoning regulations prescribed

for the district in which the Property is then situated.

§ 6. **Implementation.** The Commissioner of Buildings is authorized to issue a building

permit substantially in accordance with the Plans for the Special Use subject to the terms and

conditions set forth in this ordinance. An application for the building permit shall be made within

730 calendar days following the date on which this ordinance becomes effective. If either the

application for the building permit is not made within the time period stated in the previous

sentence or the building permit terminates under any provision of the Virginia Statewide Building

Code, this ordinance and the special use permit granted hereby shall terminate and become null

and void.

§ 7. **Effective Date.** This ordinance shall be in force and effect upon adoption.

A TRUE COPY:

TESTE

)- *[*L

City Clerk



City of Richmond

RECEIVED

By City Attorney's Office at 11:36 am, Mar 09, 2023

By CAO Office at 11:23 am, Feb 21, 2023

2023-073

900 East Broad Street 2nd Floor of City Hall Richmond, VA 23219 www.rva.gov

Item Request File Number: PRE.2022.0708

O & R Request

DATE: February 14, 2023 **EDITION:1**

TO: The Honorable Members of City Council

THROUGH: The Honorable Levar M. Stoney, Mayor (Mayor, by Request)

(This is no way reflects a recommendation on behalf of the Mayor.)

THROUGH: J.E. Lincoln Saunders, Chief Administrative Officer

THROUGH: Sharon L. Ebert, Deputy Chief Administrative Officer for Economic

Development and Planning

FROM: Kevin J. Vonck, Director, Department of Planning and Development Review

RE: To authorize the special use of the property known as 2100, 2102, 2104 Newbourne Street for the purpose of up to three two-family detached dwellings, upon certain terms and conditions.

ORD. OR RES. No.

PURPOSE: To authorize the special use of the property known as 2100, 2102, 2104 Newbourne Street for the purpose of up to three two-family detached dwellings, upon certain terms and conditions.

REASON: The applicant is requesting a Special Use Permit which would allow for three (3) two-family dwellings within an R-5 Residential (Single-Family) zoning district. The proposed use does not meet the requirements within the R-5 District for permitted principal uses, lot area and lot width, front and side yards. A Special Use Permit is therefore required.

RECOMMENDATION: In accordance with the requirements of the City Charter and the Zoning Ordinance, the City Planning Commission will review this request and make a recommendation to City Council.

BACKGROUND: The property is located in the Fairfield neighborhood on Newbourne Street, between North 23rd and North 21st Streets. The property is currently 2 unimproved parcels and one improved parcel of roughly 3,600 sq. ft. (0.289 acre) of land. The application is for three (3) front-to-back two-family dwellings.

File Number: PRE.2022.0708

The City's Richmond 300 Master Plan designates a future land use for the subject property as Neighborhood Mixed-Use. This designation is defined as a "Existing or new highly-walkable urban neighborhoods that are predominantly residential with a small, but critical, percentage of parcels providing retail, office, personal service, and institutional uses."

Primary Uses: Single-family houses, accessory dwelling units, duplexes, small multi-family buildings (typically 3-10 units), and open space.

Secondary Uses: Large multifamily buildings (10+units), retail/office/personal service, institutional, cultural, and government.

The current zoning for this property is R-5 Residential (Single-Family). Properties to the north are within the R-5 zone, properties to the west, south, and east are zoned R-53. The surrounding land uses include primarily residential with multi-family located immediately adjacent to the subject property and primarily single-family dwellings found within the greater neighborhood. Fairfield Court is located to the east.

FISCAL IMPACT / COST: The Department of Planning and Development Review does not anticipate any impact to the City's budget for this or future fiscal years.

FISCAL IMPLICATIONS: Staff time for processing the request; preparation of draft ordinance; and publishing, mailing and posting of public notices.

BUDGET AMENDMENT NECESSARY: No

REVENUE TO CITY: \$300 application fee

DESIRED EFFECTIVE DATE: Upon adoption

REQUESTED INTRODUCTION DATE: March 13, 2023

CITY COUNCIL PUBLIC HEARING DATE: April 10, 2023

REQUESTED AGENDA: Consent

RECOMMENDED COUNCIL COMMITTEE: None

CONSIDERATION BY OTHER GOVERNMENTAL ENTITIES: City Planning Commission

April 3, 2023

AFFECTED AGENCIES: Office of Chief Administrative Officer

Law Department (for review of draft ordinance)

RELATIONSHIP TO EXISTING ORD. OR RES.: None

REQUIRED CHANGES TO WORK PROGRAM(S): None

ATTACHMENTS: Draft Ordinance, Application Form, Applicant's Report, Plans, Survey, Map

STAFF: Ray Roakes, Planner, Land Use Administration (Room 511) 804-646 5467



Application for SPECIAL USE PERMIT

Department of Planning and Development Review
Land Use Administration Division
900 E. Broad Street, Room 511
Richmond, Virginia 23219
(804) 646-6304
http://www.richmondgov.com/

Application is hereby submitted for: (check one) special use permit, new		
special use permit, new special use permit, plan amendment		
special use permit, text only amendment		
Special use permit, text only amendment		
Project Name/Location		
Property Address: 2100, 2102, 2104 Newbourne Street		Date: 3/11/2022
Tax Map #: E012-2860/032 - /030 Fee: \$300		
Total area of affected site in acres: 0.283		
(See page 6 for fee schedule, please make check payable to the "City o	f Richmond")	
Zoning		
Current Zoning: R-5		
Existing Use: 2 vacant parcels, 1 single-family detached		
Existing 656.		
Proposed Use (Please include a detailed description of the proposed use in the required Construction of three (3) two-family detached dwellings	l applicant's report)	
Existing Use: Two (2) vacant parcels, one (1) single-family detached dwelling		
<u> </u>		
Is this property subject to any previous land use cases?		
Yes No		
If Yes, please list the Ordinance Number:		
Applicant/Contact Person: Will Gillette / Mark Baker		
Company: Baker Development Resources		
Mailing Address: 530 East Main Street, Suite 730		
City: Richmond	State: VA	Zip Code: <u>23219</u>
Telephone: _(<u>804</u>) <u>874-6275</u>	Fax: _())
Email: markbaker@bakerdevelopmentresources.com		
Property Owner: Cava Capital IIc		
If Business Entity, name and title of authorized signee: Ama	anda Schwartz; Construc	ction Coordinator
(The person or persons executing or attesting the execution of this Appli	cation on behalf of th	e Company certifies that he or
she has or have been duly authorized and empowered to so execute or a	ttest.)	
Mailing Address: 5310 Markel Road, #104		
City: Richmond	State: VA	Zip Code: 23230
Telephone: (804)510-0464	Fax: _())
Email: construction@cavacompanies.com	. 3/(/	·
al with		
Property Owner Signature: <u>Inauli Boh</u>	3	
The names addresses telephone purchase and signatures of "	f the property and	univad Diagon atta-la-al-litia d
The names, addresses, telephone numbers and signatures of all owners o	i the property are req	juirea. Piease attach additional

sheets as needed. If a legal representative signs for a property owner, please attach an executed power of attorney. **Faxed or photocopied signatures will not be accepted. NOTE:** Please attach the required plans, checklist, and a check for the application fee (see Filing Procedures for special use permits)

APPLICANT'S REPORT

January 25, 2022

Special Use Permit Request 2109 Newbourne Street, Richmond, Virginia Map Reference Number: E012-0313/006

Submitted to: City of Richmond

Department of Planning and Development Review

Land Use Administration 900 East Broad Street, Suite 511 Richmond, Virginia 23219

Submitted by: Baker Development Resources

530 East Main Street, Suite 730 Richmond, Virginia 23219

Introduction

The property owner is requesting a special use permit (the "SUP") for 2109 Newbourne Street (the "Property"). The SUP would authorize the construction of three (3) new, two-family detached dwellings, on the currently vacant Property, which do not conform to the underlying R-5 Single-Family Residential district zoning requirements applicable to the Property.

Existing Conditions

SITE DESCRIPTION AND EXISTING LAND USE

The Property is located on the south side of Newbourne Street between N 21st and N 23rd Streets and consists of three lots from Block 23 of the original Woodville Subdivision. The Property is referenced by the City Assessor as tax parcel E012-0313/006, is roughly 90' wide by 140' in depth, contains approximately 12,600 square feet of lot area, and is vacant. Access is provided by means of an east-west alley located to the rear of the Property.



Properties along Newbourne Street are developed with a range of residential uses. Single-family dwellings in the area are a mixture of one- and two-story structures. To the west, immediately adjacent to the Property, lies a ten unit, "garden-style", apartment complex. Further east along Newbourne Street lies the Fairfield Court housing development which is managed by the Richmond Redevelopment and Housing Authority.

EXISTING ZONING

The Property and those to the north and west are zoned R-5 Single-Family Residential. Properties to the east and south lie within an R-53 Multifamily Residential district.

MASTER PLAN DESIGNATION

The Richmond 300 Master Plan (the "Master Plan") suggests "Residential" use for the Property. This future land use designation allows for a variety of housing types that are consistent with the scale, density, and design of what exists in the vicinity. This designation also encourages developments that reinforce a gridded street pattern to increase connectivity. Two-family dwellings ("duplexes") are contemplated as a secondary use in the Residential future land use designation (p. 54).

In addition to the Property-specific guidance offered by the Vision and Core Concepts chapter, there are a number of other goals elsewhere within the Master Plan that support this request:

- Page 109 (Equitable Transportation Chapter), Objective 6.1 to "Increase the number of residents and jobs at Nodes and along enhanced transit corridors in a land development pattern that prioritizes multi-modal transportation options."
 - b. Develop housing at all income levels in and near Nodes and along major corridors (see strategies Goal 14).
- Page 136 (Diverse Economy Chapter), Objective 11.1 to "Increase the areas of appropriately zoned land near various transportation modes and housing to retain, create, and attract employers."
 - o d. Encourage the development of a variety of quality housing types to house employees across the economic spectrum (see Goal 14).
- Page 150 (Inclusive Housing Chapter), Objective 14.1 to "Increase city-wide awareness of the importance of integrating housing at all income levels into every residential neighborhood so every household has housing choice throughout the city."
- Page 152 (Inclusive Housing Chapter) (see map on p. 153), Objective 14.4 to "Increase the number of mixed-income communities along enhanced transit corridors."
- Page 152 (Inclusive Housing Chapter) (see map on p. 153), Objective 14.5 to "Encourage
 more housing types throughout the city and greater density along enhanced transit
 corridors and at Nodes (shown in Figure 38 [p.153]) by amending the Zoning
 Ordinance. "
 - o e) Allow the development of middle housing (2- to 4- unit buildings) by-right within 1/2 mile of high-frequency transit stops.
- Page 155 (Inclusive Housing Chapter), Objective 14.8 to "Develop inclusionary and equitable housing options for our gentrifying neighborhoods to prevent involuntary displacement."
- Page 159 (Thriving Environment Chapter) Objective 15.1 to "Reduce air pollution related to transportation."

- a. Increase the number of Richmonders living in a development pattern that encourages density and reduces dependency on single-occupancy vehicles (see Goal 1, Goal 8, Goal 14).
- Page 86 (High-Quality Places Chapter), Objective 1.4, to "maintain and improve primarily residential areas by increasing their linkages to...corridors...and maintaining high-quality design standards"
- Page 100 (High Quality Places Chapter), Objective 4.1, to "create and preserve high-quality, distinctive, and well-designed neighborhoods and nodes throughout the City," as the request introduces thoughtfully designed new construction in a manner not otherwise assured by-right.

Proposal

PROJECT SUMMARY

The proposed development includes the construction of three two-family detached dwellings, configured as two story, front and rear units, on the vacant Property.

PURPOSE OF REQUEST

While the Property is a single legal lot of record from a zoning perspective, it includes three original subdivision lots from the Woodville Subdivision. For that reason, the Property is exceptionally large for the area. The owner would now like to split the Property into three lots and construct three two-family detached dwellings. While a range of dwellings exist within the neighborhood, including several large, multi-family developments, the R-5 district does not permit the proposed two-family use. Therefore, a SUP is required.

The proposed lot width of 30' and area are compatible with other lots in the vicinity, which range from approximately 30 feet in width to over 100 feet. Based on this historical development and lot pattern many lots in the vicinity were developed as single subdivision lots and are nonconforming with regard to lot area and lot width. That is consistent with what is being requested here.

In exchange for the SUP, the intent of this request is to ensure a high-quality infill development that is consistent with the objectives of the Master Plan. The overall project would be appropriately efficient and would be compatible with the existing development in the vicinity. The Property owner would paint the dwellings in a range of complimentary colors, to differentiate the dwellings and enliven the streetscape The quality assurances conditioned through the SUP would guarantee a higher quality development than what might otherwise be developed by right in the vicinity.

PROJECT DETAILS

The proposed two-family dwellings have been designed to be compatible with other dwellings in the area. They would be two stories in height and the building design is intended to respect the traditional building styles found in the vicinity. To remain consistent with the existing buildings in the area, the dwellings have been designed with as front and rear units which will present as single-family dwellings from the street.

The dwellings would be configured as front and rear units, with each dwelling unit occupying two floors and including approximately 1,239 Square feet of finished floor area. Entry to each unit would be provided from the first floor and accessed from private, covered front porch. Each dwelling unit would have three bedrooms and one-and-one-half baths. Bedrooms would be located on the second floor of the dwelling with an open kitchen and living area on the first floor. The dwellings will be constructed with quality building materials, including cementitious horizontal lap siding, that provide durability and consistency with other siding types found in the area. Two parking spaces, accessible from the rear alley, will be provided for each of the dwellings.

Findings of Fact

The following are factors included in Section 17.11 of the Charter and Section 30-1050.1 of the Zoning Ordinance relative to the approval of special use permits by City Council. The proposed special use permit will not:

• Be detrimental to the safety, health, morals and general welfare of the community involved.

The proposed special use permit for high-quality infill construction will not impact the safety, health, morals and general welfare of the nearby neighborhoods.

• Tend to create congestion in streets, roads, alleys and other public ways and places in the area involved.

The proposed special use permit will not result in significant traffic impacts to nearby residential neighborhoods. The negligible traffic generation related to the proposed dwellings and the proposed off-street parking will result in no congestion on streets, roads, alleys or any other public right of way.

• Create hazards from fire, panic or other dangers.

The Property will be developed in a manner consistent with the requirements of the building code and in accordance with the requirements of Fire and Emergency Services. The City's codes applicable to this development are designed to eliminate such hazards.

• Tend to overcrowding of land and cause an undue concentration of population.

The proposed special use permit will not tend to over crowd the land or create an undue concentration of population.

• Adversely affect or interfere with public or private schools, parks, playgrounds, water supplies, sewage disposal, transportation or other public requirements, conveniences and improvements.

The special use permit would not adversely affect the above referenced City services.

• Interfere with adequate light and air.

The light and air available to the subject and adjacent properties will not be affected. The proposed dwellings are of compatible massing and spacing to the existing dwellings throughout the

neighborhood. As a result, this request will not interfere with the provision of adequate light and air to the adjacent buildings.

Summary

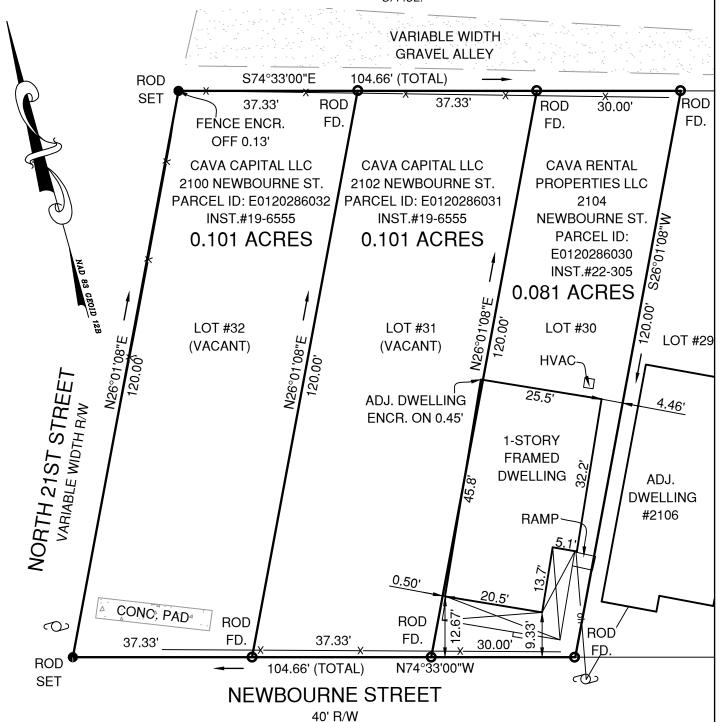
In summary we are enthusiastically seeking approval for the construction of three two-family detached dwellings. The dwellings have been thoughtfully designed in order to provide appropriate, high quality infill development. The request offers compatibility with goals contained within the City's Master Plan and would contribute to the ongoing revitalization of the neighborhood, upgrading the Property while maintaining a desirable variation in housing style and density in the vicinity and providing for continued economic diversity in housing options within the neighborhood. It will help encourage a pedestrian friendly traditional neighborhood streetscape in the vicinity. This would contribute to the vibrancy of the block though the provision of pedestrian traffic. Finally, the quality assurances conditioned through the SUP would guarantee a higher quality development than what might otherwise be developed by right in the vicinity.

THIS PROPERTY IS LOCATED IN ZONE X AS SHOWN ON THE FLOOD INSURANCE RATE MAP (FIRM), COMMUNITY PANEL # 5101290041E, EFFECTIVE DATE: JULY 16, 2014


THIS SURVEY IS SUBJECT TO ANY EASEMENT OF RECORD OR OTHER PERTINENT FACTS THAT A CURRENT TITLE REPORT MIGHT IDENTIFY. THIS SURVEY WAS PREPARED WITHOUT THE BENEFIT OF A TITLE REPORT.

THIS SURVEY WAS MADE FOR THE PURPOSE OF IDENTIFYING LEGAL BOUNDARIES AND DOES NOT PURPORT TO IDENTIFY ENVIRONMENTAL FEATURES THAT AN ENVIRONMENTAL ASSESSMENT MIGHT IDENTIFY.

REFERENCE PLAT: WOODVILLE SUBDIVISION PLAT, PREPARED BY T. CRAWFOR REDD & BROTHERS, AND RECORDED IN PLAT BOOK 8, PAGE 68 IN CITY OF RICHMOND CLERK OF COURT OFFICE.



THIS IS TO CERTIFY THAT I MADE AN ACCURATE FIELD SURVEY ON <u>DECEMBER 21, 2021</u>. ALL VISIBLE IMPROVEMENTS ARE AS SHOWN HEREON AND THAT THERE ARE NO VISIBLE ENCROACHMENTS OTHER THAN SHOWN.



PLAT SHOWING
PHYSICAL IMPROVEMENTS OF
LOTS 30-32, BLOCK 23,
WOODVILLE SUBDIVISION
FOR

CAVA CAPITAL LLC.

CITY OF RICHMOND, VIRGINIA

DATE: JANUARY 24, 2022 SCALE:1" =20'



2463 boulevard colonial heights, va 23834 telephone: 804.520.9015 facsimile: 804.520.9016 email: cctownes@townespc.com

consulting engineers, planners, and land surveyors

DRAWN BY: TSG

CHECKED BY:

CITY OF RICHMOND SUBDIVISION NOTES 2100, 2102, & 2104 SITE NEWBOURNE STREET SPECIAL USE PERMIT REQUEST CITY OF RICHMOND, VIRGINIA LOCATION MAP: 1" = 2000' APPLICANT'S NAME: CAVA CAPITAL LLC ZONING & CASE #: R-5 PLANNING COMMISSION APPROVAL DATE CITY APPROVAL 1. EROSION CONTROL 2. SEWER: 3. WATER: 4. ROAD & DRAINAGE: **REQUIRED UTILITY NOTES** EROSION AND SEDIMENT CONTROL NOTES **INDEX TO SHEETS** LATITUDE: 37.5494876 LONGITUDE: -77.4080873 RECEIVING CHANNEL / WATERS: JAMES RIVER VAHU6 WATERSHED CODE: JL01 DESCRIPTION SPECIFICATIONS OF THE LOCAL AGENCY APPLICABLE AT THE TIME OF NOTICE TO PROCEED. REVISION DATE constructed as a first step in grading and be made functional before upslope land disturbance takes place. Stabilization measures shall be COVER SHEET SITE LAYOUT SITE SUMMARY AND NOTES the overall effectiveness of the erosion control program and shall direct changes to be made if deemed necessary 1. OWNER / DEVELOPERCAVA CAPITAL LLC ON THE CUSTOMERS SIDE OF THE WATER METER. SEEDING SCHEDULE NEW ECIAL CITY (PARCEL ID'S .. . E0120286032, E0120286031, & E0120286030 DATUM FOR ALL ELEVATIONS IS NAVD88. SITE ADDRESS . 2100, 2102, & 2104 NEWBOURNE STREET ALL WORK SHALL BE DONE IN ACCORDANCE WITH THE CURRENT SANITARY SEWER SPECIFICATIONS OF THE CITY OF RICHMOND. ALL ALL CUT AND FILL SLOPES AND CHANNELSIDE SLOPES WHICH ARE NOT TO BE PAVED SHALL BE SEEDED UNTIL A GOOD R-5 (RESIDENTIAL - SINGLE FAMILY) ZONING . WORK SHALL BE SUBJECT TO INSPECTION BY CITY OF RICHMOND INSPECTORS. IT SHALL BE THE CONTRACTOR'S RESPONSIBILITY TO NOTIFY THE PROPER COUNTY OFFICIALS 48 HOURS PRIOR TO START OF WORK. A PRECONSTRUCTION MEETING BETWEEN STAND OF GRASS IS OBTAINED IN ACCORDANCE WITH THE FOLLOWING: SITE AREA . ..0.283 ACRES CONTRACTOR AND ENGINEER WILL BE MANDATORY. 6. WATER .. . PUBLIC GRADE STAKES WILL BE SET BY TOWNES P.C. COPIES OF CUT SHEETS WILL BE SENT TO THE CITY OF RICHMOND. A. 100 LBS PER 1,000 SQ. FT. GROUND LIMESTONE OR EQUIVALENT SEWER. PIPE STRENGTHS TO BE AS FOLLOWS: **PUBLIC** B. 20 LBS. OF 10-10-10 FERTILIZER OR EQUIVALENT PER 1,000 SQ. FT. A. PVC ASTM D3034, SDR - 35. 8. THIS SITE IS LOCATED WITHIN A 100-YEAR FEMA DEFINED FLOOD PLAIN ZONE X PER COMMUNITY PANEL C. VARIETIES TO BE SEEDED: B. EXCEPT AS SHOWN ON PROFILE. SPRING SEEDING: MARCH 1 THROUGH APRIL 30; SPRING OATS (2.5 LBS. PER 1,000 SQ. FT.) NUMBER 5101290041E, EFFECTIVE DATE JULY 16, 2014. ALL MANHOLES TO BE PRECAST CONCRETE SUMMER SEEDING: MAY 1 THROUGH AUGUST 1; WEEPING LOVE GRASS AT (2 OZ. PER 1,000 SQ. FT. MIXED WITH 1 JOB SHALL BE BID ON A UNIT PRICE BASIS. ALL EXCAVATION SHALL BE UNCLASSIFIED. 9. THERE ARE NO WETLANDS LOCATED ON THIS SITE. BUSHEL SAWDUST FOR UNIFORM SEEDING. EXISTING UTILITIES WHERE SHOWN, ARE APPROXIMATE ONLY. CONTRACTOR SHALL VERIFY ALL SUCH LOCATIONS BEFORE START OF 10. ALL PROPOSED UTILITIES ARE TO BE INSTALLED UNDERGROUND INCLUDING TELEPHONE. CATV. AND GAS. AUTUMN SEEDING: AUGUST 1 THROUGH NOVEMBER 15; TALL FESCUE (KY 31) AT (1.5 LBS. PER 1,000 SQ. FT.) DATE: 11. ALL EXCESS MATERIAL SHALL BE REMOVED FROM THE SITE. ALL PIPE BEDDING TO BE CLASS B EXCEPT AS SHOWN FOR PLASTIC PIPE. JANUARY 24, 2022 22. ALL SANITARY SEWER LINES WITH LESS THAT 6' OF COVER WILL BE MADE OF DUCTILE IRON PIPE IF WITHIN A RIGHT OF WAY. NOTE: THE "CITY INSPECTOR" FOR E & S ISSUES IS THE DIRECTOR OF PLANNING. THE "CITY INSPECTOR" FOR PUBLIC 12. CONSTRUCTION TRAFFIC INGRESS/EGRESSS SHALL BE RESTRICTED TO FRONTAGE ROAD ENTRANCE ONLY. WORKS AND PUBLIC UTILITIES ISSUES IS THE DIRECTOR OF PUBLIC WORKS OR HIS REPRESENTATIVE. SCALE: GENERAL EROSION AND SEDIMENT CONTROL NOTES N/A PROJECT NUMBER: ES-1: UNLESS OTHERWISE INDICATED, ALL VEGATATIVE AND STRUCTURAL EROSION AND SEDIMENT CONTROL PRACTICES WILL BE CONSTRUCTED AND MAINTAINED ACCORDING TO MINIMUM STANDARDS AND SPECIFICATIONS OF THE VIRGINIA EROSION AND DESIGN TEAM: SEDIMENT CONTROL HANDBOOK AND VIRGINIA REGULATIONS VR 625-05-00 EROSION AND SEDIMENT CONTROL REGULATIONS. CHARLES C. TOWNES, II, P.E., L.S. THE PLAN APPROVING AUTHORITY MUST BE NOTIFIED ONE WEEK PRIOR TO THE PROJECT MANAGER PRE-CONSTRUCTION CONFERENCE, ONE WEEK PRIOR TO THE COMMENCEMENT OF LAND DISTURBING ACTIVITY, AND ONE WEEK PRIOR TO FINAL INSPECTION. T.S.G. ES-3: ALL EROSION AND SEDIMENT CONTROL MEASURES ARE TO BE PLACED PRIOR TO OR **LEGEND** DRAWN BY: AS THE FIRST STEP ON CLEARING. A COPY OF THE APPROVED EROSION AND SEDIMENT CONTROL PLAN SHALL BE **ROAD & DRAINAGE SEWER EROSION CONTROL** MAINTAINED ON THE SITE AT ALL TIMES. CHECKED BY: PRIOR TO COMMENCING LAND DISTUBING ACTIVITIES IN AREAS OTHER THAN INDICATED ON THESE PLANS (INCLUDING, BUT NOT LIMITED TO, OFF-SITE BORROW OR ---SS-- EXISTING SANITARY SEWER EROSION CONTROL DEVICES AS PER VIRGINIA **REVISIONS:** EROSION AND SEDIMENT CONTROL HANDBOOK WASTE AREAS), THE CONTRACTOR SHALL SUBMIT A SUPPLEMENTARY EROSION CONTROL → SS → PROPOSED SANITARY SEWER PLAN TO THE OWNER FOR REVIEW AND APPROVAL BY THE PLAN (S.A.F.) — O SAFETY FENCE CULVERT OR STORM SEWER SANITARY SEWER LATERAL PROJECT NAME WITH STRUCTURE NO.) 1 3/10/2022 CLIENT COMMENTS 1 N: 3612745.34 SEWER MANHOLE # WITH STATION & COORDINATE LOCATION THE CONTRACTOR IS RESPONSIBLE FOR INSTALLATION OF ANY ADDITIONAL EXISTING STORM SEWER 2 11/2/2022 CLIENT COMMENTS EROSION CONTROL MEASURES NECESSARY TO PREVENT EROSION AND SEDIMENTATION CONSTRUCTION ENTRANCE AS DETERMINED BY THE PLAN APPROVING AUTHORITY. DROP INLET PROPOSED SEWER MANHOLE 2100, 2102, & 2104 (WITH STRUCTURE NO.) ALL DISTURBED AREAS ARE TO DRAIN TO APPROVED SEDIMENT CONTROL EXISTING SEWER MANHOLE MEASURES AT ALL TIMES DURING LAND DISTURBING ACTIVITIES AND DURING SITE XX SILT FENCE NEWBOURNE STREET PROPOSED DRAINAGE MANHOLE DEVELOPMENT UNTIL FINAL STABILIZATION IS ACHIEVED. WATER DURING DEWATERING OPERATIONS, WATER WILL BE PUMPED INTO AN APPROVED EXISTING DRAINAGE MANHOLE FILTERING DEVICE. PAVED DITCH INLET PROTECTION CONTACT INFORMATION THE CONTRACTOR SHALL INSPECT ALL EROSION CONTROL MEASURES — W — EXISTING WATERLINE PERIODICALLY AND AFTER EACH RUNOFF-PRODUCING RAINFALL EVENT. ANY NECESSARY JUTE MESH OR SODDED DITCH ---- W ----- PROPOSED WATERLINE REPAIRS OR CLEANUP TO MAINTAIN THE EFFECTIVENESS OF THE EROSION CONTROL DEVELOPER NAME: CAVA CAPITAL LLC CULVERT INLET PROTECTION EARTHEN, GRASSED LINED DITCH — W — PROPOSED WATERLINE SERVICE DEVICES SHALL BE MADE IMMEDITATELY. ---105--- EXISTING MAJOR CONTOUR This drawing and the design shown is the PROPOSED GATE VALVE ADDRESS: 5310 MARKEL ROAD SUITE 104 STATE AGENCIES SHALL MAKE A CONTINUING REVIEW AND EVALUATION OF THE METHOD USED ---101 --- EXISTING MINOR CONTOUR property of townes, pc. The reproduction, $\frac{D.D.}{3.09}$ \rightarrow DIVERSION DIKE AND THE OVERALL EFFECTIVENESS OF THE EROSION CONTROL PLAN. THE APPROVED EROSION 95 — PROPOSED MAJOR CONTOUR copying, or other use of this drawing without FIRE HYDRANT ASSEMBLY AND SEDIMENT CONTROL PLAN MAY BE AMENDED BY THE PLAN APPROVING AUTHORITY IF ON-SITE 94)—— PROPOSED MINOR CONTOUR RICHMOND, VIRGINIA 23230 written consent is prohibited and any INSPECTION INDICATES THAT THE APPROVED CONTROL MEASURES ARE NOT EFFECTIVE IN TEE OR TAPPING SLEEVE + 95.25 EXISTING SPOT ELEVATION infringement will be subject to legal action. CONTROLLING EROSION AND SEDIMENTATION OR BECAUSE OF CHANGED CIRCUMSTANCES THE CONTACT PERSON: AMANDA SCHWARTZ © 2022 townes, po PROPOSED SPOT ELEVATION PLAN CANNOT BE CARRIED OUT. PROPOSED TOP OF CURB BLIND CAP & FLUSHING HYDRANT PERMANENT OR TEMPORARY SOIL STABILIZATION SHALL BE APPLIED TO DENUDED AREAS WITHIN TELEPHONE: (804) 385-6587 ELEVATION ► REDUCER SEVEN DAYS AFTER FINAL GRADE IS REACHED ON ANY PORTION OF THE SITE. TEMPORARY SOIL SSWL SINGLE SOLID WHITE LINE STABILIZATION SHALL BE APPLIED WITHIN SEVEN DAYS TO DENUDED AREAS THAT MAY NOT BE AT FACSIMILE: SHEET SSYL SINGLE SOLID YELLOW LINE FINAL GRADE BUT WILL REMAIN DORMANT (UNDISTURBED) FOR LONGER THAN 30 DAYS. PERMANENT STABILIZATION SHALL BE APPLIED TO AREAS THAT ARE TO BE LEFT DORMANT FOR SDWL SINGLE DASHED WHITE LINE MORE THAN ONE YEAR. DSYL DOUBLE SOLID YELLOW LINE

C: \Users\travi\AppData\Local\Temp\AcPublish_12528\C-2_Site_Layout.dwg *NOTE: OPAQUE SCREENING TO BE PROVIDED UNLESS REAR YARD AND REFUSE AREA IS ENCLOSED WITH OPAQUE PRIVACY FENCE *REFUSE SUPERCAN (2) SEE NOTE AREA OF DISTURBANCE / *REFUSE /SUPERCAN (2) =0.277 ACRES RECYCLING CAN (2) SEE NOTE SEE NOTE RECYCLING CAN (2) Lic. No.39518 *REFÚSE SEE ŅOTE 11 / 2 / 2022 SUPERCAN (2) WOOD FENCE C.E. 3.02 SEĘ NOTE RECYCLING CAN (2) CAVA CAPITAL LLC 2100 NEWBOURNE ST. PARCEL ID: E0120286032 SEE ŅOTE WOOD FENCE C.E. 3.02 NST.#19-6555 0.101 ACRES CAVA CAPITAL LLC 2102 NEWBOURNE ST. PARCEL ID: E0120286031 104 FENCE/ INST.#19-6555 0.101 ACRES CAVA BENTAL PROPERTIES LLC 2104 NEWBOURNE ST. PARCEL ID: E0120286030 INST.#22-305 HVAC SCREENED VIA LANDSCAPING 0.081 ACRES LOT #31 HVAC SCREENED VIA LANDSCAPING 00 LOT #30 **HVAC SCREENED** VIA LANDSCAPING DATE: JANUARY 24, 2022 SCALE: MULCH/LANDSCAPE BEDS 1" = 10' PROJECT NUMBER: ROD MULCH/LANDSCAPE BEDS DWELLING **DESIGN TEAM:** EXISTING RAMP TO BE REPLACED WITH A NEW ADA COMPLIANT BI-DIRECTIONAL RAMP #2106 CHARLES C. TOWNES, II, P.E., L.S. PROJECT MANAGER MULCH/LANDSCAPE T.S.G. BEDS DRAWN BY: NEWBOURNE STREET CHECKED BY: **REVISIONS:** 3/10/2022 CLIENT COMMENTS 2 11/2/2022 CLIENT COMMENTS This drawing and the design shown is the property of townes, pc. The reproduction, copying, or other use of this drawing without written consent is prohibited and any infringement will be subject to legal action. © 2022

1 inch = 10 feet

SHEET

CAVA COMPANIES

PROPOSED DWELLING AT 2100 & 2102 NEWBOURNE ST

AREA CALCULATIONS

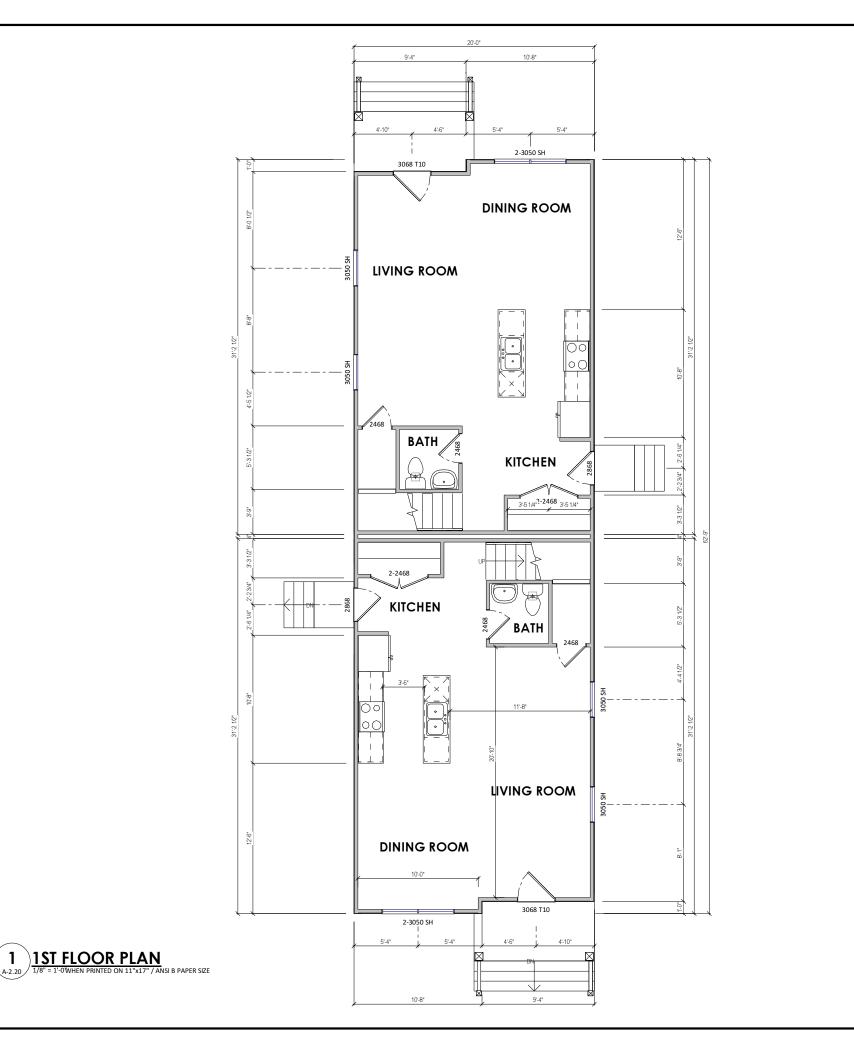
Heated Area	
1st Floor Livable UNIT A	
1st Floor Livable UNIT A	615 SF
	615 SF
1st Floor Livable UNIT B	
1st Floor Livable UNIT B	615 SF
	615 SF
2nd Floor Livable UNIT A	
2nd Floor Livable UNIT A	624 SF
	624 SF
2nd Floor Livable UNIT B	
2nd Floor Livable UNIT B	624 SF
	624 SF
	2478 SF
	0.470.65





APPROVAL SET

COPYRIGHT NOTICE





NEW CONSTRUCTION CAVA COMPANIES

SHEET
First Floor
Newbourne st

PINNACLE DESIGN

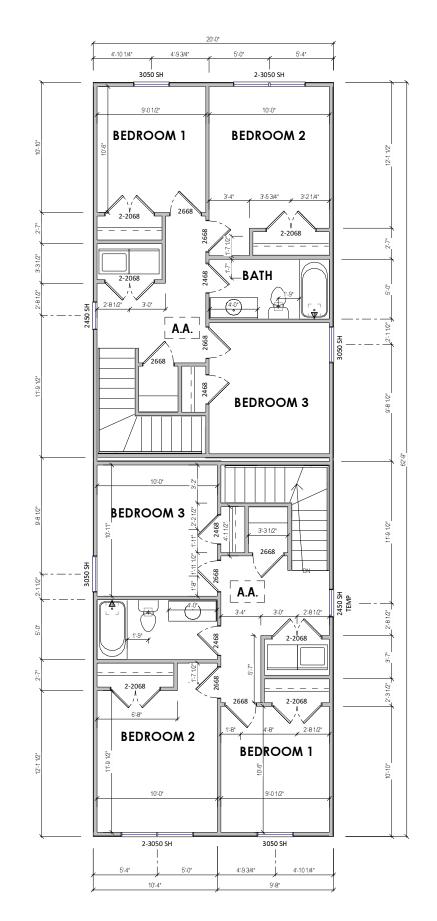
C Copyright 2021

This Drawings and Design in-whole or in-part shall not be reproduced or copied without written permisson from Cava Companies.

NOTE:

- 1. ALL DIMENSIONS ARE FROM OUTSIDE EDGE OF EXTERIOR WALL SHEATHING OR FACE OF STUD, U.N.O.
- 2. ALL DOOR & WINDOW HEADERS IN EXTERIOR WALLS TO BE (2) 2X8 U.N.O.
- 3. ALL INTERIOR DOOR HEADERS TO BE (2) 2X4, U.N.O.
- 4. PROVIDE PRESSURE TREATED LUMBER @ HOUSE BAND WHERE

DECK, PORCH & APPURTENANCES ARE CONNECTED.





© Copyright 2021

This Drawings and Design in-whole or in-part shall not be reproduced or copied without written permisson from Cava Companies.

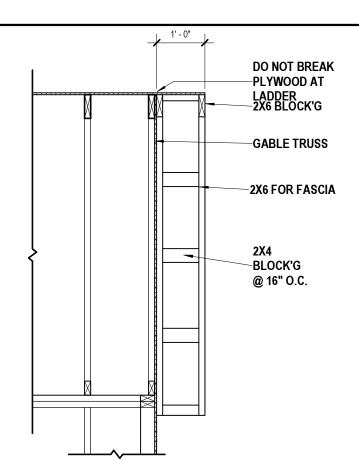


NEW CONSTRUCTION CAVA COMPANIES	CAVA COMPANIES
энет	2100 , 2102, & 2104
2nd Floor Plan	Newbourne st

2/11/22

PINNACLE

DESIGN



GENERAL ROOF PLAN NOTES:

1) FINISHED OVERHANG TO BE 1'-0" PAST EXTERIOR WALL SHEATHING, U.N.O..

TRUSS FRAMING TO BE 10 1/2" PAST WALL SHEATHING TO ACCOMMODATE

BLOCKING AND FINISH TRIM. SEE "TYPICAL WALL SECTION".

2) ROOF SLOPE ARROWS POINT IN THE DIRECTION IN WHICH WATER WILL

4:12

9:12

9:12

9:12

9:12

FLOW.

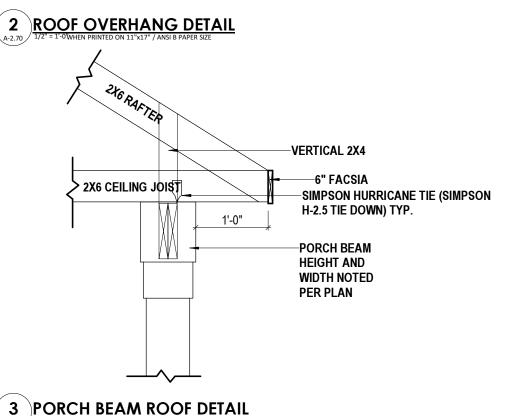
3) DO NOT CUT OR ALTER ENGINEERED ROOF TRUSSES. IF A TRUSS IS **BROKEN**

OR CUT, NOTIFY FIELD MANAGER.

4) BRACE TRUSSES PER MANUFACTURERS SPECIFICATIONS. BRACING DIAGRAMS TO BE PROVIDED BY TRUSS MANUFACTURER. FRAMER

THAT TRUSS BEARING POINTS ALIGN W/ SUPPORTING MEMBERS.

5) ALL TRUSS HANGERS TO BE INSTALLED PER HANGER MANUFACTURERS SPECIFICATIONS.



ROOF PLAN ON 11"x17" / ANSI B PAPER SIZE

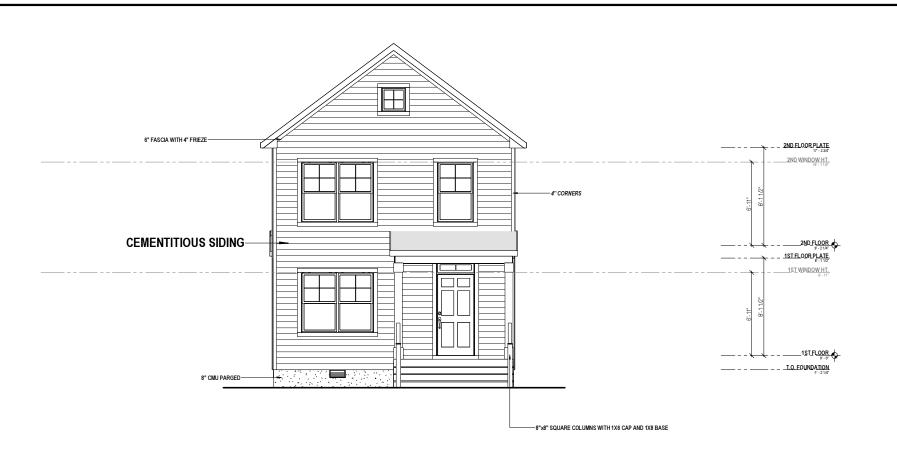


	PROJECT	CLIENT
ıssu 2/11	NEW CONSTRUCTION CAVA COMPANIES	CAVA COMPANIES
E DATE 1/22	SHEET	ADDRESS
	Roof Plan	210 0, 2102, & 2104
		Newbourne st

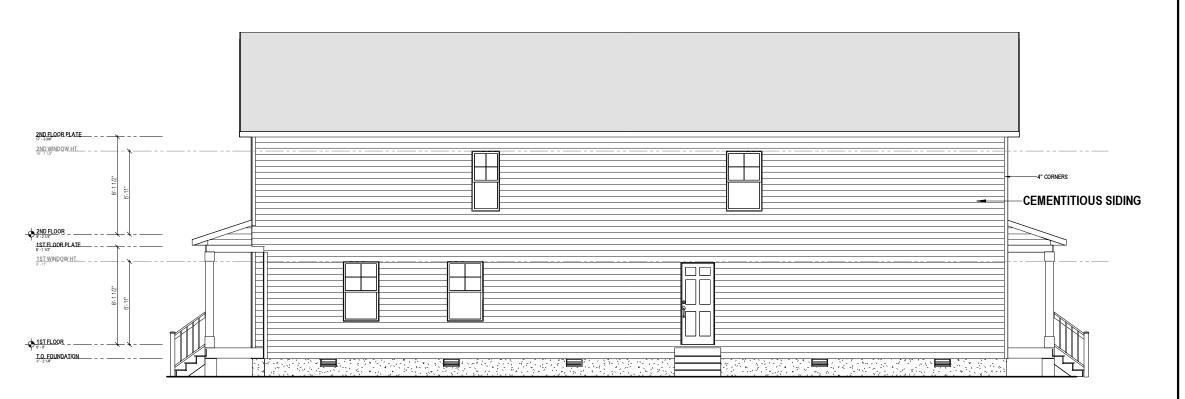
PINNACLE DESIGN

C Copyright 2021

This Drawings and Design in-whole or in-part shall not be reproduced or copied without written permisson from Cava Companies.







© Copyright 2021

This Drawings and Design in-whole or in-part shall not be reproduced or copied without written permisson from Cava Companies.

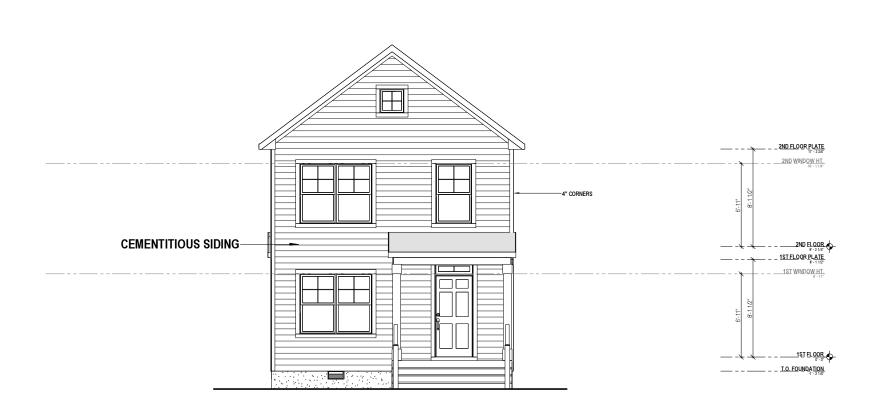




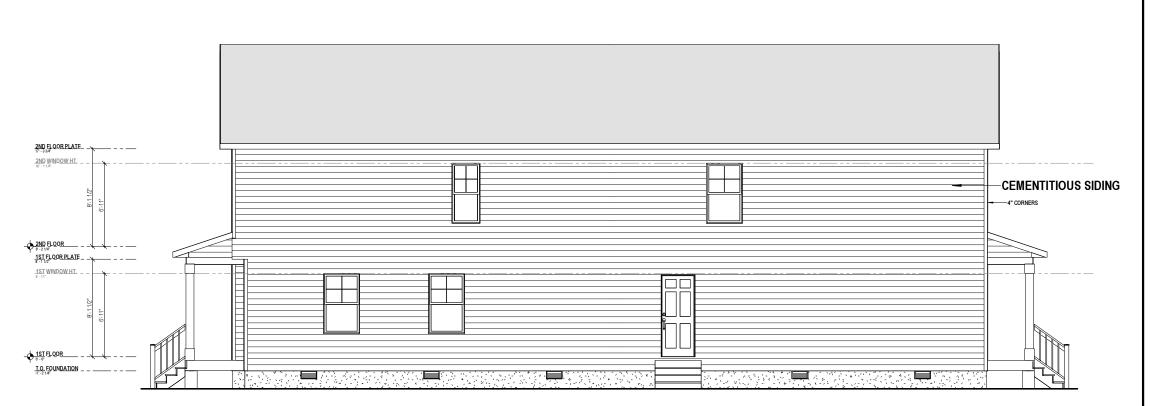
	PROJECT	CLENT
ıssuı 2/11	NEW CONSTRUCTION CAVA COMPANIES	CAVA COMPANIES
E DATE /22	SHEET	ADDRESS
	Elevations	21 0 0 , 2102, & 2104
		Newbourne st

PINNACLE

DESIGN



1 REAR VIEW
1/8" = 1'-0'WHEN PRINTED ON 11"x17" / ANSI B PAPER SIZE



C Copyright 2021

This Drawings and Design in-whole or in-part shall not be reproduced or copied without written permisson from Cava Companies.





PRO	PROJECT	CLIENT
ISSI	NEW CONSTRUCTION CAVA COMPANIES	CAVA COMPANIES
JE DATI	li li	ADDRESS
ш	levations	210 0, 2102, & 2104
_ <u> </u>		Newbourne st

PINNACLE

DESIGN

CAVA COMPANIES

AREA CALCULATIONS

Heated Area 1st Floor Livable UNIT A 1st Floor Livable UNIT A 624 SF 1st Floor Livable UNIT B 1st Floor Livable UNIT B 624 SF 2nd Floor Livable UNIT A 2nd Floor Livable UNIT A 624 SF 2nd Floor Livable UNIT B 2nd Floor Livable UNIT B 624 SF 2497 SF 2497 SF Total: 4

PROPOSED DWELLING AT 2104 NEWBOURNE ST



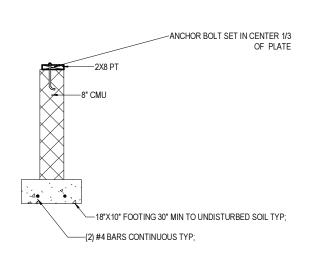
2104 NEWBOURNE ST



COPYRIGHT NOTICE

APPROVAL SET NOT FOR CONSTRUCTION

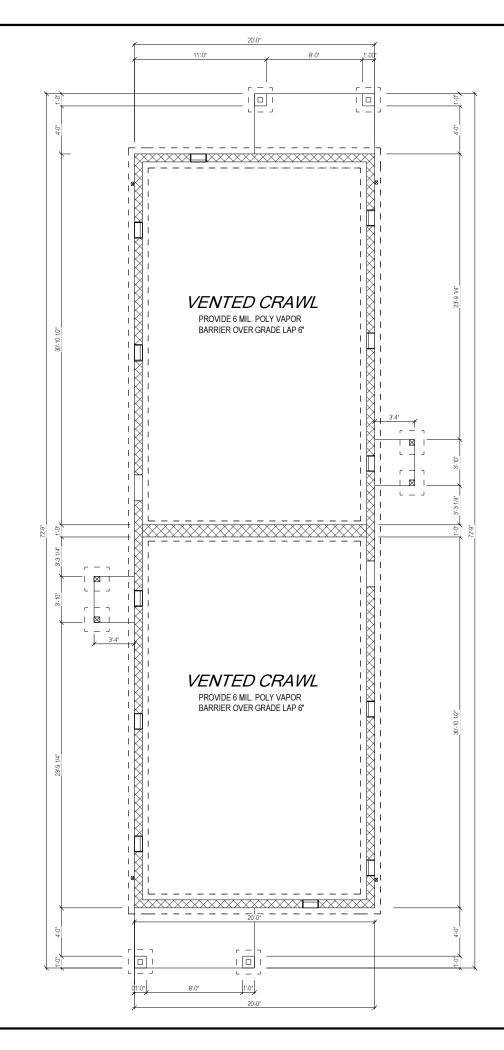




CRAWL SPACE PLAN

1/8" = 1"-0" WHEN PRINTED ON 11"×17" / ANSI B PAPER SIZE

(2) WALL TYPES FD
3/8" = 1'-0" WHEN PRINTED ON 11"x17" / ANSI B PAPER SIZE





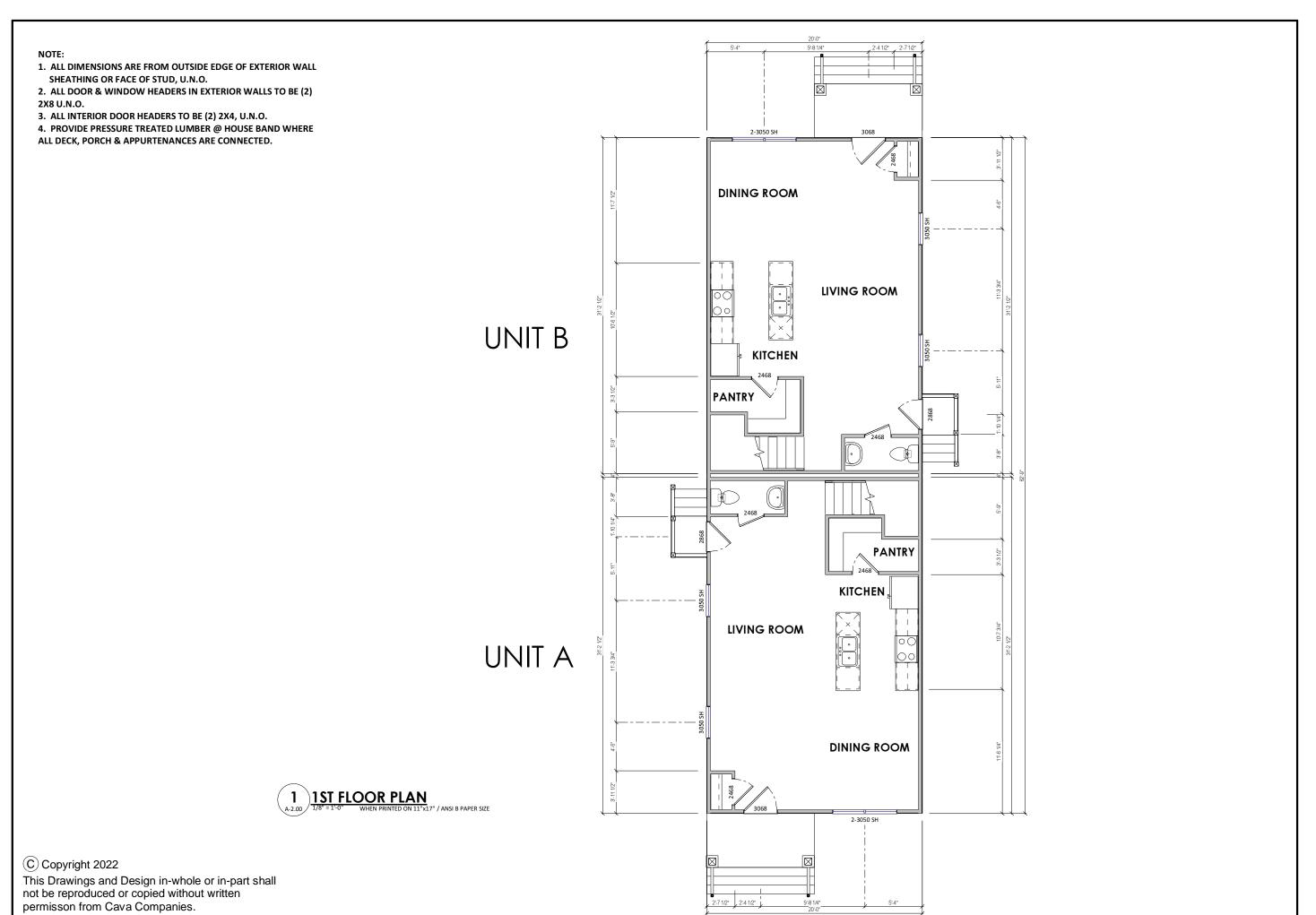
CLIENT	CAVA COMPANIES	ADDRESS 2104 NEWBOURNE ST
PROJECT	NEW CONSTRUCTION CAVA COMPANIES	SHEET Foundation Plan

ISSUE DATE 12/8/22

PINNACLE

C Copyright 2022

This Drawings and Design in-whole or in-part shall not be reproduced or copied without written permisson from Cava Companies.





	NEW CONSTRUCTION	CAVA COMPANIES
B/22	SHEET First Floor	ADDRESS 2104 NEWBOURNE ST

PINNACLE DESIGN

NOTE:

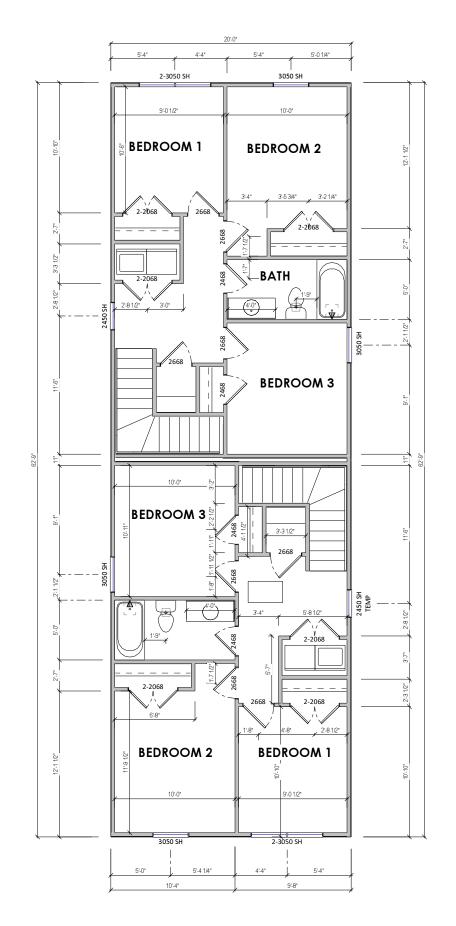
- 1. ALL DIMENSIONS ARE FROM OUTSIDE EDGE OF EXTERIOR WALL SHEATHING OR FACE OF STUD, U.N.O.
- 2. ALL DOOR & WINDOW HEADERS IN EXTERIOR WALLS TO BE (2) 2X8 U.N.O.
- 3. ALL INTERIOR DOOR HEADERS TO BE (2) 2X4, U.N.O.
- 4. PROVIDE PRESSURE TREATED LUMBER @ HOUSE BAND WHERE ALL DECK, PORCH & APPURTENANCES ARE CONNECTED.

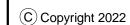
Per Section R310 of the 2015 VA Residential Code, basements, habitable attics, and every sleeping room must have at least one operable emergency escape and rescue opening. The sill height shall be not more than 44" to the bottom of the clear opening. Openings not on grade level shall have a min. net clear opening of 5.7sf. The min clear opening height shall be 24". The min clear opening width shall be 20".

UNIT B

UNIT A







This Drawings and Design in-whole or in-part shall not be reproduced or copied without written permisson from Cava Companies.



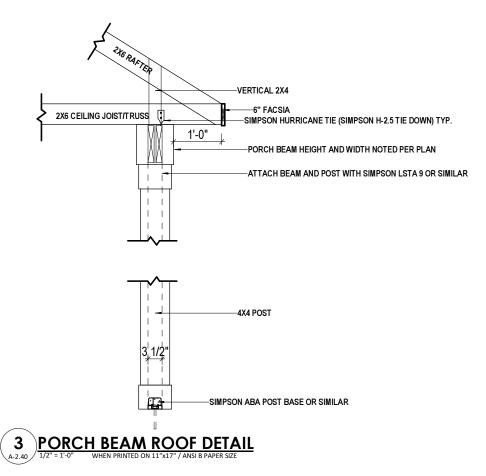
ISSU	NEW CONSTRUCTION CAVA COMPANIES	CAVA COMPANIES
E DATE	Sheer 2nd Floor Plan	ADDRESS 2104 NEWBOURNE ST

12/8/22

PINNACLE DESIGN

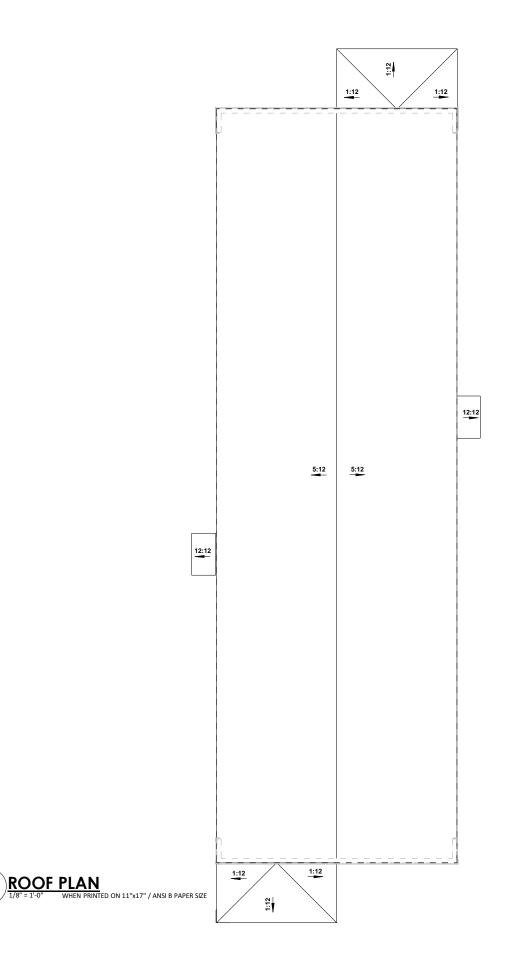
GENERAL ROOF PLAN NOTES:

- 1) FINISHED OVERHANG TO BE 1'-0" PAST EXTERIOR WALL SHEATHING, U.N.O.. TRUSS FRAMING TO BE 10 1/2" PAST WALL SHEATHING TO ACCOMMODATE BLOCKING AND FINISH TRIM. SEE "TYPICAL WALL SECTION".
- 2) ROOF SLOPE ARROWS POINT IN THE DIRECTION IN WHICH WATER WILL FLOW.
- 3) DO NOT CUT OR ALTER ENGINEERED ROOF TRUSSES. IF A TRUSS IS BROKEN OR CUT, NOTIFY FIELD MANAGER.
- 4) BRACE TRUSSES PER MANUFACTURERS SPECIFICATIONS. BRACING DIAGRAMS TO BE PROVIDED BY TRUSS MANUFACTURER. FRAMER TO VERIFY THAT TRUSS BEARING POINTS ALIGN W/ SUPPORTING MEMBERS.
- 5) ALL TRUSS HANGERS TO BE INSTALLED PER HANGER MANUFACTURERS SPECIFICATIONS.



© Copyright 2022

This Drawings and Design in-whole or in-part shall not be reproduced or copied without written permisson from Cava Companies.





	Ì		
		PROJECT	CLENT
PINN	12/8	NEW CONSTRUCTION	CAVA COMPANIES
VN BY		SHEET	ADDRESS
.E		Roof Plan	2104 NEWBOURNE ST



FRONT VIEW

1/8" = 1'-0" WHEN PRINTED ON 11"x17" / ANSI B PAPER SIZE



C Copyright 2022
This Drawings and Design in-whole or in-part shall not be reproduced or copied without written permisson from Cava Companies.

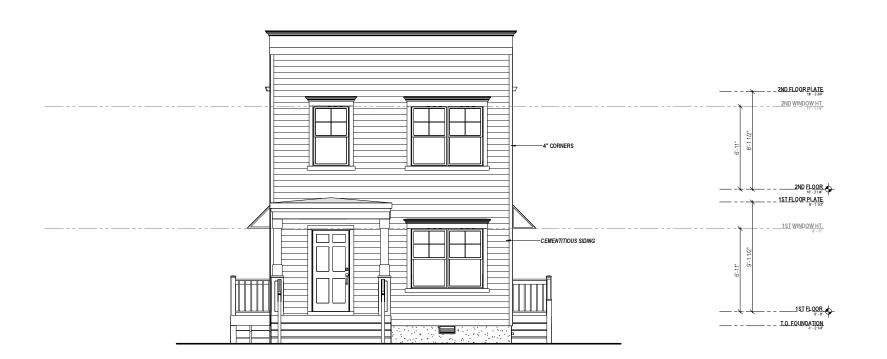
CANA COMPANIES

NEW CONSTRUCTION CAVA COMPANIES

ADDRESS
ADDRE

PINNACLE

DESIGN
SHEET NUMBER
A-3.00



1 REAR VIEW

A-3.10 1/8" = 1"-0" WHEN PRINTED ON 11"x17" / ANSI B PAPER SIZE



© Copyright 2022

This Drawings and Design in-whole or in-part shall not be reproduced or copied without written permisson from Cava Companies.



NEW CONSTRUCTION CAVA COMPANIES
ANDRESS
ANDRESS
Elevations
2104 NEWBOURNE ST

ISSUE DATE 12/8/22

PINNACLE

DESIGN