



1553 E. Main Street Richmond, Va 23219

© SWA ARCHITECTS-VA, INC. MATERIAL INCLUDED HEREON IS COVERED BY COPYRIGHT, USE OF THIS WORK IN WHOLE OR IN PART IS FORBIDDEN WITHOUT THE EXPRESSED WRITTEN CONSENT OF SWA ARCHITECTS.

BACON Senior Housing

815 N. 35th STREET Richmond, VA 23223

Proposed Additions & Alterations

EXISTING STRUCTURE 56 UNITS

PROPOSED ADDITION 70 UNITS

126 UNITS TOTAL

59 1 BEDROOM UNITS 6 2 BEDROOM UNITS 5 1 BEDROOM + DEN UNITS

57 PARKING SPACES PROVIDED

2 SINGLE FAMILY LOTS

7 TOWNHOMES with 14 PARKING SPACES

PROJECT MGR:

DATE: 03 / 29 / 23

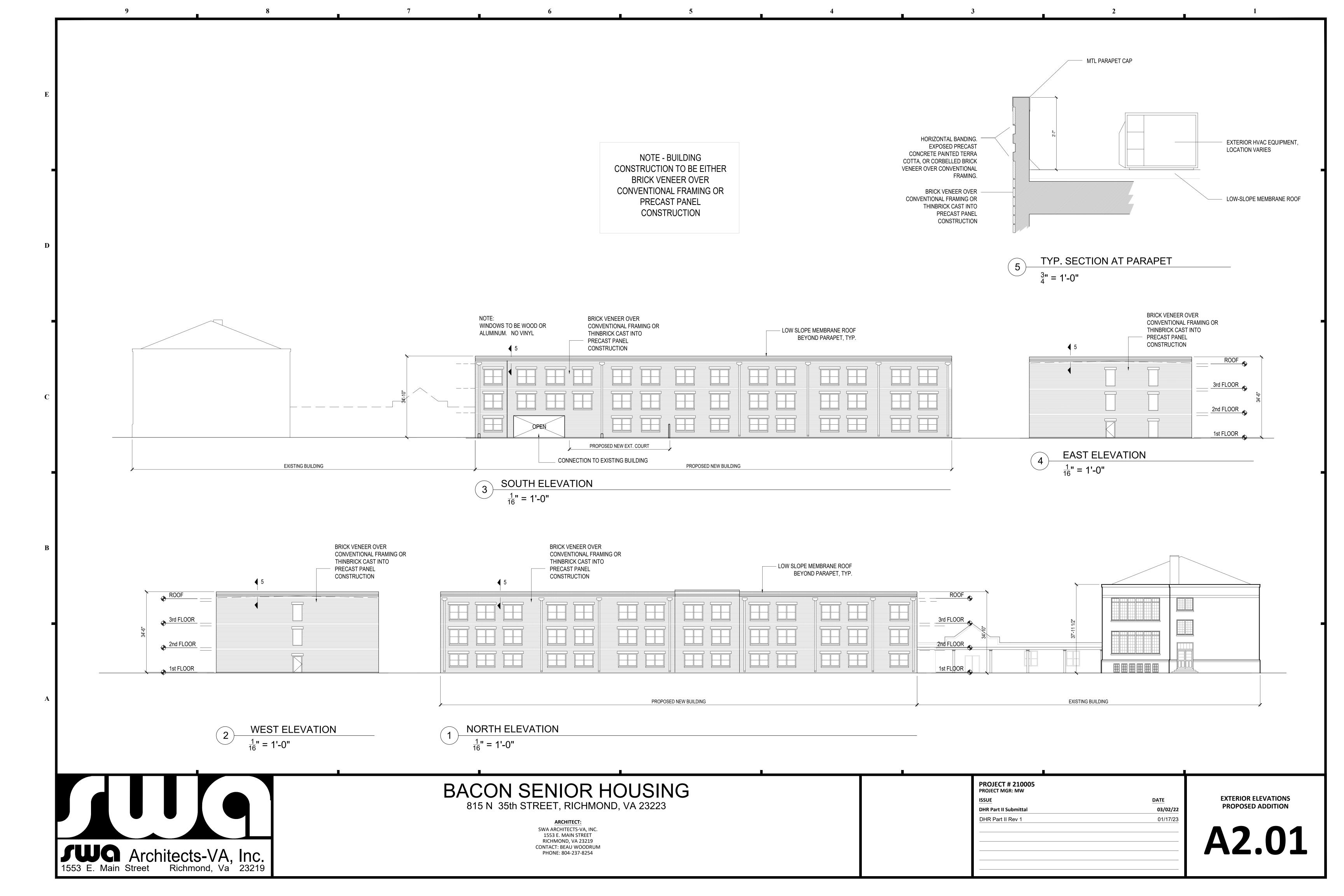
SPECIAL USE PERMIT

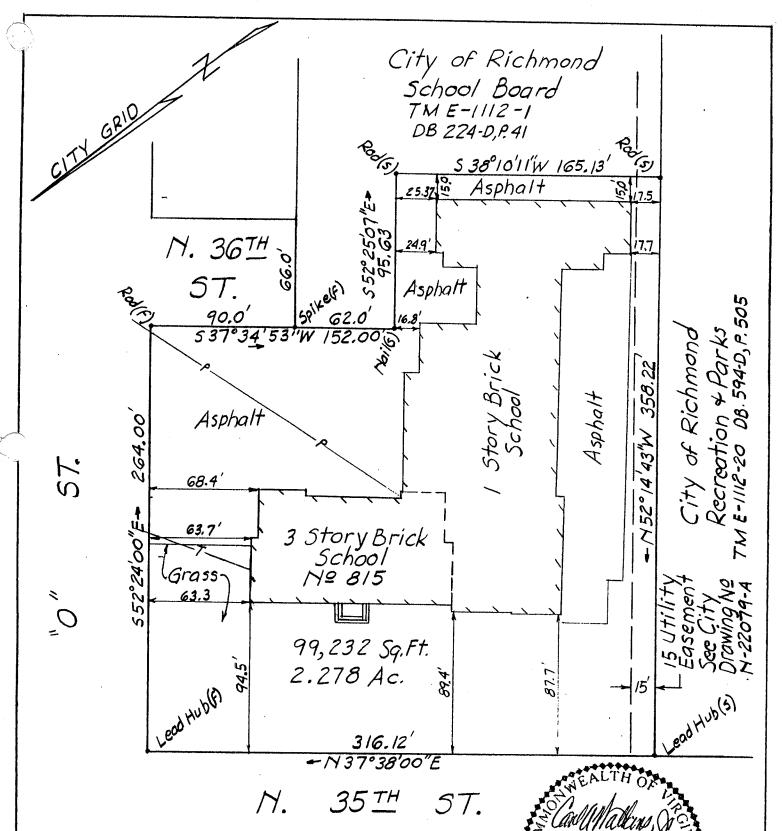
TITLE:

Concept Site Plan with Single Family Attached Lots

SHEET No.

A1.00





This property does not lie within a HUD Flood Plain.
Zone C. Panel Nº 510129 00108. Eff. date: 6-15-79

Survey certified to:

- 1. First Union Mational Bank
- 2. Central Fidelity National Bank
- 3. Virginia Housing Development Authority

BACON RETIREMENT COMMUNITY
Map of property at 179.815
N. 35 IH St., Richmond, Va.
30 Sept. 1997 Scale: 1"=60'
LaPrade Bros.
Civil Engineers & Surveyors
3 W. Cary St.

CERTIFICATE No. 664

9-30-9

Richmond, Va.

F.B.1823-63

Re: Bacon Housing LP

FILE: RICH, C-

SUBDIVISION CERTIFICATE

The subdivision of land shown hereon, designated "Bacon Retirement Community Subdivision" is with the free consent and in accordance with the desires of the undersigned owners, thereof. There are no Deeds of Trust or Mortgages on this property. All streets and easements are of the width and extent above hereon and are rededicated to the City of Richmond, Virginia free and unrestricted by any previous agreements or easements, except as noted on this plat at the time of recordation. All easements are for surface and underground drainage and for underground and overhead utilities, unless noted otherwise. All unrestricted easements are subject to the right of the City of Richmond, Virginia to establish alleys on said easements at a future time without cost of the property involved. The dedication of easements to the City includes the right to make reasonable use of the adjoining land for construction and maintenance of public facilities within the boundaries of the easements

IN WITNESS WHEREOF, the Owner, THEO HOW ING UP. has affixed their signature and seal as of this 17 Hz day of Arch(1,1,1) 1997. Person 1985 (10,11)

By: Affalance, manage

CITY/COUNTY OF LEHILETIA , TO-VIE

Horacy Public

My commission expires: 1:/3//6/)

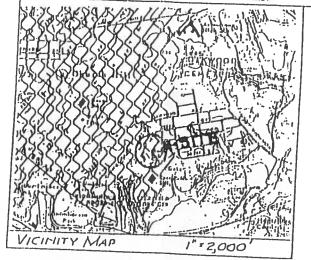
SOURCE OF TITLE

The property embraced within the limits of this subdivision is that property conveyed to Bacon Housing L.P. by deed dated the lith. day of September 1997 and recorded at the Clerk's office in the Circuit Court of the City of Richmond, virginia on the 313 day of O(1000) 1997 in Book

CITY PLANNING COMMISSION

(1/19/97 Mu Chair

Date Source of the Commission of the Chair



SURVEYOR'S CERTIFICATE:

To the best of my knowledge and belief all of the requirements as set forth in the ordinance for approving of plats of subdivision in the City of Richmond, Virginia have been complied with. All monuments have been previously set.

Carl A. Hatkins, Jr., Cl.S

NOTES:

Use: Multi-family duelling for the elderly - Reference City Ordinance No. 97-222-236 as adopted July 28, 1997. 58 units.

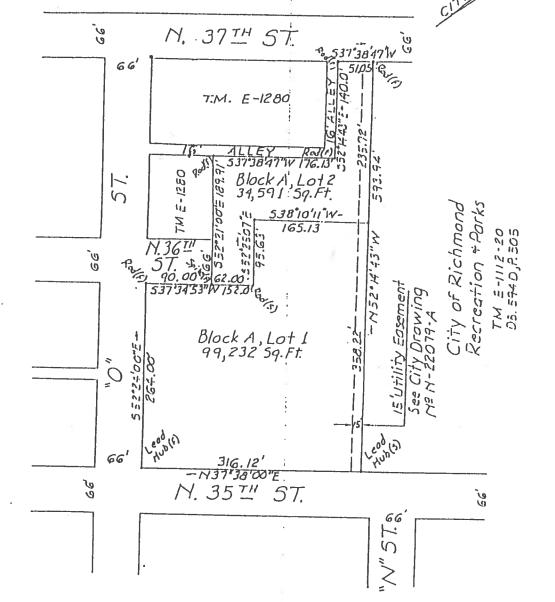
Anning: R-5
Water: Public - City of Richmond, VA
Severs: Public - City of Richmond, VA
Drainage: Curbs and Gutter
Public Utilities: Overhead
Owner: Bacon Housing LP
Developer: Bacon Housing LP
Area in Roads: None
Area in Roads: None
Area in Lots: J.072 Acres
Acea of land dedigated for Public Purposes: None
Total Area: J.071 Acres.
Number of lots: 2
City Tax Map Nos: E-000-1112/001

Property within the limits of this subdivision is located in Flood Zone C, as shown on Flood Insurance Rate Map Sheet 510129 GOION, dated:6-15-79.

Property within the limits of this subdivision does not contain vetlands.

Property within the limits of this sundivision is not located in Chesapeake Bay Preservation Areas designated by the City of Richmond, Va. pursuant to chapter J2 of the City Code of 1991.

All new utilities shall be located underground.





BACON RETIREMENT COMMUNIT Nº 815 N.35 TH STREET RICHMOND, VA.

25 Sept. 1997

Scale: 1"=100

LaProde Bros.
Civil Engineers & Surveyors
3 W. Cary St.
Richmond, Va.