INTRODUCED: November 14, 2022

AN ORDINANCE No. 2022-339

To authorize the special use of the property known as 2109 Newbourne Street for the purpose of up to three two-family detached dwellings, upon certain terms and conditions.

Patron – Mayor Stoney (By Request)

Approved as to form and legality by the City Attorney

PUBLIC HEARING: DEC 12 2022 AT 6 P.M.

WHEREAS, the owner of the property known as 2109 Newbourne Street, which is situated in a R-5 Single-Family Residential District, desires to use such property for the purpose of up to three two-family detached dwellings, which use, among other things, is not currently allowed by section 30-410.1 of the Code of the City of Richmond (2020), as amended; and

WHEREAS, in accordance with section 17.11 of the Charter of the City of Richmond (2020), as amended, it has been made to appear that, if granted subject to the terms and conditions set forth in this ordinance, the special use granted by this ordinance will not be detrimental to the safety, health, morals and general welfare of the community involved, will not tend to create congestion in streets, roads, alleys and other public ways and places in the area involved, will not create hazards from fire, panic or other dangers, will not tend to overcrowding of land and cause

AYES:	9	NOES:	0	ABSTAIN:	
ADOPTED:	DEC 12 2022	REJECTED:		STRICKEN:	

an undue concentration of population, will not adversely affect or interfere with public or private schools, parks, playgrounds, water supplies, sewage disposal, transportation or other public requirements, conveniences and improvements, and will not interfere with adequate light and air; and

WHEREAS, (i) the City Planning Commission has conducted a public hearing to investigate the circumstances and conditions upon which the Council is empowered to authorize such use, (ii) the City Planning Commission has reported to the Council the results of such public hearing and investigation and its recommendations with respect thereto, and (iii) the Council has conducted a public hearing on this ordinance at which the person in interest and all other persons have had an opportunity to be heard;

NOW, THEREFORE,

THE CITY OF RICHMOND HEREBY ORDAINS:

§ 1. Finding. Pursuant to section 30-1050.1 of the Code of the City of Richmond (2020), as amended, the Council hereby finds that the special use set forth in and subject to the terms and conditions of this ordinance will not (i) be detrimental to the safety, health, morals and general welfare of the community involved, (ii) tend to create congestion in streets, roads, alleys and other public ways and places in the area involved, (iii) create hazards from fire, panic or other dangers, (iv) tend to overcrowding of land and cause an undue concentration of population, (v) adversely affect or interfere with public or private schools, parks, playgrounds, water supplies, sewage disposal, transportation or other public requirements, conveniences and improvements, or (vi) interfere with adequate light and air.

§ 2. Grant of Special Use Permit.

(a) Subject to the terms and conditions set forth in this ordinance, the property known as 2109 Newbourne Street and identified as Tax Parcel No. E012-0313/006 in the 2022 records of the City Assessor, being more particularly shown on a survey entitle "Plat Showing Physical Improvements of Lots 36-38, Block 23, Woodville Subdivision, for Cava Capital LLC, City of Richmond, Virginia," prepared by Townes, and dated January 13, 2022, a copy of which is attached to and made a part of this ordinance, hereinafter referred to as "the Property," is hereby permitted to be used for the purpose of up to three two-family detached dwellings, hereinafter referred to as "the Special Use," substantially as shown on the plans entitled "2109 Newbourne Street, Special Use Permit Request," prepared by Townes, dated January 17, 2022, and last revised May 23, 2022, and "New Construction," prepared by Pinnacle Design, with sheets C-1.00, C-2.00, C-2.30, C-2.40, C-3.00, and C-3.10 dated April 4, 2022, and sheets A-1.00, A-2,00, A-2.30, A-2.40, A-3.00, A-3.10, B-1.00, B-2.00, B-2.30, B-2.40, B-3.00, and B-3.10 dated May 11, 2022, hereinafter referred to, collectively, as "the Plans," copies of which are attached to and made a part of this ordinance.

(b) The adoption of this ordinance shall constitute the issuance of a special use permit for the Property. The special use permit shall inure to the benefit of the owner or owners of the fee simple title to the Property as of the date on which this ordinance is adopted and their successors in fee simple title, all of which are hereinafter referred to as "the Owner." The conditions contained in this ordinance shall be binding on the Owner.

§ 3. **Special Terms and Conditions.** This special use permit is conditioned on the following special terms and conditions:

(a) The Special Use of the Property shall be as up to three two-family detached dwellings, substantially as shown on the Plans.

(b) No less than one parking space per dwelling shall be provided on the Property, located to the rear of the dwellings and accessed through the alley.

(c) The height of the Special Use shall not exceed two stories, substantially as shown on the Plans.

(d) All building materials, elevations, and site improvements, including landscaping and walkways, shall be substantially as shown on the Plans. Different building material colors will be used for each dwelling.

(e) All mechanical equipment, including heating, ventilation, and air conditioning units, serving the Property shall be located or screened so as not to be visible from any public right-of-way.

(f) Prior to the issuance of any building permit for the Special Use, the establishment of up to three residential lots, substantially as shown on the Survey, shall be accomplished by obtaining the necessary approvals from the City and recording the appropriate plats and deeds among the land records of the Clerk of the Circuit Court of the City of Richmond.

§ 4. **Supplemental Terms and Conditions.** This special use permit is conditioned on the following supplemental terms and conditions:

(a) All required final grading and drainage plans, together with all easements made necessary by such plans, must be approved by the Director of Public Utilities prior to the issuance of the building permit.

(b) Storm or surface water shall not be allowed to accumulate on the land. The Owner, at its sole cost and expense, shall provide and maintain at all times adequate facilities for the drainage of storm or surface water from the Property so as not to adversely affect or damage any other property or public streets and the use thereof.

(c) Facilities for the collection of refuse shall be provided in accordance with the requirements of the Director of Public Works. Such facilities shall be located or screened so as not to be visible from adjacent properties and public streets.

(d) Any encroachments existing, proposed on the Plans or contemplated in the future shall require separate authorization and shall be subject to the applicable provisions of the Code of the City of Richmond (2020), as amended, and all future amendments to such laws.

(e) In all other respects, the use of the Property shall be in accordance with the applicable underlying zoning regulations.

§ 5. General Terms and Conditions. This special use permit is conditioned on the following general terms and conditions:

(a) No permit implementing this special use permit shall be approved until satisfactory evidence has been presented to the Zoning Administrator that any delinquent real estate taxes applicable to the Property have been paid.

(b) The Owner shall be bound by, shall observe and shall comply with all other laws, ordinances, rules and regulations applicable to the Property, except as otherwise expressly provided in this ordinance.

(c) Words and phrases used in this ordinance shall be interpreted to have the meanings ascribed to them by section 30-1220 of the Code of the City of Richmond (2020), as amended, unless the context clearly indicates that a different meaning is intended.

(d) Notwithstanding any other provision of law, this special use permit is being approved due, in part, to the mitigating effects of each and every condition attached hereto; consequently, if any portion of this ordinance is determined to be invalid for any reason by a final,

non-appealable order of any Virginia or federal court of competent jurisdiction, the invalidity shall cause the entire ordinance to be void and of no further effect from the effective date of such order.

(e) The privileges granted by this ordinance may be revoked pursuant to the provisions of sections 30-1050.7 through 30-1050.11 of the Code of the City of Richmond (2020), as amended, and all future amendments to such laws. Failure to comply with the terms and conditions of this ordinance shall constitute a violation of section 30-1080 of the Code of the City of Richmond (2020), as amended, and all future amendments to such law, or any other applicable laws or regulations.

(f) When the privileges granted by this ordinance terminate and the special use permit granted hereby becomes null and void, whether as a result of the Owner relinquishing this special use permit in a writing addressed to the Director of Planning and Development Review or otherwise, use of the Property shall be governed thereafter by the zoning regulations prescribed for the district in which the Property is then situated.

§ 6. **Implementation.** The Commissioner of Buildings is authorized to issue a building permit substantially in accordance with the Plans for the Special Use subject to the terms and conditions set forth in this ordinance. An application for the building permit shall be made within 730 calendar days following the date on which this ordinance becomes effective. If either the application for the building permit is not made within the time period stated in the previous sentence or the building permit terminates under any provision of the Virginia Statewide Building Code, this ordinance and the special use permit granted hereby shall terminate and become null and void.

§ 7. Effective Date. This ordinance shall be in force and effect upon adoption.

A TRUE COPY: TESTE: andin D. Ril

City Clerk

By CAO Office at 10:43 am. Oct 19, 202

RECEIVED



City of Richmond

Item Request File Number: PRE.2022.0314 900 East Broad Street 2nd Floor of City Hall Richmond, VA 23219 www.rva.gov

RECEIVED

EDITION:1

O & R Request

DATE: October 17, 2022

- TO: The Honorable Members of City Council
- **THROUGH:** The Honorable Levar M. Stoney, Mayor (Mayor, by Request) (This is no way reflects a recommendation on behalf of the Mayor.)
- THROUGH: J.E. Lincoln Saunders, Chief Administrative Officer
- **THROUGH:** Sharon L. Ebert, Deputy Chief Administrative Officer for Economic Development and Planning
- FROM: Kevin J. Vonck, Director, Department of Planning and Development Review
- **RE:** To authorize the special use of the property known as 2109 Newbourne Street for the purpose three (3) two-family dwellings, with units arranged front to back, upon certain terms and conditions.

ORD. OR RES. No.

PURPOSE: To authorize the special use of the property known as 2109 Newbourne Street for the purpose three (3) two-family dwellings, with units arranged front to back, upon certain terms and conditions.

REASON: The applicant is requesting a Special Use Permit which would allow for three (3) two-family dwellings within an R-5 Residential (Single-Family) zoning district. The proposed use does not meet the requirements within the R-5 District for permitted principal uses, lot area and lot width, front and side yards. A Special Use Permit is therefore required.

RECOMMENDATION: In accordance with the requirements of the City Charter and the Zoning Ordinance, the City Planning Commission will review this request and make a recommendation to City Council.

BACKGROUND: The property is located in the Fairfield neighborhood on Newbourne Street, between North 23rd and North 21st Streets. The property is currently an unimproved 12,600 sq. ft. (0.289 acre) parcel of land. The application is for three (3) front-to-back two-family dwellings.

The City's Richmond 300 Master Plan designates a future land use for the subject property as Neighborhood Mixed-Use. This designation is defined as a "Existing or new highly-walkable urban neighborhoods that are predominantly residential with a small, but critical, percentage of parcels providing retail, office, personal service, and institutional uses."

Primary Uses: Single-family houses, accessory dwelling units, duplexes, small multi-family buildings (typically 3-10 units), and open space.

Secondary Uses: Large multifamily buildings (10+units), retail/office/personal service, institutional, cultural, and government.

The current zoning for this property is R-5 Residential (Single-Family). Properties to the north are within the R-5 zone, properties to the west, south, and east are zoned R-53. The surrounding land uses include primarily residential with multi-family located immediately adjacent to the subject property and primarily single-family dwellings found within the greater neighborhood. Fairfield Court is located to the east.

FISCAL IMPACT / COST: The Department of Planning and Development Review does not anticipate any impact to the City's budget for this or future fiscal years.

FISCAL IMPLICATIONS: Staff time for processing the request; preparation of draft ordinance; and publishing, mailing and posting of public notices.

BUDGET AMENDMENT NECESSARY: No

REVENUE TO CITY: \$300 application fee

DESIRED EFFECTIVE DATE: Upon adoption

REQUESTED INTRODUCTION DATE: November 14, 2022

CITY COUNCIL PUBLIC HEARING DATE: December 12, 2022

REQUESTED AGENDA: Consent

RECOMMENDED COUNCIL COMMITTEE: None

CONSIDERATION BY OTHER GOVERNMENTAL ENTITIES: City Planning Commission December 5, 2022

AFFECTED AGENCIES: Office of Chief Administrative Officer Law Department (for review of draft ordinance)

RELATIONSHIP TO EXISTING ORD. OR RES.: None

REQUIRED CHANGES TO WORK PROGRAM(S): None

ATTACHMENTS: Draft Ordinance, Application Form, Applicant's Report, Plans, Survey, Map

STAFF: Ray Roakes, Planner, Land Use Administration (Room 511) 804-646-5467

Application for SPECIAL USE PERMIT Department of Planning and Development Review Land Use Administration Division 900 E. Broad Street, Room 511 Richmond, Virginia 23219 (804) 646-6304 http://www.richmondgov.com/

RICHMON

Application is hereby submitted for: (check one)

- special use permit, new
- special use permit, plan amendment
- special use permit, text only amendment

Project Name/Location

Property Address: 2109 Newbourne Street Date: January 26, 2022 _Fee: \$300 Tax Map #: E0120313006 Total area of affected site in acres: 0.289

(See page 6 for fee schedule, please make check payable to the "City of Richmond")

Zoning

Yes

Current Zoning: R-5

Existing Use: Vacant

Proposed Use

(Please include a detailed description of the proposed use in the required applicant's report)

Construction of three (3) new, two-family detached dwellings.

Existing Use: Vacant

Is this property subject to any previous land use cases?

If Yes, please list the Ordinance Number:

Applicant/Contact Person: Will Gillette / Mark Baker

Company: Baker Development Resources Mailing Address: 530 East Main Street, Suite 730 Zip Code: 23219 State: VA City: Richmond Telephone: (804) 874-6275 Fax: (Email: markbaker@bakerdevelopmentresources.com

Property Owner: Cava Capital, LLC

If Business Entity, name and title of authorized signee: Amanda Schwartz, Construction Coordinator

(The person or persons executing or attesting the execution of this Application on behalf of the Company certifies that he or she has or have been duly authorized and empowered to so execute or attest.)

Mailing Address: 5310 Markel Road #104		
City: Richmond	State: VA Zip Code: 2	3230
Telephone: _ (804) 510-0464	Fax: _()	
Email: construction@cavacompanies.com	A	
Property Owner Signature: Anaualty	bh S	
A A		

The names, addresses, telephone numbers and signatures of all owners of the property are required. Please attach additional sheets as needed. If a legal representative signs for a property owner, please attach an executed power of attorney. Faxed or photocopied signatures will not be accepted.

NOTE: Please attach the required plans, checklist, and a check for the application fee (see Filing Procedures for special use permits)

APPLICANT'S REPORT

January 25, 2022

Special Use Permit Request 2109 Newbourne Street, Richmond, Virginia Map Reference Number: E012-0313/006

Submitted to:	City of Richmond
	Department of Planning and Development Review
	Land Use Administration
	900 East Broad Street, Suite 511
	Richmond, Virginia 23219
Submitted by:	Baker Development Resources
	530 East Main Street, Suite 730
	Richmond, Virginia 23219

Introduction

The property owner is requesting a special use permit (the "SUP") for 2109 Newbourne Street (the "Property"). The SUP would authorize the construction of three (3) new, two-family detached dwellings, on the currently vacant Property, which do not conform to the underlying R-5 Single-Family Residential district zoning requirements applicable to the Property.

Existing Conditions

SITE DESCRIPTION AND EXISTING LAND USE

The Property is located on the south side of Newbourne Street between N 21st and N 23rd Streets and consists of three lots from Block 23 of the original Woodville Subdivision. The Property is referenced by the City Assessor as tax parcel E012-0313/006, is roughly 90' wide by 140' in depth, contains approximately 12,600 square feet of lot area, and is vacant. Access is provided by means of an east-west alley located to the rear of the Property.



Properties along Newbourne Street are developed with a range of residential uses. Single-family dwellings in the area are a mixture of one- and two-story structures. To the west, immediately adjacent to the Property, lies a ten unit, "garden-style", apartment complex. Further east along Newbourne Street lies the Fairfield Court housing development which is managed by the Richmond Redevelopment and Housing Authority.

EXISTING ZONING

The Property and those to the north and west are zoned R-5 Single-Family Residential. Properties to the east and south lie within an R-53 Multifamily Residential district.

MASTER PLAN DESIGNATION

The Richmond 300 Master Plan (the "Master Plan") suggests "Neighborhood Mixed-Use" use for the Property. The Master Plan describes this land use designation as "existing or new highly-walkable urban neighborhoods that are predominantly residential with a small, but critical, percentage of parcels providing retail, office, personal service, and institutional uses." Recommended development styles are described as featuring "a variety of building types that are close to one another and create a unified street wall. The building size, density, and zoning districts for these areas vary depending on historical densities and neighborhood characteristics. Single-family, two-family, and small multi-family buildings are contemplated as the primary uses in these areas

In addition to the Property-specific guidance offered by the Vision and Core Concepts chapter, there are a number of other goals elsewhere within the Master Plan that support this request:

- Page 109 (Equitable Transportation Chapter), Objective 6.1 to "Increase the number of residents and jobs at Nodes and along enhanced transit corridors in a land development pattern that prioritizes multi-modal transportation options."
 - b. Develop housing at all income levels in and near Nodes and along major corridors (see strategies Goal 14).
- Page 136 (Diverse Economy Chapter), Objective 11.1 to "Increase the areas of appropriately zoned land near various transportation modes and housing to retain, create, and attract employers."
 - d. Encourage the development of a variety of quality housing types to house employees across the economic spectrum (see Goal 14).
- Page 150 (Inclusive Housing Chapter), Objective 14.1 to "Increase city-wide awareness of the importance of integrating housing at all income levels into every residential neighborhood so every household has housing choice throughout the city."
- Page 152 (Inclusive Housing Chapter) (see map on p. 153), Objective 14.4 to "Increase the number of mixed-income communities along enhanced transit corridors."
- Page 152 (Inclusive Housing Chapter) (see map on p. 153), Objective 14.5 to "Encourage more housing types throughout the city and greater density along enhanced transit corridors and at Nodes (shown in Figure 38 [p.153]) by amending the Zoning Ordinance. "
 - e) Allow the development of middle housing (2- to 4- unit buildings) by-right within 1/2 mile of high-frequency transit stops.

- Page 155 (Inclusive Housing Chapter), Objective 14.8 to "Develop inclusionary and equitable housing options for our gentrifying neighborhoods to prevent involuntary displacement."
- Page 159 (Thriving Environment Chapter) Objective 15.1 to "Reduce air pollution related to transportation."
 - a. Increase the number of Richmonders living in a development pattern that encourages density and reduces dependency on single-occupancy vehicles (see Goal 1, Goal 8, Goal 14).
- Page 86 (High-Quality Places Chapter), Objective 1.4, to "maintain and improve primarily residential areas by increasing their linkages to...corridors...and maintaining high-quality design standards"
- Page 100 (High Quality Places Chapter), Objective 4.1, to "create and preserve high-quality, distinctive, and well-designed neighborhoods and nodes throughout the City," as the request introduces thoughtfully designed new construction in a manner not otherwise assured by-right.

Proposal

PROJECT SUMMARY

The proposed development includes the construction of three two-family detached dwellings, configured as two story, front and rear units, on the vacant Property.

PURPOSE OF REQUEST

While the Property is a single legal lot of record from a zoning perspective, it includes three original subdivision lots from the Woodville Subdivision. For that reason, the Property is exceptionally large for the area. The owner would now like to split the Property into three lots and construct three two-family detached dwellings. While a range of dwellings exist within the neighborhood, including several large, multi-family developments, the R-5 district does not permit the proposed two-family use. Therefore, a SUP is required.

The proposed lot width of 30' and area are compatible with other lots in the vicinity, which range from approximately 30 feet in width to over 100 feet. Based on this historical development and lot pattern many lots in the vicinity were developed as single subdivision lots and are nonconforming with regard to lot area and lot width. That is consistent with what is being requested here.

In exchange for the SUP, the intent of this request is to ensure a high-quality infill development that is consistent with the objectives of the Master Plan. The overall project would be appropriately efficient and would be compatible with the existing development in the vicinity. The quality assurances conditioned through the SUP would guarantee a higher quality development than what might otherwise be developed by right in the vicinity.

PROJECT DETAILS

The proposed two-family dwellings have been designed to be compatible with other dwellings in the area. They would be two stories in height and the building design is intended to respect the traditional building styles found in the vicinity. To remain consistent with the existing buildings in the area, the dwellings have been designed with as front and rear units which will present as single-family dwellings from the street.

The dwellings would be configured as front and rear units, with each dwelling unit occupying two floors and including approximately 1,239 Square feet of finished floor area. Entry to each unit would be provided from the first floor and accessed from private, covered front porch. Each dwelling unit would have three bedrooms and one-and-one-half baths. Bedrooms would be located on the second floor of the dwelling with an open kitchen and living area on the first floor. The dwellings will be constructed with quality building materials, including cementitious horizontal lap siding, that provide durability and consistency with other siding types found in the area. Additionally, the dwellings will be painted in a variety of complimentary colors to differentiate the individual dwellings while enlivening the streetscape. Two parking spaces, accessible from the rear alley, will be provided for each of the dwellings.

Findings of Fact

The following are factors included in Section 17.11 of the Charter and Section 30-1050.1 of the Zoning Ordinance relative to the approval of special use permits by City Council. The proposed special use permit will not:

• Be detrimental to the safety, health, morals and general welfare of the community involved.

The proposed special use permit for high-quality infill construction will not impact the safety, health, morals and general welfare of the nearby neighborhoods.

• Tend to create congestion in streets, roads, alleys and other public ways and places in the area involved.

The proposed special use permit will not result in significant traffic impacts to nearby residential neighborhoods. The negligible traffic generation related to the proposed dwellings and the proposed off-street parking will result in no congestion on streets, roads, alleys or any other public right of way.

• Create hazards from fire, panic or other dangers.

The Property will be developed in a manner consistent with the requirements of the building code and in accordance with the requirements of Fire and Emergency Services. The City's codes applicable to this development are designed to eliminate such hazards.

• Tend to overcrowding of land and cause an undue concentration of population.

The proposed special use permit will not tend to over crowd the land or create an undue concentration of population.

• Adversely affect or interfere with public or private schools, parks, playgrounds, water supplies, sewage disposal, transportation or other public requirements, conveniences and improvements.

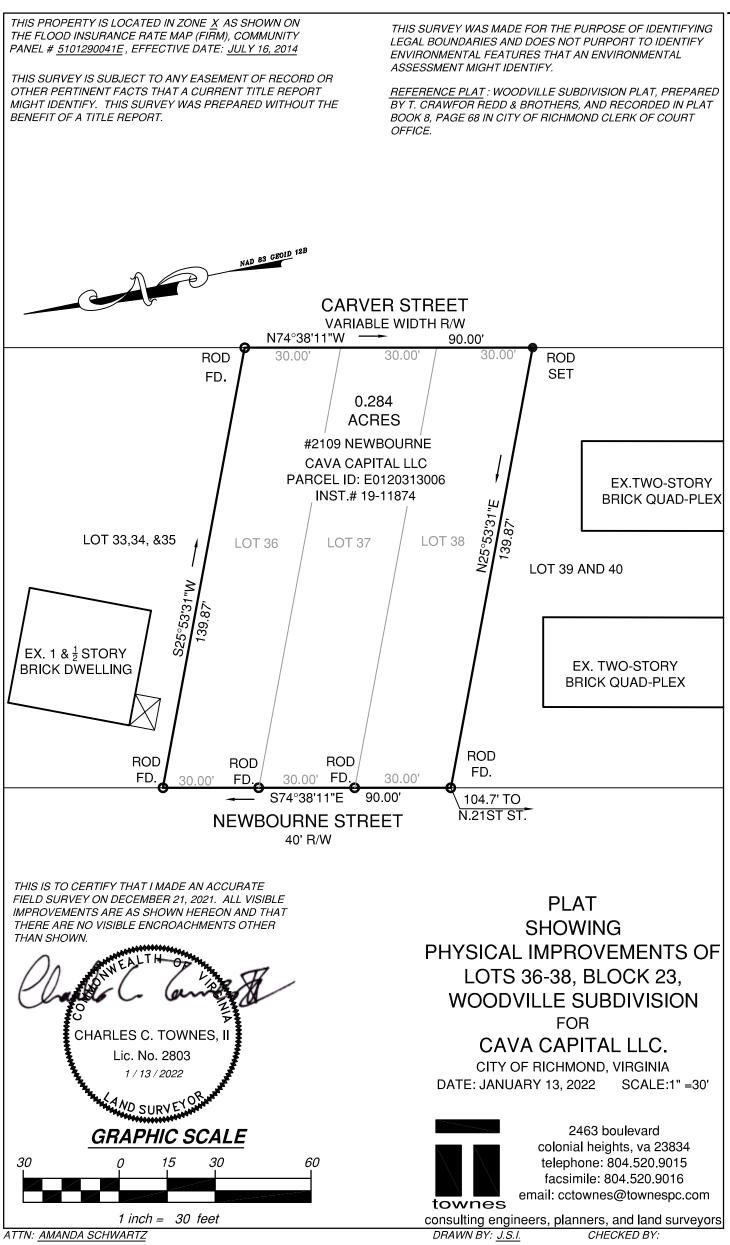
The special use permit would not adversely affect the above referenced City services.

• Interfere with adequate light and air.

The light and air available to the subject and adjacent properties will not be affected. The proposed dwellings are of compatible massing and spacing to the existing dwellings throughout the neighborhood. As a result, this request will not interfere with the provision of adequate light and air to the adjacent buildings.

Summary

In summary we are enthusiastically seeking approval for the construction of three two-family detached dwellings. The dwellings have been thoughtfully designed in order to provide appropriate, high quality infill development. The request offers compatibility with goals contained within the City's Master Plan and would contribute to the ongoing revitalization of the neighborhood, upgrading the Property while maintaining a desirable variation in housing style and density in the vicinity and providing for continued economic diversity in housing options within the neighborhood. It will help encourage a pedestrian friendly traditional neighborhood streetscape in the vicinity. This would contribute to the vibrancy of the block though the provision of pedestrian traffic. Finally, the quality assurances conditioned through the SUP would guarantee a higher quality development than what might otherwise be developed by right in the vicinity.



CITY OF RICHMOND SUBDIVISION NOTES 2109 NEWBOURNE STREE SPECIAL USE PERMIT REQU CITY OF RICHMOND, VIRGINIA **REQUIRED UTILITY NOTES EROSION AND S** WATER ALL MATERIALS FOR SEWER & WATER SYSTEMS SHOWN SHALL BE SUPPLIED AND INSTALLED IN ACCORDANCE WITH THE LATEST Soil Erosion and Sediment Control shall be per th SPECIFICATIONS OF THE LOCAL AGENCY APPLICABLE AT THE TIME OF NOTICE TO PROCEED. Sediment basins and traps, perimeter dikes, sedir WATER LINES ARE TO BE CLASS 150 PIPE WITH CAST IRON FITTINGS WITH RING - TIGHT BELL CONFORMING TO ASA2110 AND AWWA constructed as a first step in grading and be made funcapplied to earthen structures such as dams, dikes, and d ALL WATER LINES TO EXTEND A MINIMUM OF ONE (1) SECTION PAST VALVE BEFORE CAPPING. 3. Permanent or temporary soil stabilization shall be CONTRACTOR SHALL NOTIFY "MISS UTILITY" (1-800-552-7001) BEFORE BEGINNING ANY EXCAVATION. portion of the site. Temporary soil stabilization shall be FOR TYPICAL DETAILS OF WATER IMPROVEMENTS, SEE APPURTENANCE STANDARDS BY THE CITY OF RICHMOND WATER & SEWER but will remain dormant (undisturbed) for longer than the SPECIFICATIONS & PROCEDURES. dormant for more than one (1) year. FIRE HYDRANTS TO BE THREADED ACCORDING TO CITY OF RICHMOND FIRE DEPARTMENT REQUIREMENTS 4. During construction, soil stockpiles shall be stabil MINIMUM CLEAR COVER OVER TOP OF PIPE SHALL BE 3' - 6'. the temporary protection and permanent stabilization of BEFORE CONSTRUCTION OF THIS WATER LINE CAN BEGIN, THE ENGINEER MUST CERTIFY IN WRITING THAT THE ROADS ARE WITHIN 6" All storm sewer inlets that are made functionally of OF THE FINAL SUB - GRADE ALL WATER SERVICES TO BE TYPE K COPPER, DRAWN TUBING, NO JOINTS. enter the conveyance systems without first being filtered CONTRACTOR SHALL ACQUIRE ANY HIGHWAY PERMITS PRIOR TO CONSTRUCTION AND FORWARD COPIES TO THE CITY. 6. The Department of Planning shall make a continu CONTRACTOR SHALL INSTALL ALL WATER SERVICE CONNECTIONS AND METER BOXES. the overall effectiveness of the erosion control program USE THRUST BLOCKS PER MANUFACTURES RECOMMENDATION.

SEE

ALL CUT AND FILL SLOPES AND CHANNELSIDE SL STAND OF GRASS IS OBTAINED IN ACCORDANCE

- A. 100 LBS PER 1,000 SQ. FT. GROUND LIMESTO B. 20 LBS. OF 10-10-10 FERTILIZER OR EQUIVALE C. VARIETIES TO BE SEEDED:
- SPRING SEEDING: MARCH 1 THROUGH APRIL SUMMER SEEDING: MAY 1 THROUGH AUGUS BUSHEL SAWDUST FOR UNIFORM SEEDING. AUTUMN SEEDING: AUGUST 1 THROUGH NO
- NOTE: THE "CITY INSPECTOR" FOR E & S ISSUES I WORKS AND PUBLIC UTILITIES ISSUES IS THE DIR

GENERAL EROSION

ES-1:	UNLESS OTHERWISE INDICATE SEDIMENT CONTROL PRACTICL TO MINIMUM STANDARDS AND
ES-2:	SEDIMENT CONTROL HANDBOO SEDIMENT CONTROL REGULAT THE PLAN APPROVING AUTHOR PRE-CONSTRUCTION CONFERE
ES-3:	DISTURBING ACTIVITY, AND ON ALL EROSION AND SEDIMENT O AS THE FIRST STEP ON CLEAR
ES-4:	A COPY OF THE APPROVED ER
	MAINTAINED ON THE SITE AT A
ES-5:	PRIOR TO COMMENCING LAND INDICATED ON THESE PLANS (I
	WASTE AREAS), THE CONTRAC
	PLAN TO THE OWNER FOR REV
	APPROVING AUTHORITY.
ES-6:	THE CONTRACTOR IS RESPONS
	EROSION CONTROL MEASURES
	AS DETERMINED BY THE PLAN
ES-7:	ALL DISTURBED AREAS ARE TO
	MEASURES AT ALL TIMES DURI
	DEVELOPMENT UNTIL FINAL ST
ES-8:	DURING DEWATERING OPERAT
50.0	FILTERING DEVICE.
ES-9:	THE CONTRACTOR SHALL INSP
	PERIODICALLY AND AFTER EAC
	REPAIRS OR CLEANUP TO MAIN DEVICES SHALL BE MADE IMME
	DEVICES SHALL DE MADE IMIME
STATE A	GENCIES SHALL MAKE A CONTIN
AND THE	EOVERALL EFFECTIVENESS OF
	DIMENT CONTROL PLAN MAY BE
INSPEC7	TION INDICATES THAT THE APPR
001/700	

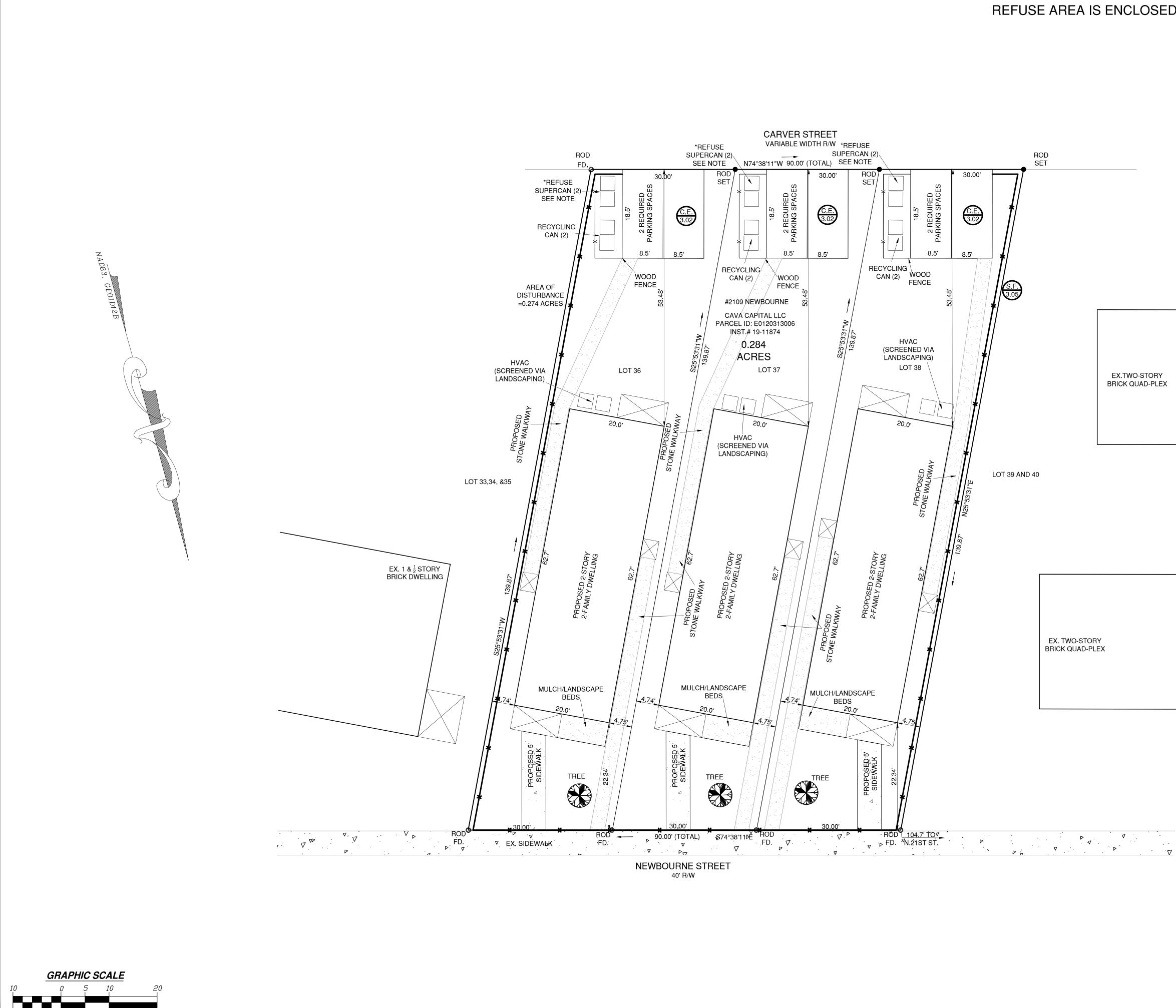
SS OF 4*Y BE* APPF CONTROLLING EROSION AND SEDIMENT PLAN CANNOT BE CARRIED OUT.

PERMANENT OR TEMPORARY SOIL STAE SEVEN DAYS AFTER FINAL GRADE IS RE STABILIZATION SHALL BE APPLIED WITH FINAL GRADE BUT WILL REMAIN DORMA PERMANENT STABILIZATION SHALL BE A MORE THAN ONE YEAR.

- ALL WATER METERS WHOSE ELEVATION IS AT 122.00 OR BELOW WILL REQUIRE INDIVIDUAL PRESSURE REGULATORS TO BE INSTALLED ON THE CUSTOMERS SIDE OF THE WATER METER. SEWER
- 14. DATUM FOR ALL ELEVATIONS IS NAVD88. 15. ALL WORK SHALL BE DONE IN ACCORDANCE WITH THE CURRENT SANITARY SEWER SPECIFICATIONS OF THE CITY OF RICHMOND. ALL WORK SHALL BE SUBJECT TO INSPECTION BY CITY OF RICHMOND INSPECTORS. IT SHALL BE THE CONTRACTOR'S RESPONSIBILITY TO NOTIFY THE PROPER COUNTY OFFICIALS 48 HOURS PRIOR TO START OF WORK. A PRECONSTRUCTION MEETING BETWEEN CONTRACTOR AND ENGINEER WILL BE MANDATORY.
- GRADE STAKES WILL BE SET BY TOWNES P.C. COPIES OF CUT SHEETS WILL BE SENT TO THE CITY OF RICHMOND. PIPE STRENGTHS TO BE AS FOLLOWS: A. PVC ASTM D3034, SDR - 35.
- B. EXCEPT AS SHOWN ON PROFILE. 18. ALL MANHOLES TO BE PRECAST CONCRETE.
- JOB SHALL BE BID ON A UNIT PRICE BASIS. ALL EXCAVATION SHALL BE UNCLASSIFIED. 19 20. EXISTING UTILITIES WHERE SHOWN, ARE APPROXIMATE ONLY. CONTRACTOR SHALL VERIFY ALL SUCH LOCATIONS BEFORE START OF
- 21. ALL PIPE BEDDING TO BE CLASS B EXCEPT AS SHOWN FOR PLASTIC PIPE. 22. ALL SANITARY SEWER LINES WITH LESS THAT 6' OF COVER WILL BE MADE OF DUCTILE IRON PIPE IF WITHIN A RIGHT OF WAY.

be per the current edition of the Virginia Erosion and Sediment Control Handbook. Kes, sediment barriers, and other measures intended to trap sediment on-site, must be ade functional before upslope land disturbance takes place. Stabilization measures shall be kes, and diversions immediately after installation. I shall be applied to denuded areas within seven (7) days after final grade is reached on any I shall be applied within seven (7) days to denuded areas that may not be at final grade, I than thirty (30) days. Permanent stabilization shall be applied to areas that are to be left be stabilized or protected with sediment trapping measures. The applicant is responsible for ization of all soil stockpiles on-site, as well as soil intentionally transported from the site. totonally operable during construction, shall be protected so that sediment laden water cannot	LATITUDE: <u>37.5490023</u> LONGITUDE: <u>-77.4080155</u> RECEIVING CHANNEL / WATERS: <u>JAMES</u> VAHU6 WATERSHED CODE: <u>JL01</u>	<u>RIVER</u>	
ng filtered or otherwise treated to remove sediment. a continuing review and evaluation of the erosion and sediment control methods used and program and shall direct changes to be made if deemed necessary.	SIT	TE SUMMARY AND NOTE	S
SEEDING SCHEDULE	1. OWNER / DEVELOPERCAVA 2. PARCEL ID'S E01203 3. SITE ADDRESS	313006	
SIDE SLOPES WHICH ARE NOT TO BE PAVED SHALL BE SEEDED UNTIL A GOOD DANCE WITH THE FOLLOWING: IMESTONE OR EQUIVALENT EQUIVALENT PER 1,000 SQ. FT. SH APRIL 30; SPRING OATS (2.5 LBS. PER 1,000 SQ. FT.) AUGUST 1; WEEPING LOVE GRASS AT (2 OZ. PER 1,000 SQ. FT. MIXED WITH 1 EEDING. JGH NOVEMBER 15; TALL FESCUE (KY 31) AT (1.5 LBS. PER 1,000 SQ. FT.) SSUES IS THE DIRECTOR OF PLANNING. THE "CITY INSPECTOR" FOR PUBLIC THE DIRECTOR OF PUBLIC WORKS OR HIS REPRESENTATIVE. ON AND SEDIMENT CONTROL NOTES UDICATED, ALL VEGATATIVE AND STRUCTURAL EROSION AND RACTICES WILL BE CONSTRUCTED AND MAINTAINED ACCORDING DS AND SPECIFICATIONS OF THE VIRGINIA EROSION AND ANDBOOK AND VIRGINIA REGULATIONS VR 625-05-00 EROSION AND EGULATIONS. AUTHORITY MUST BE NOTIFIED ONE WEEK PRIOR TO THE ONFERENCE, ONE WEEK PRIOR TO THE COMMENCEMENT OF LAND	 5. SITE AREA		NG TELEPHONE, (
ONFERENCE, ONE WEEK PRIOR TO THE COMMENCEMENT OF LAND AND ONE WEEK PRIOR TO FINAL INSPECTION. IMENT CONTROL MEASURES ARE TO BE PLACED PRIOR TO OR I CLEARING.		LEGEND	
AVED EROSION AND SEDIMENT CONTROL PLAN SHALL BE TE AT ALL TIMES. G LAND DISTUBING ACTIVITIES IN AREAS OTHER THAN PLANS (INCLUDING, BUT NOT LIMITED TO, OFF-SITE BORROW OR DNTRACTOR SHALL SUBMIT A SUPPLEMENTARY EROSION CONTROL TOR REVIEW AND APPROVAL BY THE PLAN Y. RESPONSIBLE FOR INSTALLATION OF ANY ADDITIONAL ASURES NECESSARY TO PREVENT EROSION AND SEDIMENTATION WE PLAN APPROVING AUTHORITY. S ARE TO DRAIN TO APPROVED SEDIMENT CONTROL ES DURING LAND DISTURBING ACTIVITIES AND DURING SITE FINAL STABILIZATION IS ACHIEVED. OPERATIONS, WATER WILL BE PUMPED INTO AN APPROVED ALL INSPECT ALL EROSION CONTROL MEASURES TER EACH RUNOFF-PRODUCING RAINFALL EVENT. ANY NECESSARY TO MAINTAIN THE EFFECTIVENESS OF THE EROSION CONTROL DE IMMEDITATELY. CONTINUING REVIEW AND EVALUATION OF THE METHOD USED ESS OF THE EROSION CONTROL PLAN. THE APPROVED ENSION MAY BE AMENDED BY THE PLAN APPROVING AUTHORITY IF ON-SITE IE APPROVED CONTROL MEASURES ARE NOT EFFECTIVE IN DIMENTATION OR BECAUSE OF CHANGED CIRCUMSTANCES THE DIL STABILIZATION SHALL BE APPLIED TO DENUDED AREAS WITHIN DE IS REACHED ON ANY PORTION OF THE SITE. TEMPORARY SOIL DIMENTATION OR BECAUSE OF CHANGED CIRCUMSTANCES THE DIL STABILIZATION SHALL BE APPLIED TO DENUDED AREAS WITHIN DE IS REACHED ON ANY PORTION OF THE SITE. TEMPORARY SOIL ED WITHIN SEVEN DAYS TO DENUDED AREAS THAT MAY NOT BE AT DORMANT (UNDISTURBED) FOR LONGER THAN 30 DAYS. LL BE APPLIED TO AREAS THAT ARE TO BE LEFT DORMANT FOR	ROAD & DRAINAGE Image: Culvert or storm sewer (with structure no.) Image: Culvert or storm sewer Image: Culvert or sewer Image: Culvert or	SEWER SS	EROSIO EROSION CONTROL D EROSION AND SEDIM $\begin{array}{c} S.A.F.\\ 3.01 \end{array} \bullet \bullet \\ \hline \hline$

EST		NEWBOURNE STREET SITE		2463 boulevard	coloriial rieigriis, va 23034 telephone: 804.520.9015 facsimile: 804.520.9016 email: cctownes@townespc.com	townes consulting engineers, planners, land surveyors
		ON MAP: 1" = 2000'		A start we	ALTH OF PRAN	77
	APPLICANT'S NAME: CA				C. Comes, II	a
	ZONING & CASE #: R-			2	c. No.39518 / 23 / 2022	
	PLANNING COMMISSION	APPROVAL DATE:			SIONAL ENGLIN	
	CITY APPROVAL:					
	2. SEWER: 3. WATER:	DL:				
	4. ROAD & DRAINAGE			E E	T REQUEST VIRGINIA	
		EX TO SHEETS		S	RE IRG	
	SHEET # LATEST REVISION DATE			Ш), <	SHEE ⁻
	C-1 C-2	COVER SHEET SITE LAYOUT		E E		SH SH
		SHELATOOT			ШЩ	
DMMUNITY PANEL				2109 NEWB	SPECIAL USE PERMIT F CITY OF RICHMOND, VII	COVER
E, CATV, AND GAS.					DATE:	
AD ENTRANCE ONLY.					JARY 17, 2022 SCALE:	
					N/A	
					CT NUMBEF	<pre>{:</pre>
				DES	IGN TEAM:	
					TOWNES, II, P.E., ECT MANAGER	L.S.
					T.S.G. DRAWN BY:	
SION CONTROL				C	HECKED BY:	
OL DEVICES AS PER VIRGINIA DIMENT CONTROL HANDBOOK				RE	VISIONS:	
SAFETY FENCE	PRO	JECT NAME		REV. DATE: 1 3-9-2022	ITEM: CITY COMMEN	TS
CONSTRUCTION ENTRANCE	2109 NEW	BOURNE STREET		1 5-23-2022	CITY COMMEN	TS
INLET PROTECTION	CONTAC					
CULVERT INLET PROTECTION	DEVELOPER NAME: CAV					
DIVERSION DIKE	ADDRESS: 5310 MARKEL	ROAD SUITE 104		property of town	d the design shown es, pc. The reprodu r use of this drawing	uction,
1	RICHMOND, VIRGINIA 23230			written consent infringement will	is prohibited and an be subject to legal	y action.
TEMPORARY SEDIMENT TRAP	CONTACT PERSON: AM,			© 2022	tov	wnes, pc
	TELEPHONE: <u>(804) 385-65</u> FACSIMILE:					
					SHEET	



<i>10</i>	0		5 I	10	
	l inch) =	10	feet	

*NOTE: OPAQUE SCREENING TO BE PROVIDED UNLESS REAR YARD AND REFUSE AREA IS ENCLOSED WITH OPAQUE PRIVACY FENCE

2463 boulevard 2463 boulevard colonial heights, va 23834 telephone: 804.520.9015 facsimile: 804.520.9016 email: cctownes@townespc.co	consulting engineers, planners, land surveyors			
CHARLES C. TOWNES, II Lic. No.39518 5/23/2022	Ł			
2109 NEWBOURNE STREET SPECIAL USE PERMIT REQUEST CITY OF RICHMOND, VIRGINIA	SITE LAYOUT			
DATE: JANUARY 17, 2022 SCALE:				
PROJECT NUMBER:				
 DESIGN TEAM:				
CHARLES C. TOWNES, II, P.E., L. PROJECT MANAGER	<u>S.</u>			
T.S.G. DRAWN BY:				
CHECKED BY: REVISIONS:				
REV. DATE: ITEM: 1 3-9-2022 CITY COMMENTS 1 5-23-2022 CITY COMMENTS				
This drawing and the design shown is property of townes, pc. The reproduct copying, or other use of this drawing v written consent is prohibited and any infringement will be subject to legal act © 2022 town	tion, vithout :tion.			
© 2022 town	es, pc			

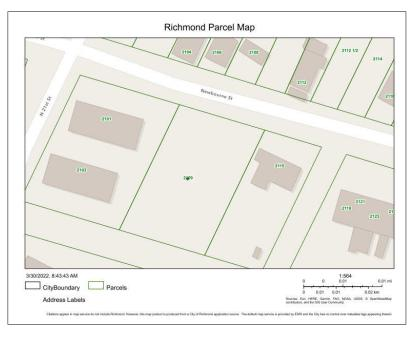
CAVA COMPANIES

AREA CALCULATIONS PER BUILDING

Heated Area 1st Floor Livable UNIT A	
1st Floor Livable UNIT A	624 SF
1st Floor Livable UNIT B	
1st Floor Livable UNIT B	624 SF
2nd Floor Livable UNIT A	
2nd Floor Livable UNIT A	624 SF
2nd Floor Livable UNIT B	
2nd Floor Livable UNIT B	625 SF
	2498 SF
Total: 4	2498 SF




2109 Newbourne st.

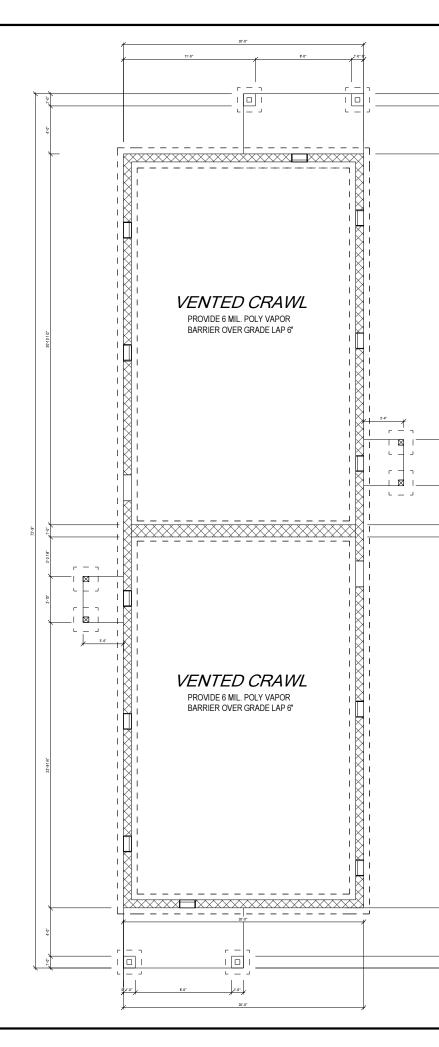





COPYRIGHT NOTICE

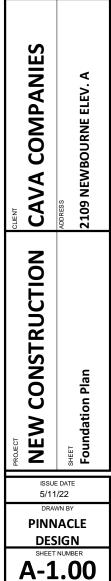
APPROVAL SET NOT FOR CONSTRUCTION











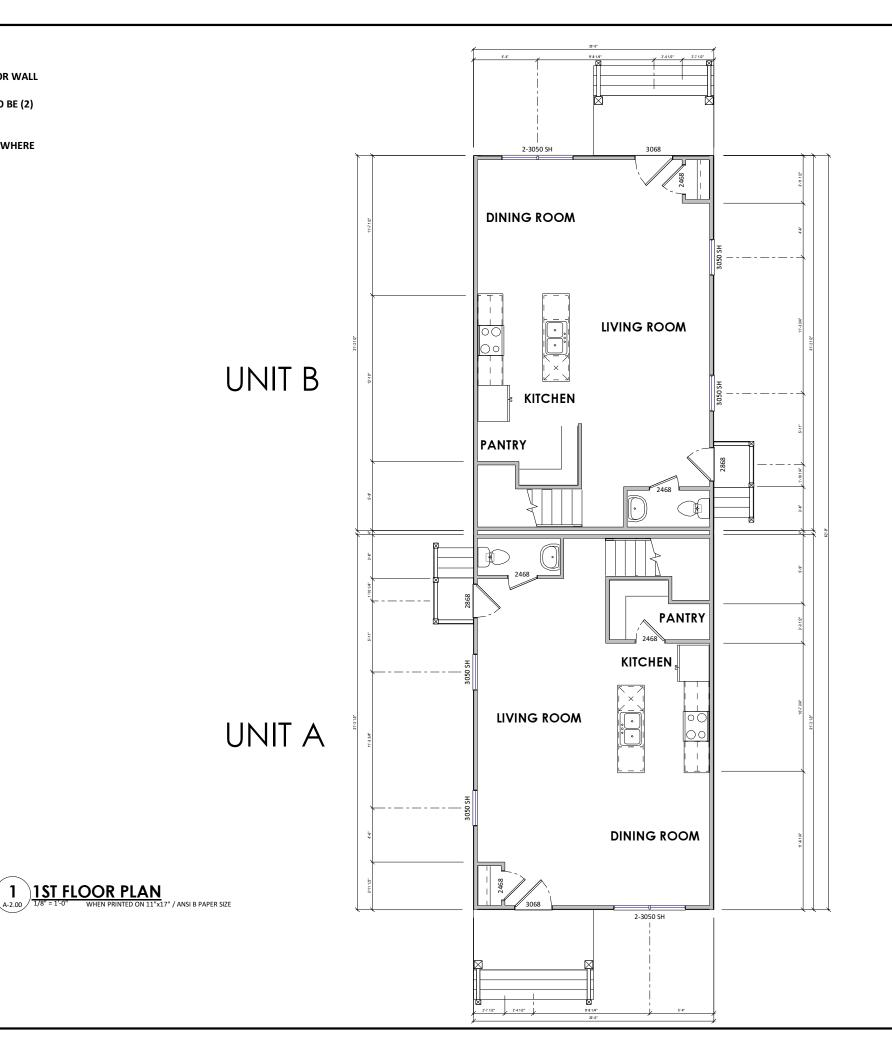


1. ALL DIMENSIONS ARE FROM OUTSIDE EDGE OF EXTERIOR WALL SHEATHING OR FACE OF STUD, U.N.O.

2. ALL DOOR & WINDOW HEADERS IN EXTERIOR WALLS TO BE (2) 2X8 U.N.O.

3. ALL INTERIOR DOOR HEADERS TO BE (2) 2X4, U.N.O.

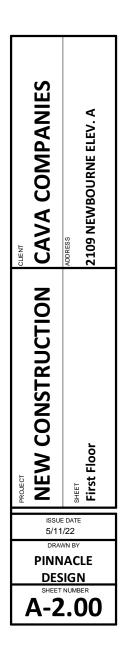
4. PROVIDE PRESSURE TREATED LUMBER @ HOUSE BAND WHERE ALL DECK, PORCH & APPURTENANCES ARE CONNECTED.



C Copyright 2022 This Drawings and Design in-whole or in-part shall not be reproduced or copied without written permisson from Cava Companies.

A-2.00

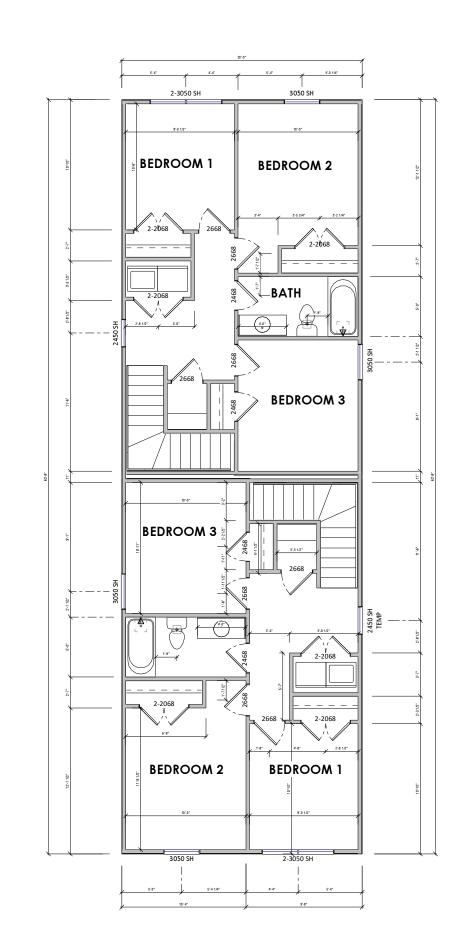




NOTE:

- 1. ALL DIMENSIONS ARE FROM OUTSIDE EDGE OF EXTERIOR WALL SHEATHING OR FACE OF STUD, U.N.O.
- 2. ALL DOOR & WINDOW HEADERS IN EXTERIOR WALLS TO BE (2) 2X8 U.N.O.
- 3. ALL INTERIOR DOOR HEADERS TO BE (2) 2X4, U.N.O.
- 4. PROVIDE PRESSURE TREATED LUMBER @ HOUSE BAND WHERE
- ALL DECK, PORCH & APPURTENANCES ARE CONNECTED.

Per Section R310 of the 2015 VA Residential Code, basements, habitable attics, and every sleeping room must have at least one operable emergency escape and rescue opening. The sill height shall be not more than 44" to the bottom of the clear opening. Openings not on grade level shall have a min. net clear opening of 5.7sf. The min clear opening height shall be 24". The min clear opening width shall be 20".

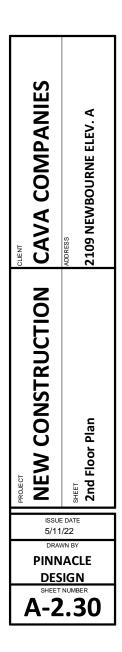



UNIT B

UNIT A



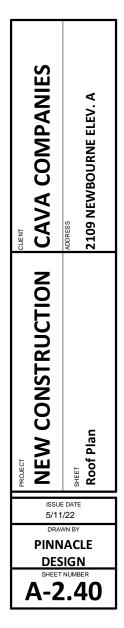






permisson from Cava Companies.





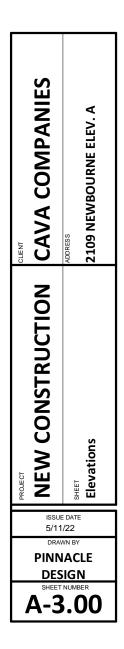






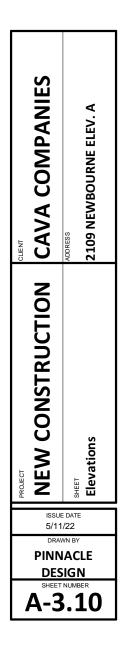


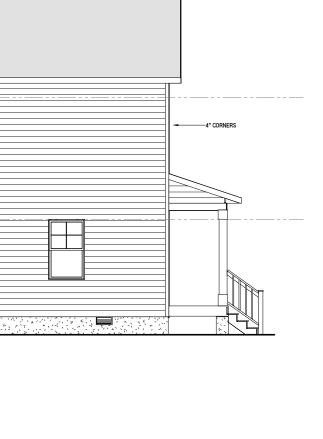












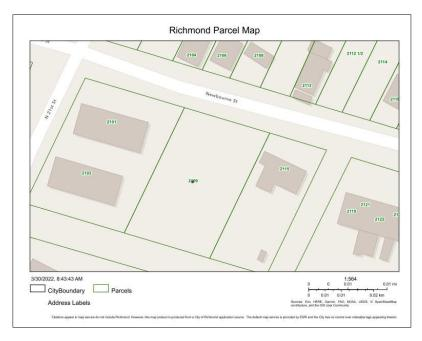
CAVA COMPANIES

AREA CALCULATIONS

Heated Area	
1st Floor Livable UNIT A	
1st Floor Livable UNIT A	624 SF
1st Floor Livable UNIT B	
1st Floor Livable UNIT B	624 SF
2nd Floor Livable UNIT A	
2nd Floor Livable UNIT A	624 SF
2nd Floor Livable UNIT B	
2nd Floor Livable UNIT B	625 SF
	2498 SF
Total: 4	2498 SF




2109 Newbourne st.

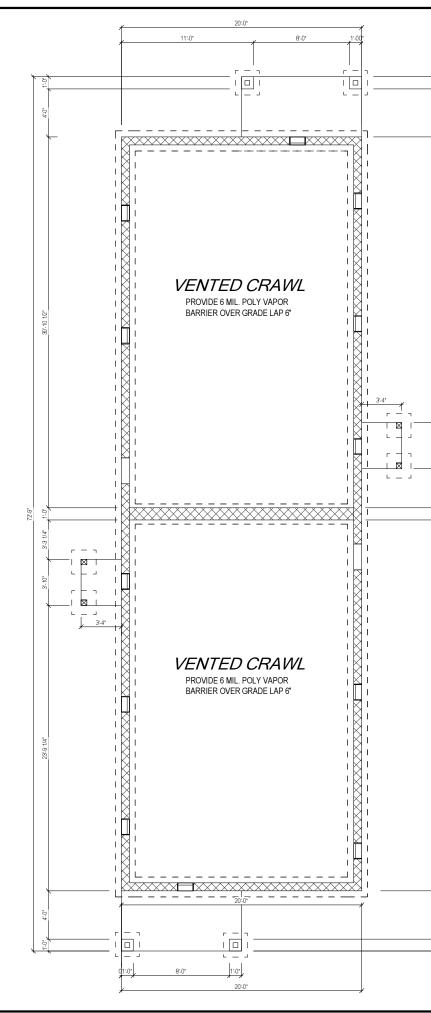


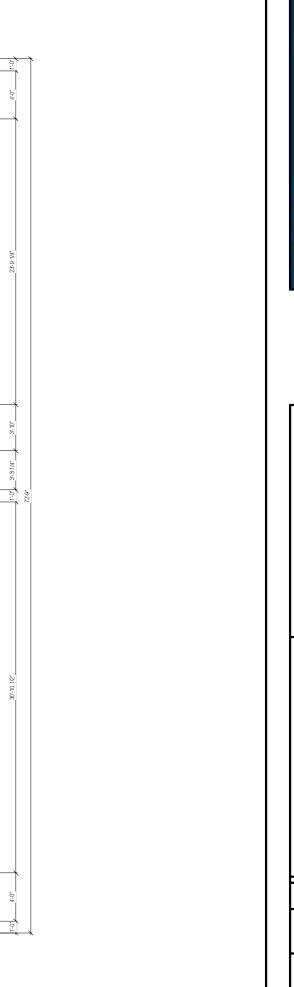


COPYRIGHT NOTICE

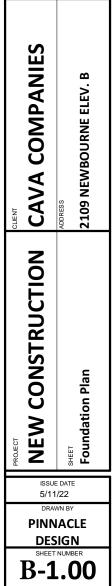
APPROVAL SET NOT FOR CONSTRUCTION











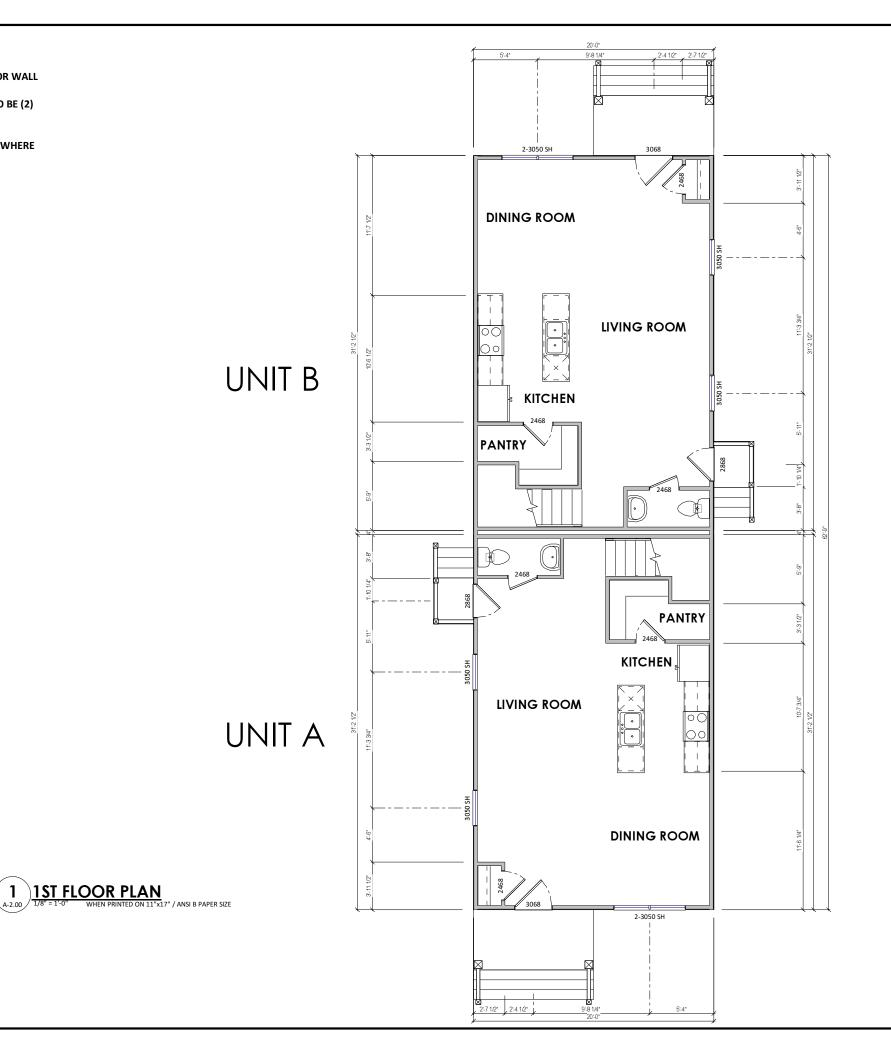


1. ALL DIMENSIONS ARE FROM OUTSIDE EDGE OF EXTERIOR WALL SHEATHING OR FACE OF STUD, U.N.O.

2. ALL DOOR & WINDOW HEADERS IN EXTERIOR WALLS TO BE (2) 2X8 U.N.O.

3. ALL INTERIOR DOOR HEADERS TO BE (2) 2X4, U.N.O.

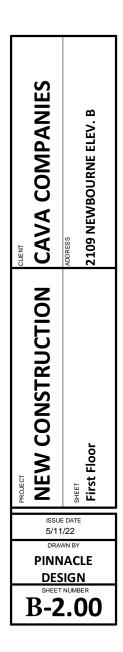
4. PROVIDE PRESSURE TREATED LUMBER @ HOUSE BAND WHERE ALL DECK, PORCH & APPURTENANCES ARE CONNECTED.



C Copyright 2022 This Drawings and Design in-whole or in-part shall not be reproduced or copied without written permisson from Cava Companies.

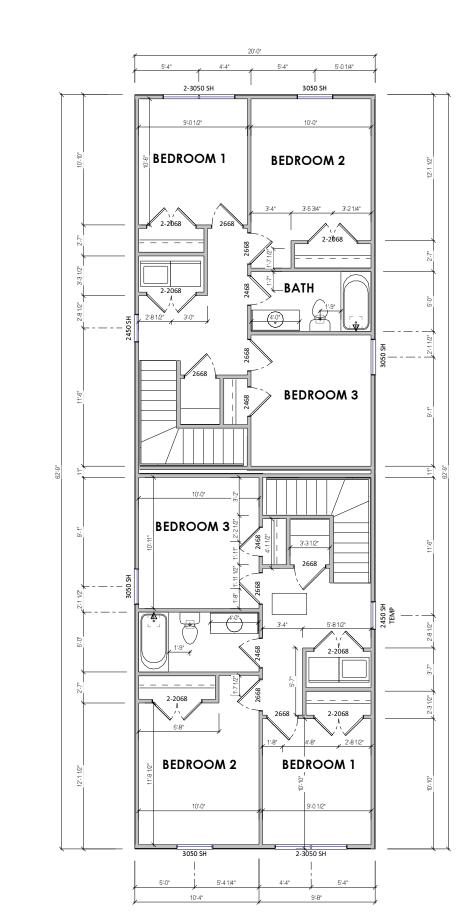
A-2.00





- NOTE:
- 1. ALL DIMENSIONS ARE FROM OUTSIDE EDGE OF EXTERIOR WALL SHEATHING OR FACE OF STUD, U.N.O.
- 2. ALL DOOR & WINDOW HEADERS IN EXTERIOR WALLS TO BE (2) 2X8 U.N.O.
- 3. ALL INTERIOR DOOR HEADERS TO BE (2) 2X4, U.N.O.
- 4. PROVIDE PRESSURE TREATED LUMBER @ HOUSE BAND WHERE
- ALL DECK, PORCH & APPURTENANCES ARE CONNECTED.

Per Section R310 of the 2015 VA Residential Code, basements, habitable attics, and every sleeping room must have at least one operable emergency escape and rescue opening. The sill height shall be not more than 44" to the bottom of the clear opening. Openings not on grade level shall have a min. net clear opening of 5.7sf. The min clear opening height shall be 24". The min clear opening width shall be 20".

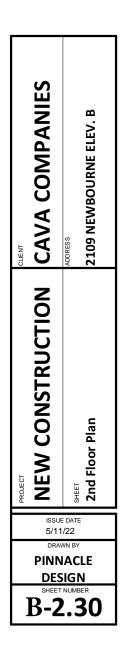


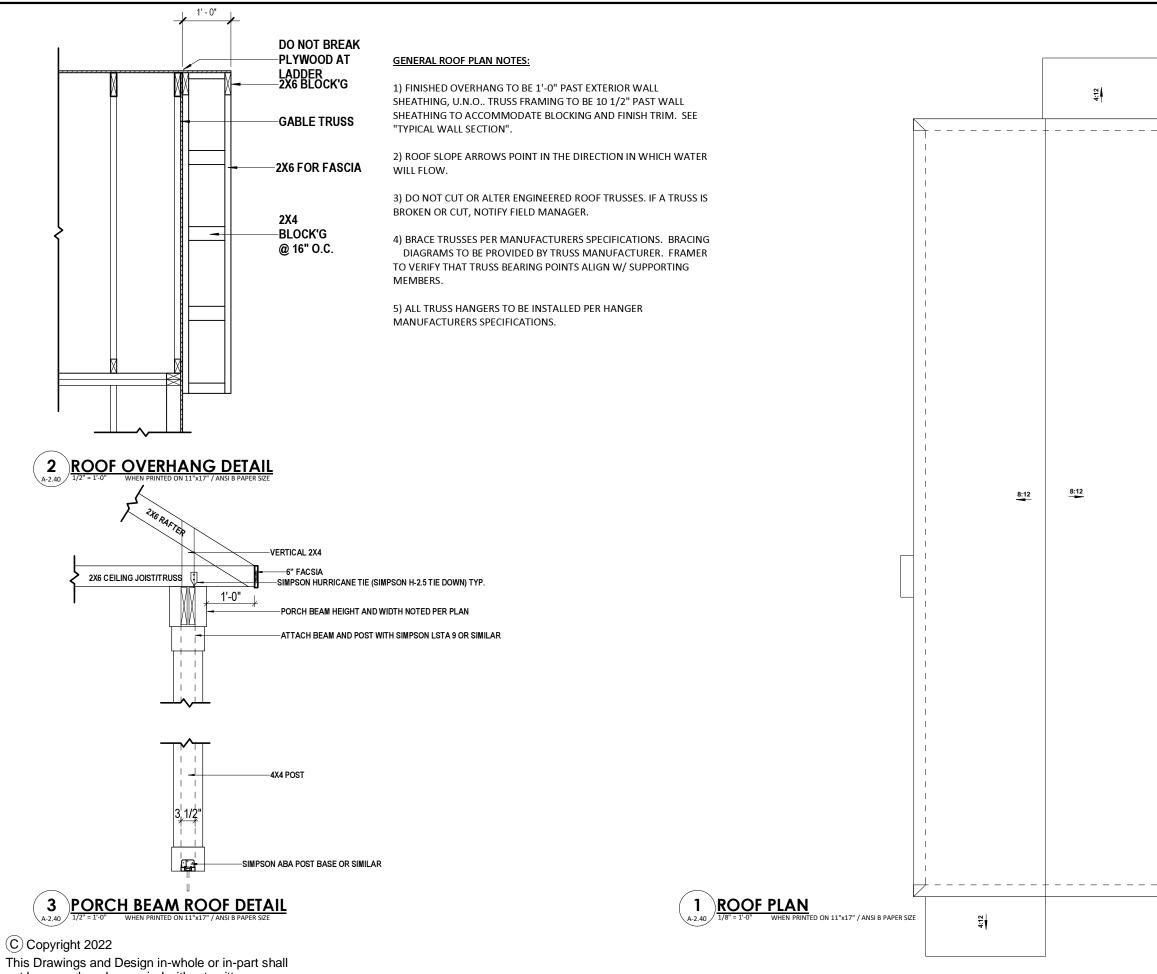
UNIT B

UNIT A








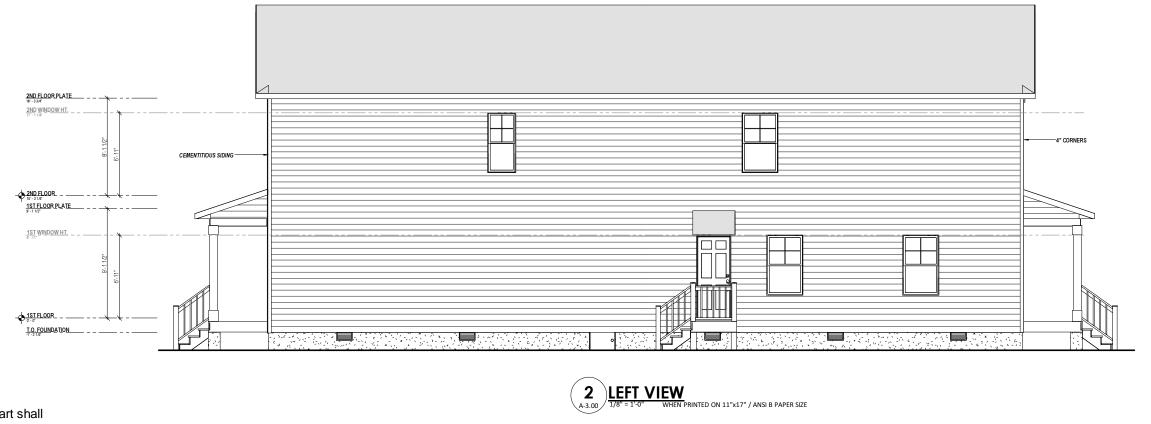


not be reproduced or copied without written permisson from Cava Companies.



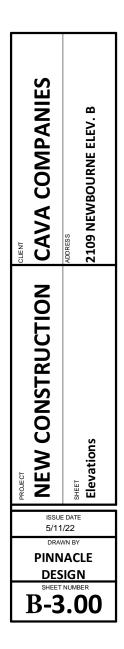























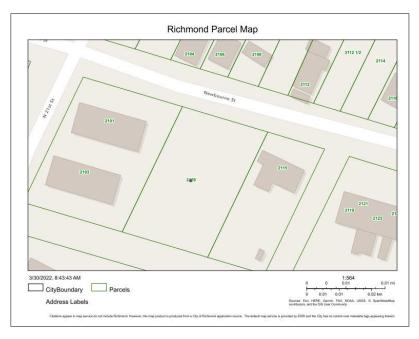
CAVA COMPANIES

AREA CALCULATIONS

Heated Area	
1st Floor Livable UNIT A	
1st Floor Livable UNIT A	624 SF
1st Floor Livable UNIT B	
1st Floor Livable UNIT B	624 SF
2nd Floor Livable UNIT A	
2nd Floor Livable UNIT A	624 SF
2nd Floor Livable UNIT B	
2nd Floor Livable UNIT B	625 SF
	2498 SF
Total: 4	2498 SF



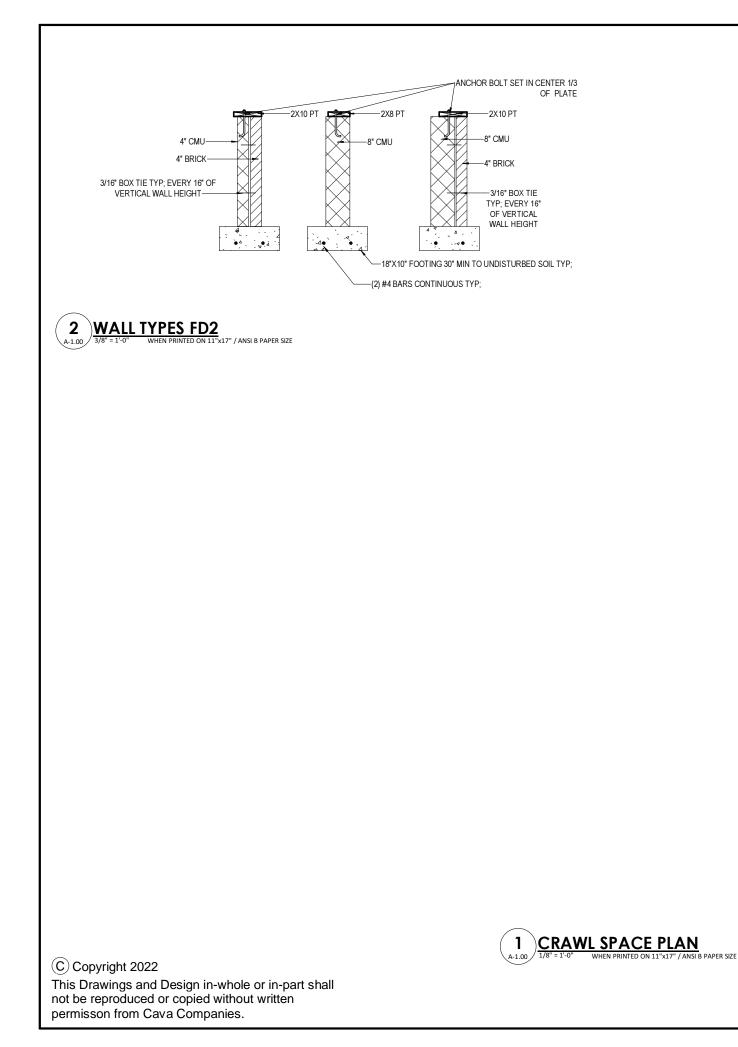
2109 Newbourne st.

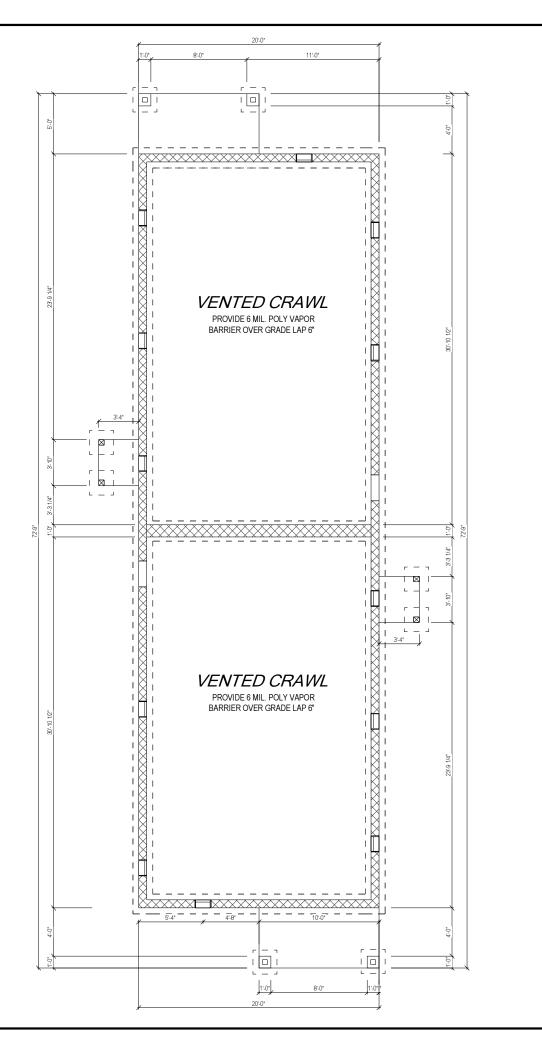





COPYRIGHT NOTICE

APPROVAL SET NOT FOR CONSTRUCTION

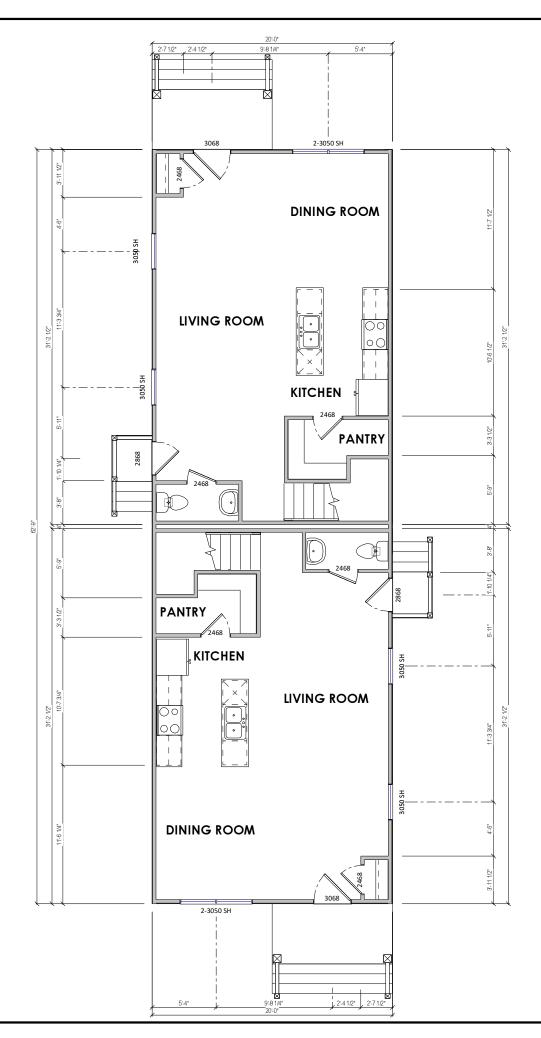






NOTE:

- 1. ALL DIMENSIONS ARE FROM OUTSIDE EDGE OF EXTERIOR WALL SHEATHING OR FACE OF STUD, U.N.O.
- 2. ALL DOOR & WINDOW HEADERS IN EXTERIOR WALLS TO BE (2) 2X8 U.N.O.
- 3. ALL INTERIOR DOOR HEADERS TO BE (2) 2X4, U.N.O.
- 4. PROVIDE PRESSURE TREATED LUMBER @ HOUSE BAND WHERE ALL DECK, PORCH & APPURTENANCES ARE CONNECTED.






C Copyright 2022 This Drawings and Design in-whole or in-part shall not be reproduced or copied without written permisson from Cava Companies.

UNIT B

UNIT A

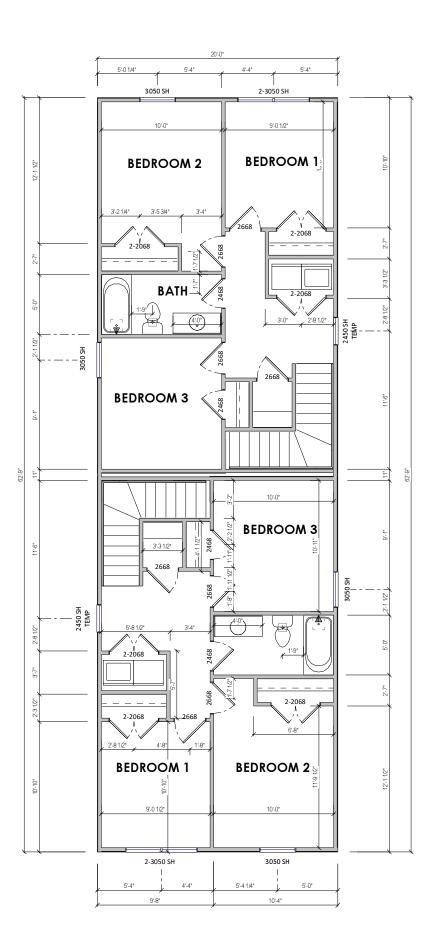




NOTE:

- 1. ALL DIMENSIONS ARE FROM OUTSIDE EDGE OF EXTERIOR WALL SHEATHING OR FACE OF STUD, U.N.O.
- 2. ALL DOOR & WINDOW HEADERS IN EXTERIOR WALLS TO BE (2) 2X8 U.N.O.
- 3. ALL INTERIOR DOOR HEADERS TO BE (2) 2X4, U.N.O.
- 4. PROVIDE PRESSURE TREATED LUMBER @ HOUSE BAND WHERE
- ALL DECK, PORCH & APPURTENANCES ARE CONNECTED.

Per Section R310 of the 2015 VA Residential Code, basements, habitable attics, and every sleeping room must have at least one operable emergency escape and rescue opening. The sill height shall be not more than 44" to the bottom of the clear opening. Openings not on grade level shall have a min. net clear opening of 5.7sf. The min clear opening height shall be 24". The min clear opening width shall be 20".






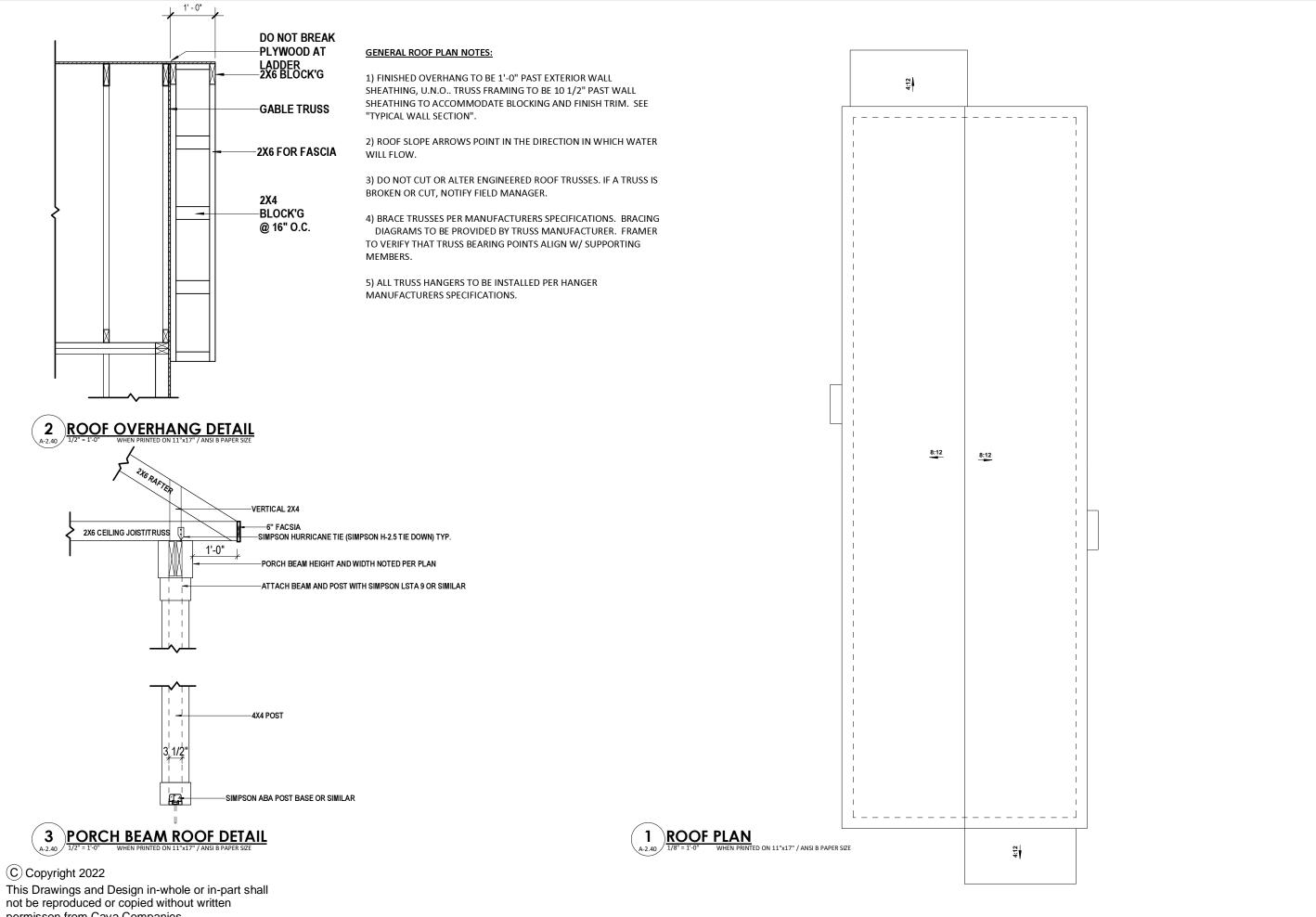
C Copyright 2022 This Drawings and Design in-whole or in-part shall not be reproduced or copied without written permisson from Cava Companies.

UNIT B

UNIT A







permisson from Cava Companies.



	ADDRESS 2109 NEWBOURNE ELEV. C			
	^{внет} Roof Plan			
ISSUE DATE 4/4/22				
DRAWN BY PINNACLE				
DESIGN SHEET NUMBER				

