





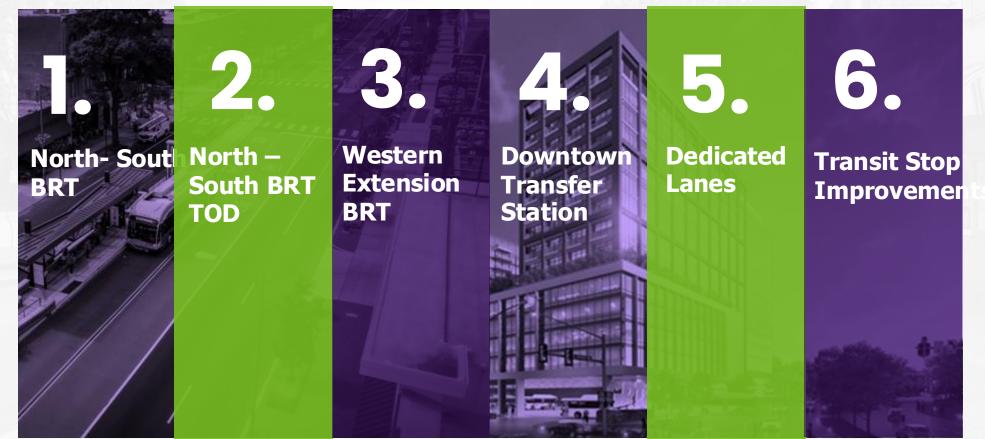
GRIC

CAPITAL PROJECTS UPDATE

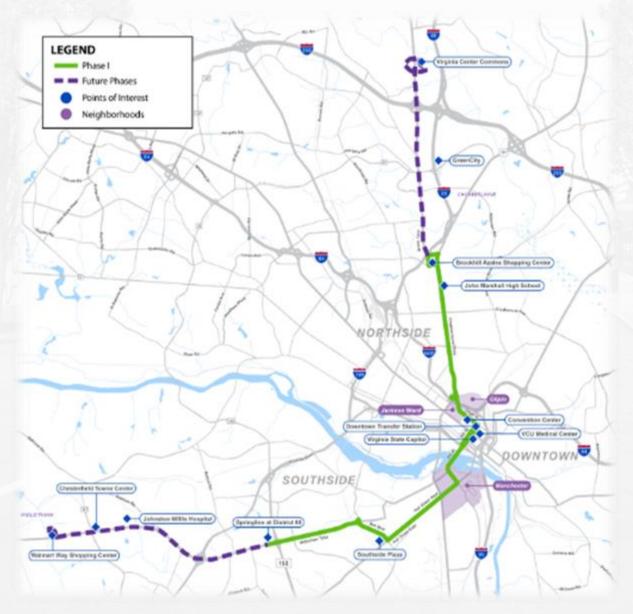
City of Richmond Land Use Committee Update June 17, 2025

Agenda

Permanent
Downtown
Transfer Station



North-South BRT




- Proposed new Pulse line traveling N/S
- Operational goal 2031

North-South BRT

Project Schedule





North-South BRT TOD

- Complementary planning study to identify 6 sites for transit-oriented development on the proposed N/S Pulse line.
- In progress to be complete by June 2026.

Parham Rd NORTH **Hungary Spring Rd** Wistar Rd Hungary Spring Rd Glenside Dr 64 Glenside Dr Forest Ave/Dickens Rd Dickens Rd Forest Ave Horsepen Rd/Falmouth St Pulse Western Extension Horsepen Rd Extensión hacia el oeste de Pulse Libbie Ave **Existing Pulse BRT Route** Willow Lawn Dr Ruta actual de Pulse BRT Potential Station Location Willow Lawn Station Posibles ubicaciones de las estaciones Staples Mill Station **Existing Pulse BRT Station** Estación actual de Pulse BRT

Western Extension BRT

- Extension to Parham on Pulse
 - Preliminary Engineering/Engineering
 - Public engagement
 - Environmental Impact
 - Operational Goal 2029

Permanent Downtown Transfer Station





Recent Progress:

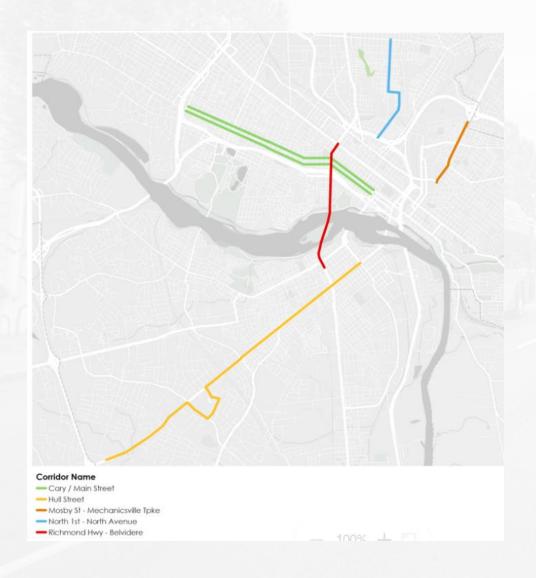
- City executed MOU authorizing GRTC to use the site (January 13, 2025)
- Applied for BUILD grant for construction (FTA) (January 2025)
- GRTC Board authorized solicitation support for RFQ (June 12, 2025)

Next Steps:

- Coordinate with FTA to conduct NEPA review and document potential significant environmental impacts
- Coordinate with the City of Richmond to prepare and release RFQ
- Coordinate with City on moving property to EDA
- Apply for additional local, state and federal grants to support the transit infrastructure component of the project
- Continue to coordinate with City of Richmond on design and advancing the plans



Dedicated Lane & Bus Priority Study



- Study Completed in September 2024 in coordination with City of Richmond
 - Identified additional dedicated lane on Pulse (14th Street)
 - Identified priority list of additional dedicated lanes for local routes



14th St (Broad to Main) Corridor

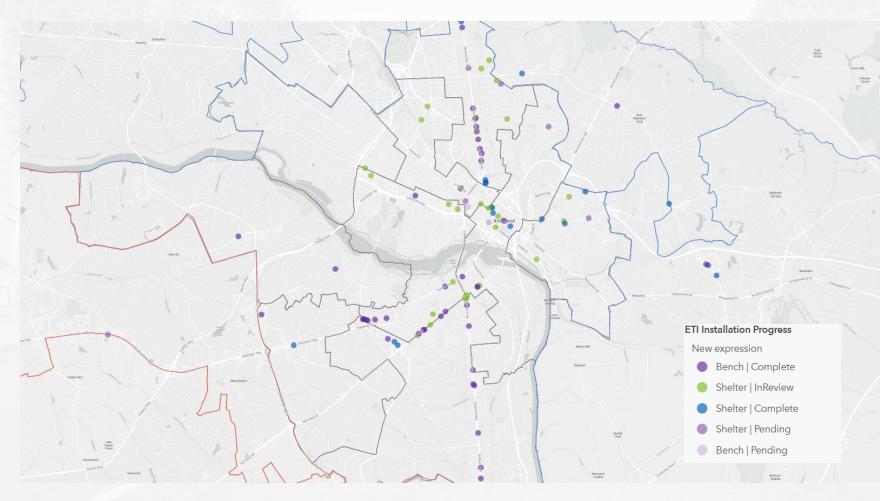


The 14th St corridor is identified as a priority for implementing dedicated lanes

Next Steps:

- GRTC to partner with the City of Richmond DPW to seek funding for implementation
- Apply for grants to undertake engineering

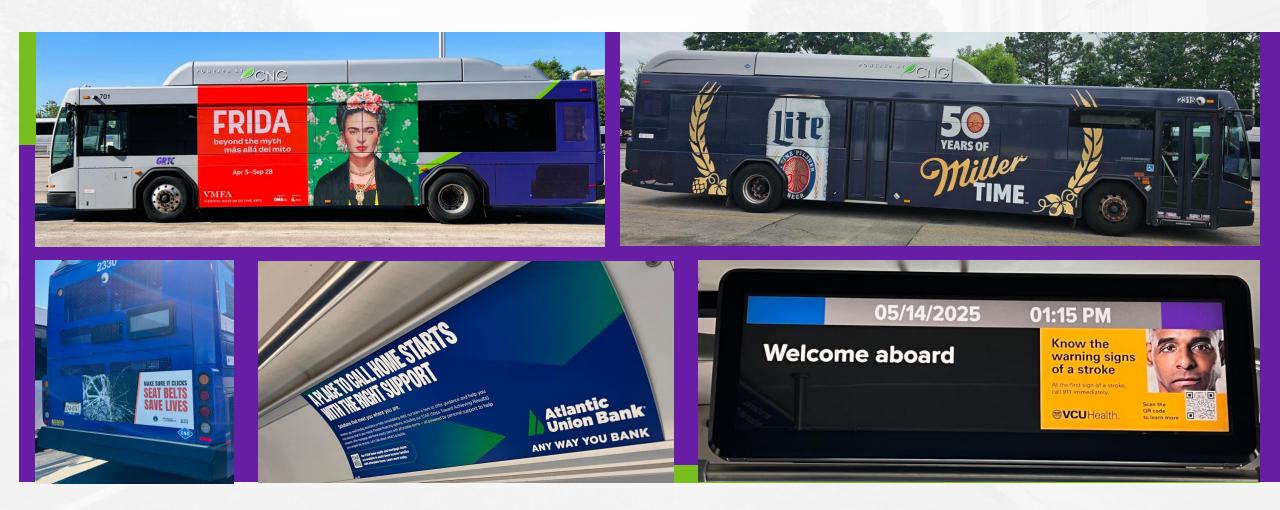
Transit Stop Improvements







Advertising and Franchise Agreement



Advertising and Franchise Agreement

















































Hanover Displays

NTS: Networking Technologies + Support


Plaugher & Associates Town of Ashland













Tap into

Tuesday, July 8 from 4:30PM - 7:30PM Main Street Station | 1500 E Main St, Richmond, VA

Official launch of 60-foot articulated Pulse buses and debut of our Transit Access Partnership (TAP), a collaborative effort focused on keeping transit zero fare and accessible for all.

- Ribbon Cutting & First Ride Step aboard GRTC's 60-foot articulated bus.
- Interactive Exploration Dive into tools, maps, and resources to help you make the most of local transit.
- Community Remarks Hear from local leaders and regional partners about why transit matters.
- Food Trucks, Networking & More Enjoy delicious local eats, connect with fellow supporters, and explore partner booths in a family-friendly atmosphere.

