

## The City of Richmond Department of Public Utilities Land Use Committee Meeting

Jonét Prévost-White February 21, 2017

Natural Gas • Water • Wastewater • Stormwater • Street Lighting We Touch People's Lives Every Day

#### Timeline

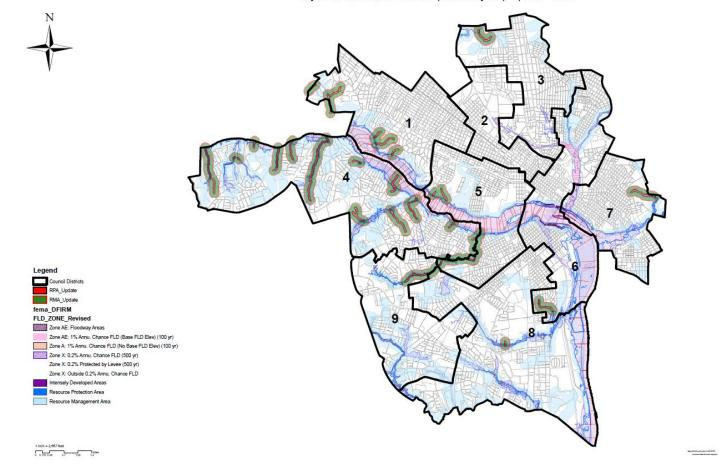
- March 18, 2015 met w/ GIS analyst to update ChesBay map
- March 16, 2016 DEQ Notice of State Prgm Review Changes
- April 1, 2016 Met with City Attorney to discuss ChesBay map update O & R
- June 29, 2016 Map Update O & R was drafted
- March 3, 2017 given notice of proposed Program Review
- Ches Bay Program Review: <u>scheduled for</u> <u>March 30, 2017</u>

	Locality:
PART Elemer	I ts of the Local Program (§ 9 VAC25-830-60)
Act and the elem with pro changes	rulations require local governments to "develop measuresnecessary to comply with the this Chapter." Among the measures that are required to be in place at the local level are nents listed in § 9VAC25-830-60. These elements are to be examined for consistency evious Chesapeake Bay Local Assistance Board (Board) approvals; to determine if to the program element have been made but not yet reviewed; and, evaluated to ne how each element is used in administering the local Chesapeake Bay Preservation Act
A. Che	sapeake Bay Preservation Area Map - § 9VAC25-830-60 1
1.	Does DEQ have a digital and/or hard copy of this CBPA Map? Digital Hard copy I If DEQ does not have a copy of the most current CBPA map, one must be obtained.
2.	When was the CBPA map approved by CBLAB?
3.	What is the date of the most current version of the locally adopted CBPA Map?
4.	Have there been amendments or revisions to the map that require DEQ approval that have not received that approval? Yes No If "Yes", list them:
5.	Is the map a general representation of CBPA lands, or is the CPBA map used as the final determining factor of CBPA locations?
б.	Are revisions to the CBPA map incorporated into the Plan of Development review process such that applicants are provided the most current information possible on the general location of CBPA lands? Yes No
7.	Do updates to the CBPA map require local Board or Council approval? Yes INO
8.	Are there any inconsistencies between the map and the local CBPA ordinance? Yes No

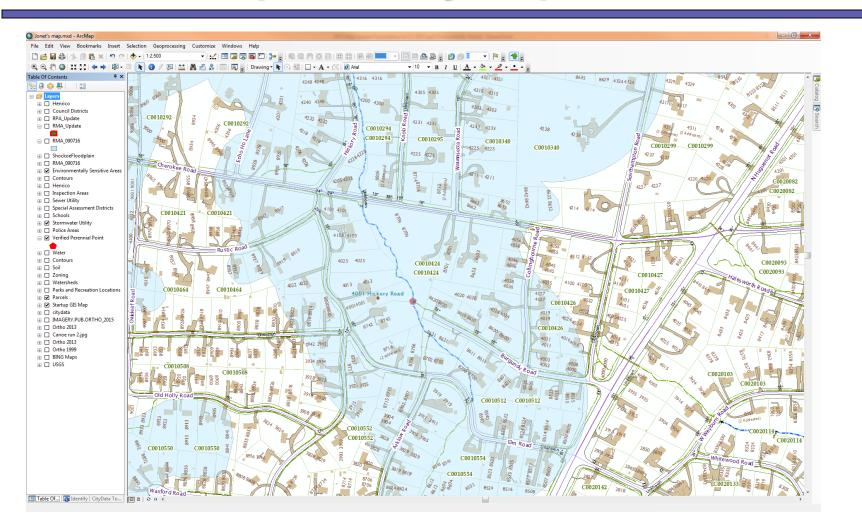
Natural Gas • Water • Wastewater • Stormwater • Street Lighting We Touch People's Lives Every Day



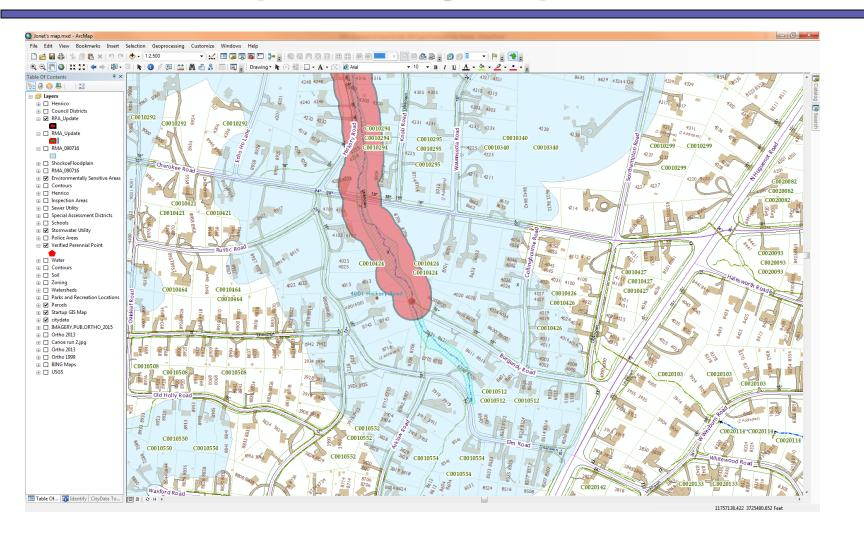
City of Richmond, DPU, Chesapeake Bay Map Update - 2016



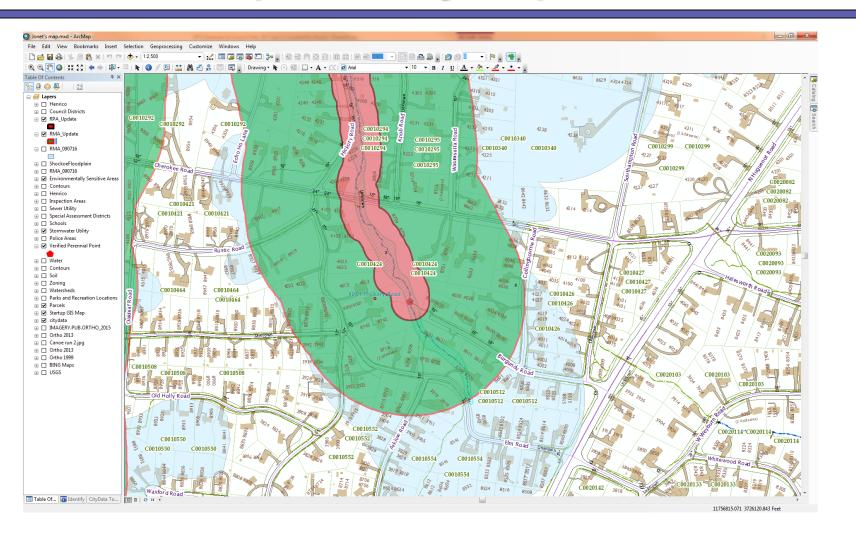




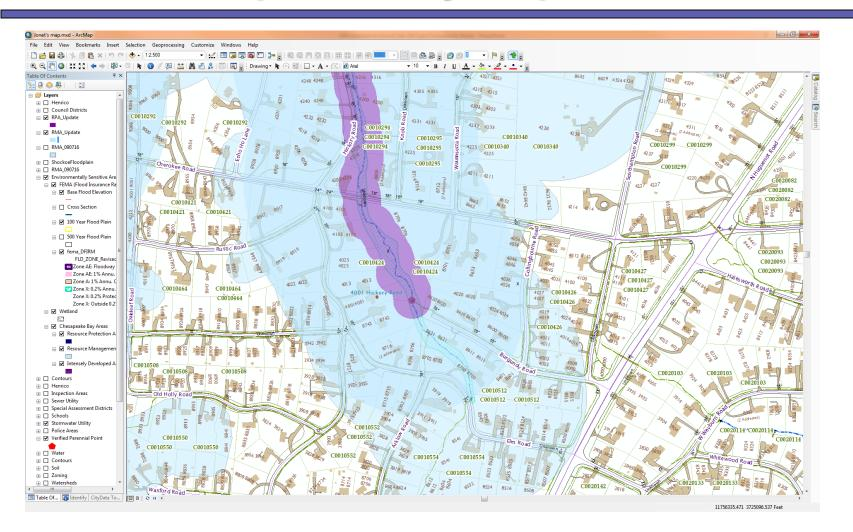

















Natural Gas • Water • Wastewater • Stormwater • Street Lighting We Touch People's Lives Every Day





- Land use tool to protect the environment
- Map is advisory to the land owner & development communities
- Map is a reflection of site-specific determinations
- Determinations are done by land owners/developers
- Map is a regulatory requirement for the program

# **Questions?**

