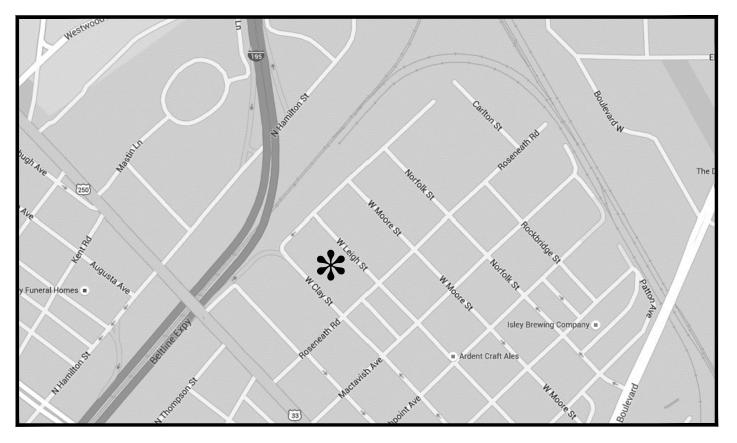
LOCATION MAP:



PROJECT DESCRIPTION:

THE PROPERTY IS IN THE M-1, LIGHT INDUSTRIAL ZONING DISTRICT, PER CITY OF RICHMOND ZONING MAP. THE PROJECT SITE IS BOUNDED BY ROSENEATH ROAD TO THE EAST, BELLEVILLE STREET TO THE WEST, AND WEST CLAY STREET TO THE SOUTH.

THE SITE WILL HAVE TWO NEW SIX-STORY BUILDINGS WITH 316-364 APARTMENTS AS WELL AS TENANT PARKING AND COMMERCIAL SPACES ON THE LOWER TWO LEVELS.

THE SITE IS NOT WITHIN THE 100-YEAR FLOOD PLAIN. CIVIL ENGINEER TO VERIFY THAT THE SITE IS NOT WITHIN THE LIMITS OF CHESAPEAKE BAY PRESERVATION AREAS.

DRAWING INDEX:

COVER SHEET	A000
SITE SURVEY	A001
FIRST FLOOR PLAN (WITH ARCHITECTURAL SITE PLAN)	A101
SECOND FLOOR PLAN	A102
THIRD FLOOR PLAN	A103
TYPICAL FLOOR PLAN	A104
SIXTH FLOOR PLAN	A105
PENTHOUSE PLAN	A106
BUILDING ELEVATION	A201
BUILDING ELEVATIONS	A202



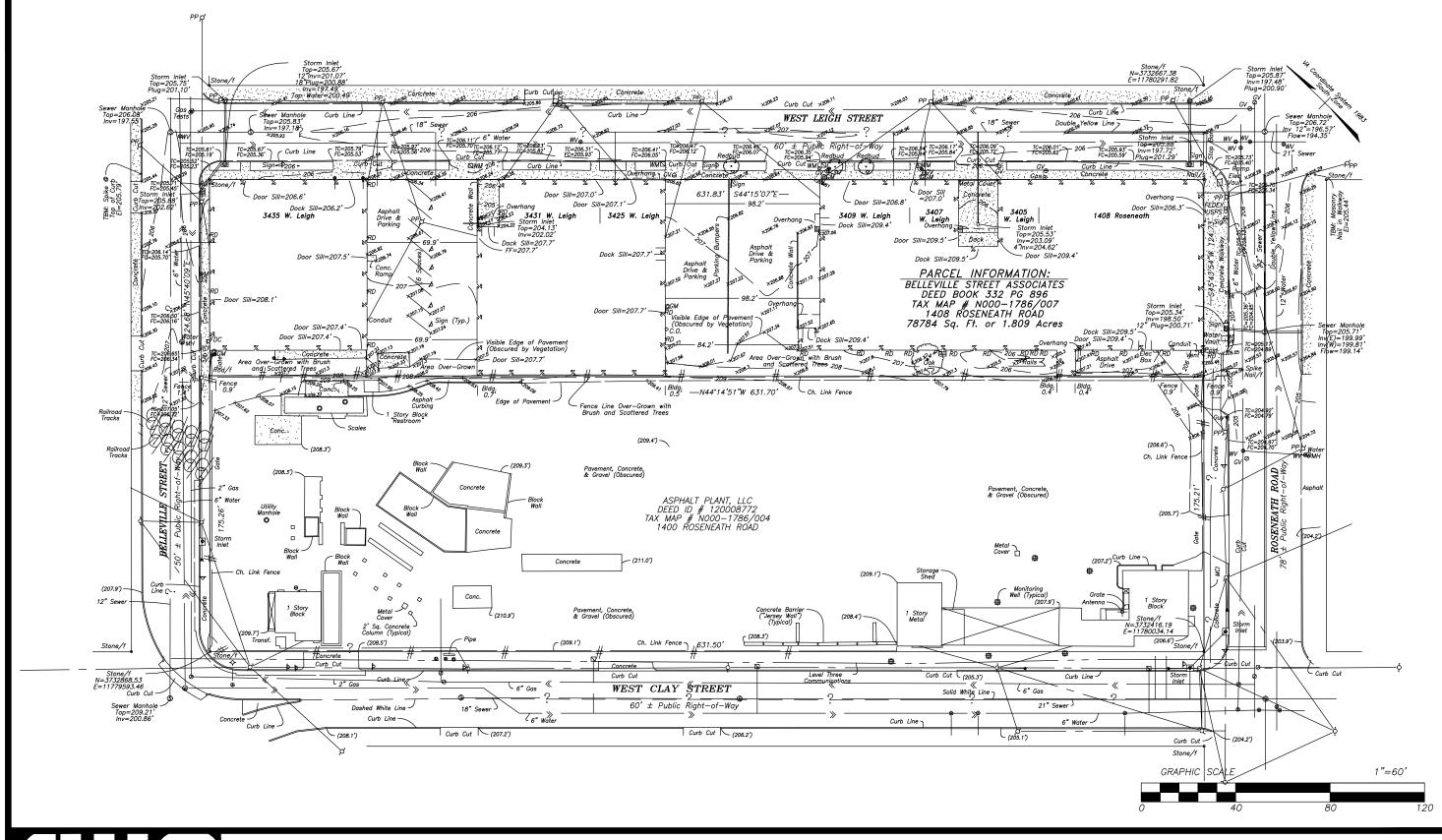
DEVELOPER HISTORIC HOUSING, LLC 1553 EAST MAIN STREET RICHMOND, VA 23219

© SWA ARCHITECTS-VA, INC. MATERIAL INCLUDED HEREON IS COVERED BY COPYRIGHT, USE OF THIS WORK IN WHOLE OR IN PART IS FORBID-DEN WITHOUT THE EXPRESSED WRITTEN CON-

SCOTT'S VIEW

1400 ROSENEATH ROAD RICHMOND, VIRGINIA

PROJECT NUMB: 009 PROJECT MGR: CCS DATE: 2016/06/27 **COVER SHEET**



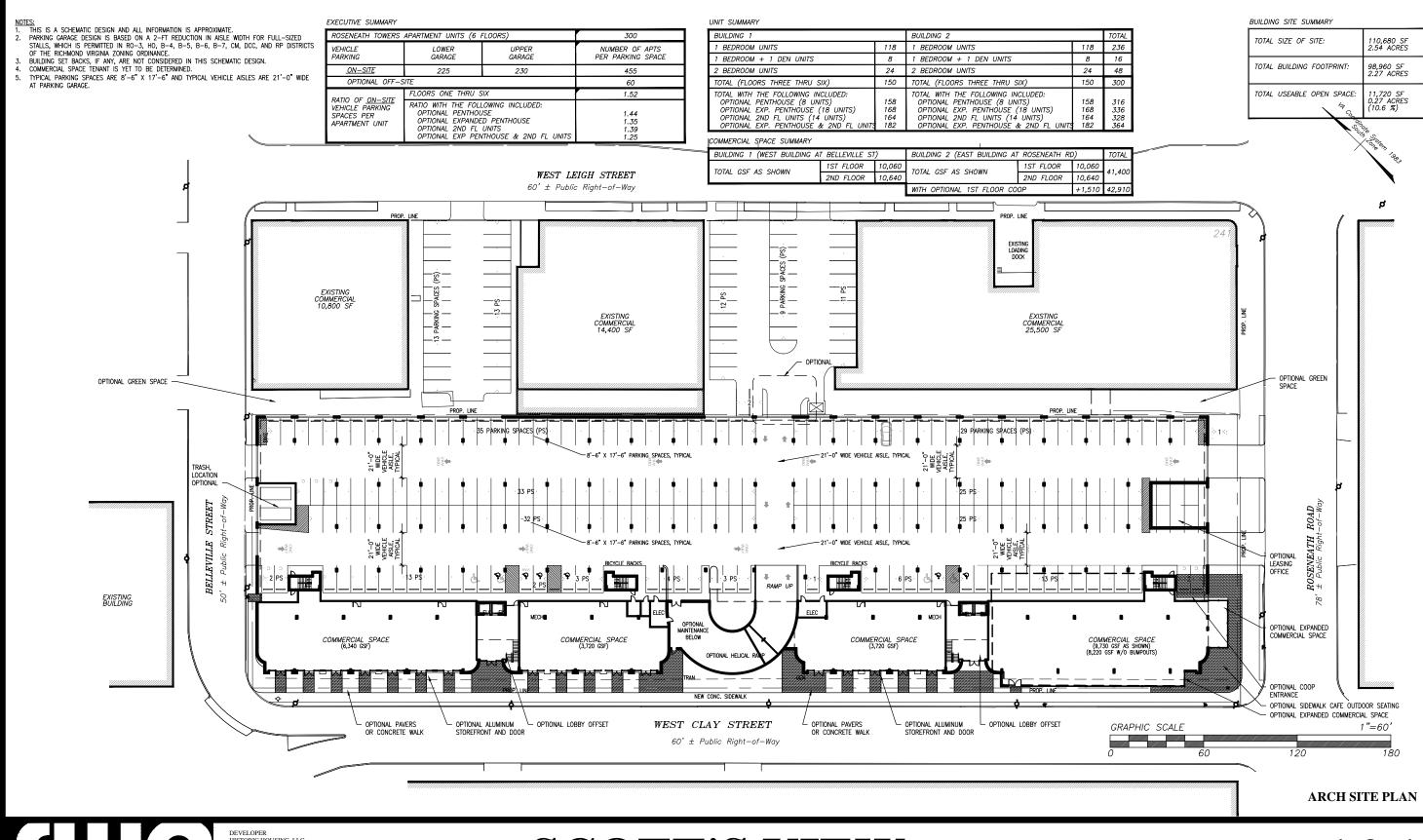


© SWA ARCHITECTS-VA, INC. MATERIAL INCLUDED HEREON IS COVERED BY COPYRIGHT, USE OF THIS WORK IN WHOLE OR IN PART IS FORBID-

SCOTT'S VIEW

1400 ROSENEATH ROAD RICHMOND, VIRGINIA

PROJECT NUMB: 009 PROJECT MGR: CCS DATE: 2016/06/27 **SITE SURVEY**



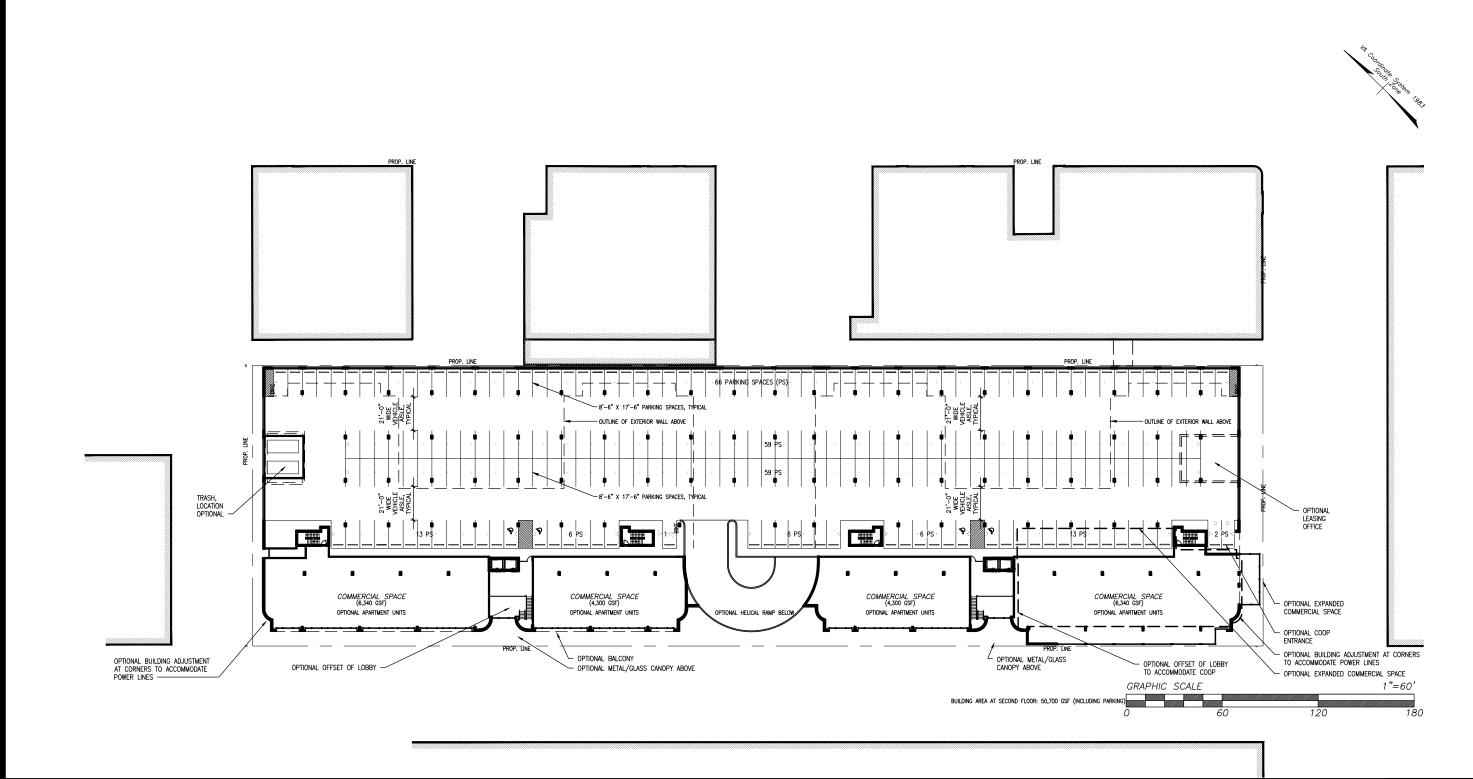


© SWA ARCHITECTS-VA, INC. MATERIAL INCLUDED HEREON IS COVERED BY COPYRIGHT. USE OF THIS WORK IN WHOLE OR IN PART IS FORBID-

SCOTT'S VIEW

1400 ROSENEATH ROAD RICHMOND, VIRGINIA

PROJECT NUMB: 009 PROJECT MGR: CCS DATE: 2016/06/27 FIRST FLOOR PLAN

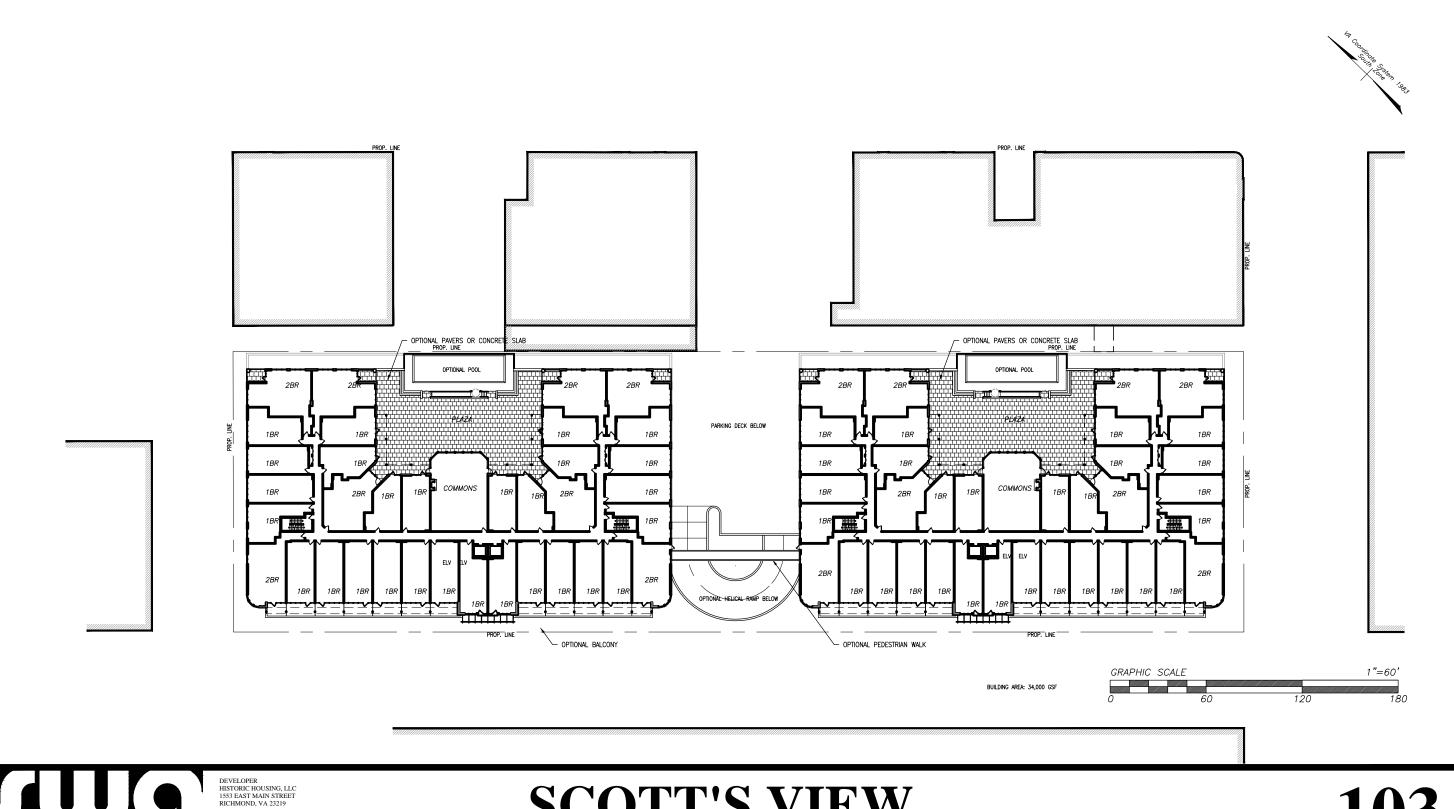




SCOTT'S VIEW

1400 ROSENEATH ROAD RICHMOND, VIRGINIA

PROJECT NUMB: 009 PROJECT MGR: CCS DATE: 2016/06/27 SECOND FLOOR PLAN

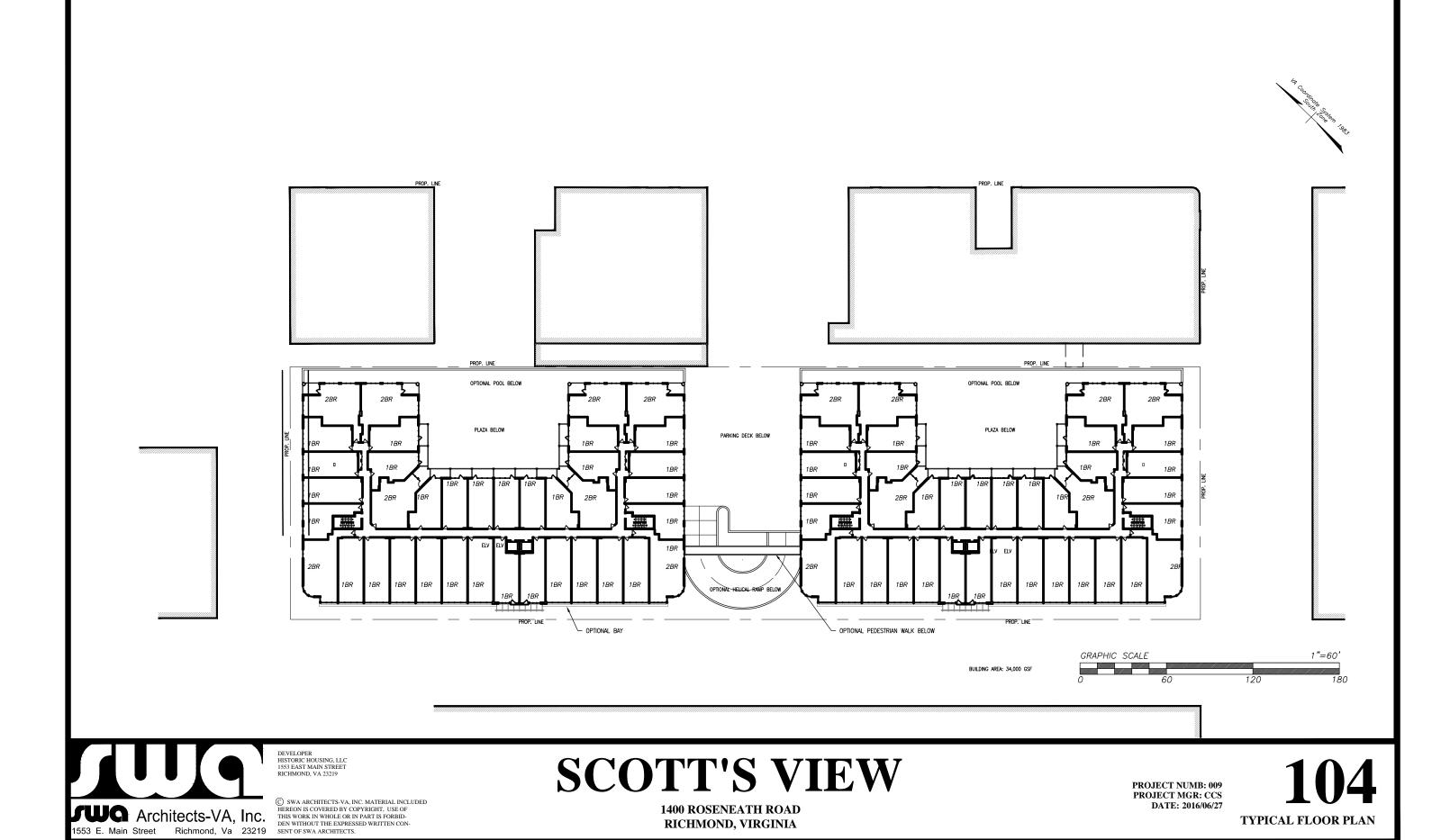




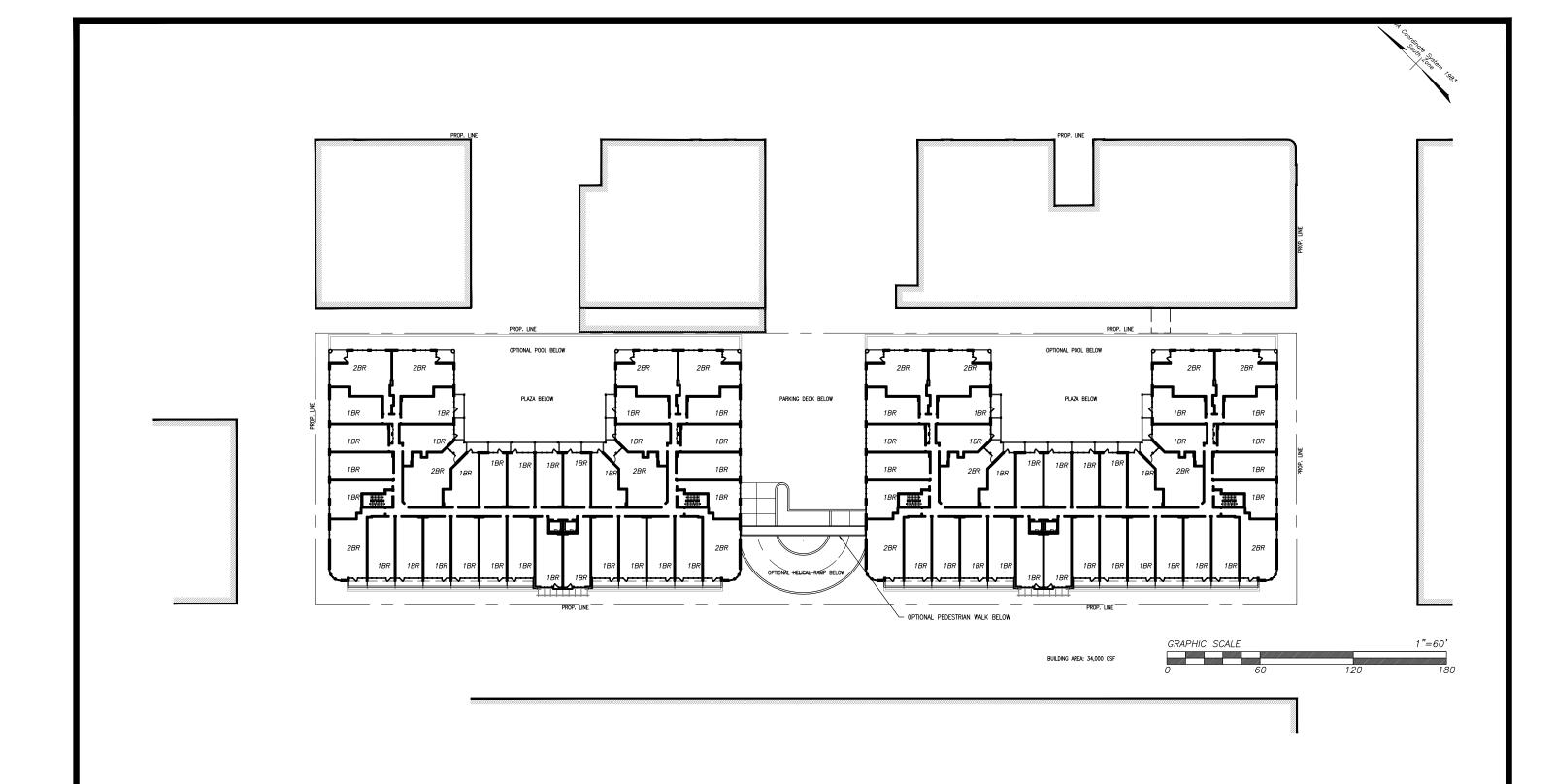
SCOTT'S VIEW

1400 ROSENEATH ROAD RICHMOND, VIRGINIA

PROJECT NUMB: 009 PROJECT MGR: CCS DATE: 2016/06/27 THIRD FLOOR PLAN



RICHMOND, VIRGINIA

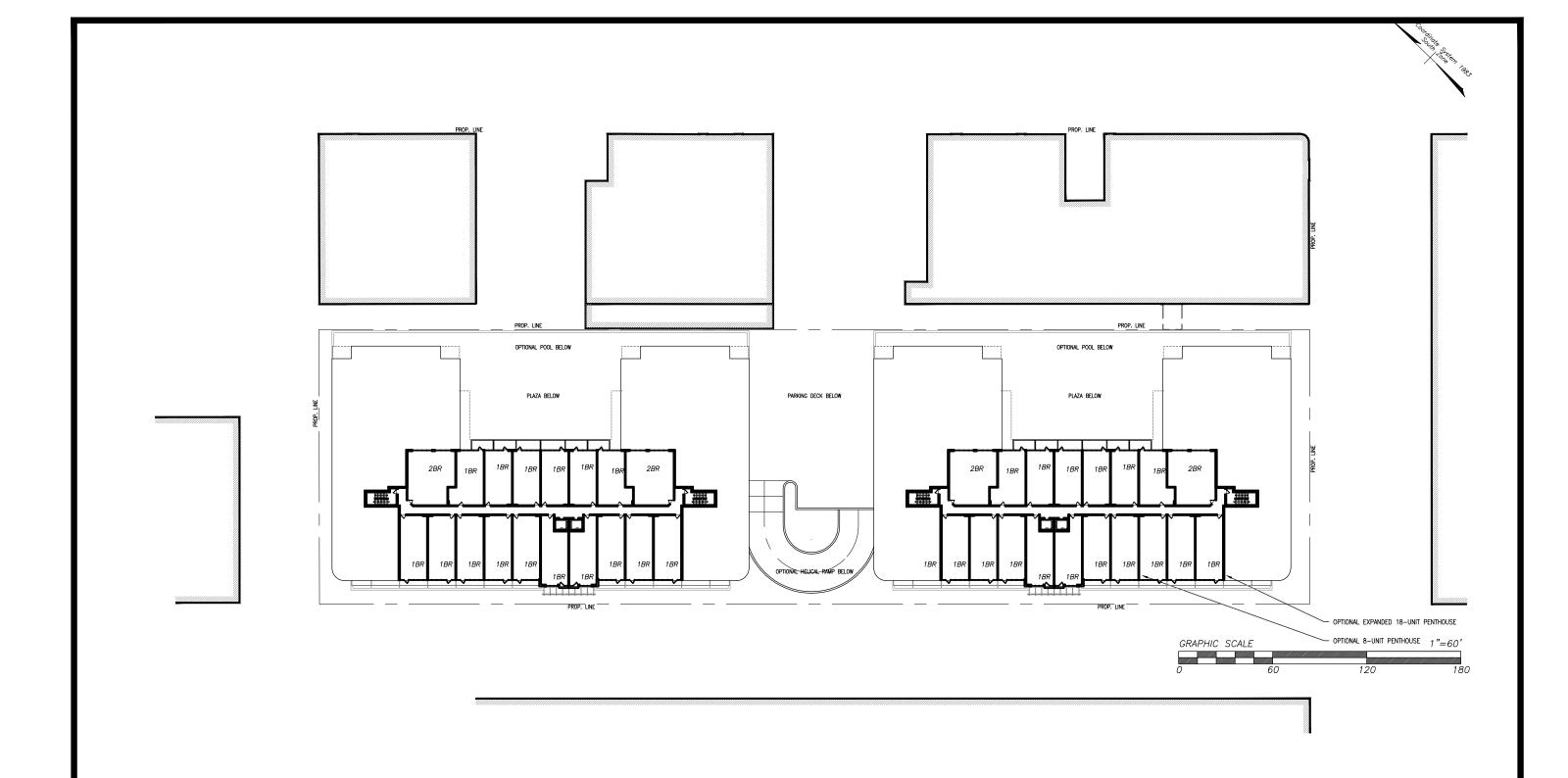




SCOTT'S VIEW

1400 ROSENEATH ROAD RICHMOND, VIRGINIA

PROJECT NUMB: 009 PROJECT MGR: CCS DATE: 2016/06/27 SIXTH FLOOR PLAN



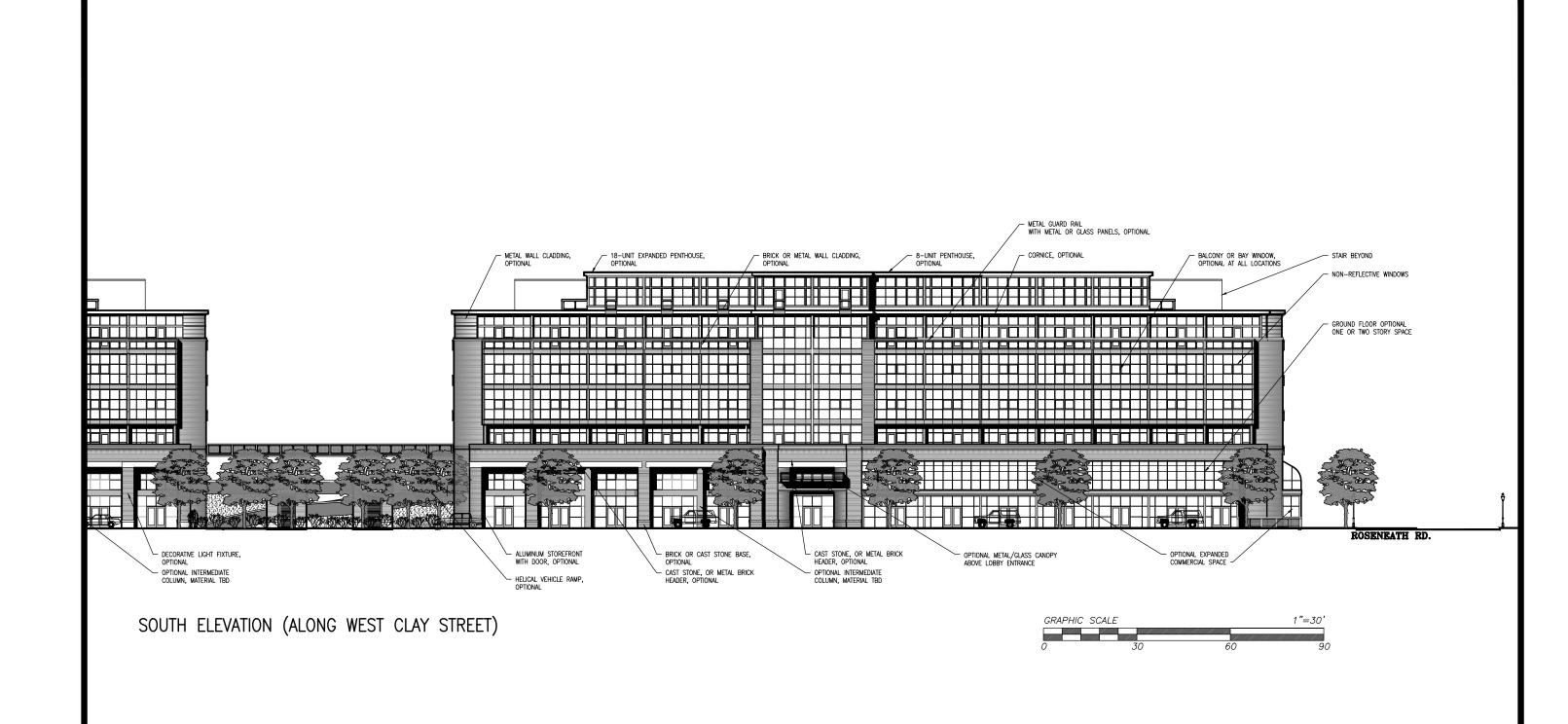


SCOTT'S VIEW

1400 ROSENEATH ROAD RICHMOND, VIRGINIA

PROJECT NUMB: 009 PROJECT MGR: CCS DATE: 2016/06/27

PENTHOUSE FLOOR PLAN





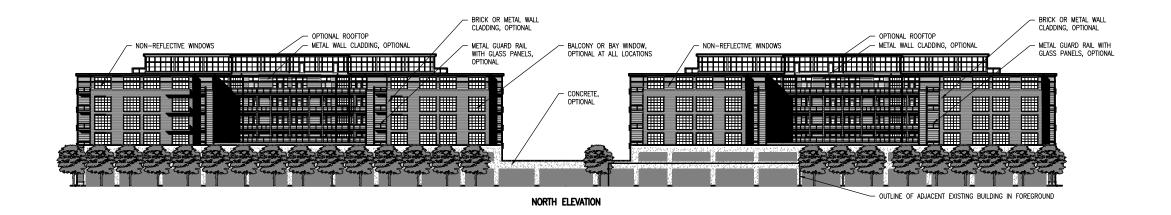
© SWA ARCHITECTS-VA, INC. MATERIAL INCLUDED HEREON IS COVERED BY COPYRIGHT, USE OF THIS WORK IN WHOLE OR IN PART IS FORBID-

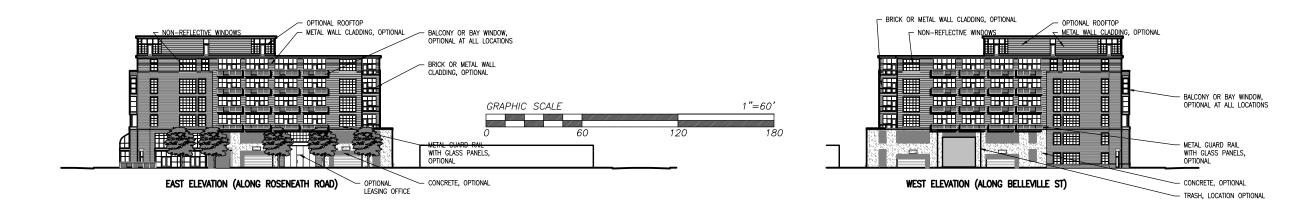
SCOTT'S VIEW

1400 ROSENEATH ROAD RICHMOND, VIRGINIA

PROJECT NUMB: 009 PROJECT MGR: CCS DATE: 2016/06/27

BUILDING ELEVATION







© SWA ARCHITECTS-VA, INC. MATERIAL INCLUDED HEREON IS COVERED BY COPYRIGHT, USE OF

SCOTT'S VIEW

1400 ROSENEATH ROAD RICHMOND, VIRGINIA

PROJECT NUMB: 009 PROJECT MGR: CCS DATE: 2016/06/27

BUILDING ELEVATIONS